#### Honorable City Planning Commission Cincinnati, Ohio

<u>SUBJECT</u>: A report and recommendation on the proposed *Mount Airy Plan: Our Future* as the Mount Airy neighborhood's guiding comprehensive plan document.

#### **BACKGROUND**:

Situated adjacent to the neighborhoods of College Hill, Northside, and Westwood, Mt. Airy is one of Cincinnati's northernmost neighborhoods. The neighborhood sits on the northern edge of the City's boundary, also bordering Colerain Township, Springfield Township, and Green Township. Known for its famous, castle-like water tower and Mt. Airy Forest, Mt. Airy is home to approximately 9,210 residents and sits at around 2,314 acres (3.16 square miles) in size. As Cincinnati's largest park at 1,459 acres, Mt. Airy Forest makes up most of that acreage, taking up nearly half of the entire neighborhood. The man-made forest is home to miles of hiking trails, several picnic areas, a world-class disc golf course, and a multi-use mountain biking trail. Mt. Airy Forest additionally contains Ohio's only wheelchair accessible public tree house, an enclosed dog park, and a beautiful arboretum.

For the first time since 1980, Mt. Airy community members and residents have partnered directly with the City of Cincinnati to establish an innovative and progressive comprehensive plan document to continue guiding Mt. Airy for the upcoming decades. *Mount Airy Plan: Our Future (MAP: Our Future)* represents an extensive collaborative effort between the community and the City of Cincinnati. The plan encapsulates all the aspirations for the residents, business owners, property owners, and visitors of Mt. Airy who all collaborated over the past three years.

The planning process of *MAP: Our Future* was led by the Steering Committee which was comprised of residents and stakeholders from the neighborhood and was supported by members of the Department of City Planning and Engagement staff, Mt. Airy Town Council (MATC), Mt. Airy Community Urban Revitalization Enterprise (CURE), and Community Learning Center Institute. These groups and the entire community created a new vision for the future of Mt. Airy that centers on creating a revitalized environment, particularly within the neighborhood business district (NBD), connecting residents to economic and social centers, highlighting famous landmarks, and welcoming new neighbors who will contribute to the bright future of the neighborhood.

#### PROCESS & COMMUNITY ENGAGEMENT:

The neighborhood planning process began in the summer of 2020 (during the height of the global pandemic) with the entire planning process being championed by the Steering Committee. To maintain the health and safety of residents and the community, the *MAP: Our Future* Steering Committee held small group gatherings virtually, some of them structured as happy hour events, rather than meeting in large groups. Residents volunteered to host meetings and to distribute invitations to their neighbors. Ten of these meetings occurred with most meetings being focused on different locations throughout Mt. Airy. Besides being insightful opportunities to gather with neighbors safely during the height of the pandemic, the gatherings collected important information in the initial kick-off and brainstorming stage. Community members were asked to provide insight on assets, opportunities, and challenges in the neighborhood. These results were then combined into one map to summarize the initial feedback received.

In addition to the virtual gatherings, there were two online opportunities for input, including a survey and interactive map. This survey was distributed to the Mt. Airy CURE contact list, shared during MATC meetings, and with parents of the Mt. Airy School. This feedback helped craft the goals and strategies of this plan and the results may be found in the Appendix, starting on page 78.

A final in-person open house event was held at Little Brothers-Friends of the Elderly, a social service organization, in the neighborhood's business district. This open house allowed community members to attend at their convenience. During the event, community members reviewed the draft goals and future development opportunity sites, provided feedback, and enjoyed refreshments and charcuterie boards and spreads with their neighbors. Approximately 25 members of the public attended the event, including City staff members and Councilmember Scotty Johnson. From start to finish, approximately 250 community members have engaged with the *MAP: Our Future* process.

#### **PLAN OVERVIEW:**

The plan beings with a summary of the neighborhood planning process, before backtracking and exploring Mt. Airy's past and previous planning efforts. Moving forward on the timeline to the present day, Mt. Airy's existing conditions and current land use and zoning are examined. Looking to the future, the plan navigates through Mt. Airy's focus areas and future development opportunities identified by the community.

#### Plan Cover Page and Logo

The *Mount Airy Plan: Our Future* logo and cover was designed by previous project manager and former Senior City Planner, James Weaver. The plan's logo and layout are inspired by the Mt. Airy neighborhood flag and the features found throughout the neighborhood. The neighborhood's water tower represents the M. The A is a tree representing Cincinnati's largest park, Mt. Airy Forest. Within the A sits a north arrow, as Mt. Airy is one of the Cincinnati's most northern neighborhoods. Lastly, a flag with 961.5 feet composes the P. The water tower is located 961.5 feet above sea level, one of the highest points in Cincinnati.

#### History and Past Plans

The history section of the plan provides an overview of the history of the Mt. Airy neighborhood including the past plans which included one comprehensive plan from 1980, *Mt. Airy Community Plan*, and two area specific plans, the *Kirby Valley Hillside Study* (1980) and the *Colerain Corridor Study* (1983).

Not mentioned in this specific section but attached as Appendix A in the Appendixes at the end of the plan is the *Mt. Airy Colerain Avenue Corridor Study* (2021) curated by KZF Design. Staff from the Department of City Planning and Engagement (DCPE) as well as the *MAP: Our Future* Steering Committee felt it was necessary to attach this document to the Appendix for reference and easy accessibility.

The same goals in the "Transportation" and "Public Safety" theme areas are reiterated in the *Mt. Airy Colerain Avenue Corridor Study* and it is vital to reference this document, including the Implementation Tables at the end of *MAP: Our Future*, during the implementation phases. This study identifies possible design standards, road improvements, recommendations, and goals for Colerain Avenue. It also provides a proposed site plan and renderings the potential redevelopment of the properties located at the corner of W. North Bend Road and Colerain Avenue and the business district in general.

#### **Existing Conditions**

The existing conditions section of the plan is meant to provide a snapshot of the neighborhood's demographic characteristics, zoning, land use, assets, transportation corridors and more. A current land use and zoning map follow this section. The plan incorporates updated 2020 U.S. Census numbers and data which are referenced in this section highlighting population, median household income, race, renters versus owners, vacant units and housing statistics.

#### Vision

The vision statement for MAP: Our Future states:

"Mount Airy is a gateway neighborhood, with access points to three townships and other Cincinnati neighborhoods, that strives to create an inviting, appealing, safe, and revitalized environment, highlighting famous landmarks and welcoming new neighborhoods who will work collaboratively with one another to map the future of Mount Airy" (page 22).

#### Theme Areas and Goals, Strategies, and Action Steps

There are six theme areas with a total of 19 goals, 48 strategies, and 36 action steps.

#### Transportation:

The focus of planning for Mt. Airy's transportation future is safe and comfortable connections between hubs of activity are the focus of Mt. Airy's transportation future. Whether a person is traveling by car, foot, bike, or bus, the overarching goal is to foster a transportation environment that allows people to easily get where they want to go while strengthening Mt. Airy's business district.

This theme area highlights two main goals to "Implement traffic calming on major thoroughfares to reduce accidents and speeding" and to "Enhance multi-modal transportation options and increase pedestrian safety" (page 24). Main strategies throughout this section highlight the need to increase on-street parking, improve pedestrian elements such as lighting, sidewalks, and crosswalks and to look into the feasibility of creating a biking or walking trail from Mt. Airy Forest to the business district.

#### Public Safety:

Getting more eyes on the street is a core component of Mt. Airy's public safety goals. The more residents and businesses are invested in creating a community that watches out for each other, the safer the neighborhood will start to become.

Many of the same goals or ideas are reiterated throughout this plan. This theme area identifies for main goals to "Reduce speeding on Colerain Avenue and North Bend Road", to "Work with Police District 5 to improve community and police relations", to "Implement a neighborhood wide watch program" and to "Increase safety on Hawaiian Terrace and Bahama Terrace" (page 26). Strategies highlighted in this section include installing pedestrian safety elements, partnering with the Cincinnati Police District on multiple strategies, and encouraging landlords neighborhood-wide to accept a mix of market-rate and affordable units with the aim to deconcentrate poverty.

#### Business District:

The vision for Mt. Airy's business district hinges on revitalization of both through the physical built environment and the social atmosphere, transforming the district into the welcoming gateway it was meant to be.

This theme area identifies two main goals for the neighborhood, to "Development the Business District into an attractive environment for both Mt. Airy residents and visitors" and to "Improve the environment of the Business District" (page 28). There are several strategies within this theme area

to make the neighborhood business district more attractive to potential developers and to improve the aesthetics by developing attractive gateway entrances.

#### Community & Marketing:

Communicating important neighborhood meetings, issues, and opportunities to Mt. Airy residents and encouraging participation in community matters is paramount to the future development of the neighborhood. In addition to internal marketing and communication, Mt. Airy is also looking to its neighbors and the City of Cincinnati to collaborate and share what Mt. Airy has to offer.

This theme area identifies five main goals: To "Develop programs and incentives for more people to attend Mt. Airy Town Council meetings", to "Strengthen the Quality-of-Life Committee under Mt. Airy Town Council", to "Develop a community meeting space for Mt. Airy residents to gather", to "Create a neighborhood roundtable with other neighborhoods to discuss similar problems and solutions" and to "Market Mt. Airy's assets to existing and future residents, business owners, and visitors" (page 31).

#### Housing:

Mt. Airy should support existing and future residents of all income levels and lifestyles by providing a variety of quality, well-cared for housing options with incentives and assistance for property owners to maintain housing units.

This theme area identifies three main goals: To "Maintain and enhance the single-family housing stock", to "Identify blighted and problem properties and work with property owners to improve them" and to "Support existing residents who want to stay in Mt. Airy" (page 33). Strategies and action steps mentioned in this section include starting a 'Home of the Month' program, improving the quality of rental units, and encouraging a mix of market-rate and subsidized rental units in large apartment complexes.

#### Parks & Recreation:

Capitalizing on Mt. Airy's current recreational resources, from the vast and beautiful Mt. Airy Forest to the Colerain and Shepherd Recreation Area, the future of Mt. Airy Parks and Recreation relies on improving existing facilities and providing greater access for all residents and visitors.

In this last section, there were three goals created: To "Hold more events in Mt. Airy Forest to bring people into the neighborhood", to "Work with the Park Board to implement the recommendations of the Mt. Airy Forest Plan" and lastly to "Increase awareness and the utilization of existing recreation assets to serve the neighborhood population" (page 35). Strategies within this theme area consist of adding more security and safety measures to Mt. Airy Forest and to partner with other Cincinnati nature groups to bring even more events to the park.

#### Future Development Opportunities (FDOs)

Based on the many goals and strategies identified and outlined in the previous sections, there were six future development opportunities identified which also can be found on page 37 of the *MAP*: Our Future plan document. These areas were identified solely as *potential* development opportunities.

These six areas are: Acadia (the excess land surrounding the Pinecroft at Crosley Estate and the Glenwood Gardens Behavioral Center), the Business District, Hawaiian and Bahama Terraces, the St. Therese Little

Flower Parish property, Mt. Airy Forest, and the Shepherd Recreation Area. The strategic goal of these FDOs is to provide guidance and give Mt. Airy a say in the community engagement process for when (and if) a redevelopment opportunity occurs on any of these subject properties.

#### Implementation Charts and Additional Appendices

Appendix A includes implementation charts for each of the six theme areas. The charts provide the following information on each action step within the plan's strategies and goals:

- *Time Frame:* The time frames are approximations of how long it would take an action step to be completed, ranging anywhere from 3 months up to 10 years, including multiple ongoing items.
- Priority Level: The priority level was determined by the Steering Committee and City staff.
- Potential Partners: This identifies additional organizations that could assist in the completion of the action steps such as other City Departments, businesses, Cincinnati Public Schools, Invest in Neighborhoods, Tri-State Trails, and Ohio Kentucky Indiana Regional Council of Governments (OKI).

#### **CONSISTENCY WITH PLAN CINCINNATI (2012):**

*MAP: Our Future* is based upon and consistent with the comprehensive plan for the City of Cincinnati, *Plan Cincinnati*, that was adopted by City Council in 2012. As the goals of *MAP: Our Future* are implemented, they will be assessed with *Plan Cincinnati* to ensure consistency with the City's comprehensive goals. Specifically, *MAP: Our Future* is consistent with all five Initiative Areas of *Plan Cincinnati* - Compete, Connect, Live, Sustain, and Collaborate. These Initiative Areas align with the Guiding Policy Principles by increasing our population, building on our assets, becoming recognized, being aggressive and strategic in future growth and development, and to develop a culture of health embodied by thriving residents.

#### **Compete Initiative Area**

Goal to "Foster a climate conducive to growth, investment, stability, and opportunity" (page 102) and Goal to "Become nationally and internationally recognized as a vibrant and unique city" (page 121). As it states in *Plan Cincinnati*, "Cincinnati is a special place...our distinctive housing, unique and walkable neighborhoods...Cincinnati can begin to grow into a large city while maintaining the benefits of a smaller community" (page 122).

#### **Connect Initiative Area**

Goal to "Develop an efficient multi-modal transportation system that supports neighborhood livability" (page 129) and the Strategy to "Support regional and intercity transportation initiatives" (page 144).

#### Live Initiative Area

Goals to "Build a robust public life" (page 149), "Create a more livable community" (page 156), and "Provide a full spectrum of housing options, and improve housing quality and affordability" (page 164) and the Strategies to "Develop and maintain inviting and engaging public spaces to encourage social interaction between different types of people" (page 150), "Become more walkable" (page 157), and to "Support and stabilize our neighborhoods" (page 160).

#### Sustain Initiative Area

Goal to "Become a healthier Cincinnati" (page 181), specifically through the Strategies to "Preserve our natural and built environment" (page 193), "Protect our natural resources" (page 194) and to "Preserve our

built history" (page 197).

#### **Collaborate Initiative Area**

Goal to "Work in synergy with the Cincinnati community" (page 209) and the Strategy to "Unite our communities" (page 210).

#### **CONCLUSION:**

The planning process for *MAP*: *Our Future* has been lengthy, and the community and City staff had to be flexible due to the global pandemic, however this did not stop the Mt. Airy neighborhood from completing this beneficial plan which will be utilized for decades to come. This plan represents the strategic vision to implement all the goals and strategies identified by the community and outlines a 5-to-10-to-20-year structure to improve the neighborhood business district, safety and existing assets while striving to promote collaboration efforts and incentivizing new development and redevelopment opportunities. This plan will put Mt. Airy back on the map as this neighborhood is unique just like the other neighborhoods in Cincinnati. Lastly, this plan would not have been possible without the leadership of former Department of City Planning and Engagement staff: Senior City Planners James Weaver and Samantha McLean, including graphic assistance from Seasongood Intern Emily Burns, who were all instrumental in part of helping map the future of Mt. Airy.

#### **<u>RECOMMENDATION</u>**:

The staff of the Department of City Planning and Engagement recommends that the City Planning Commission take the following action:

**APPROVE** the proposed *Mount Airy Plan: Our Future* as the Mount Airy neighborhood's guiding comprehensive plan document.

Respectfully submitted:

Jesse Urbancsik, Senior City Planner Department of City Planning and Engagement

Approved:

therine Kengh-Jus

Katherine Keough-Jurs, FAICP, Director Department of City Planning and Engagement

# Mount Airy Plan OUR FUTURE

The Mt. Airy Neighborhood Plan



#### **APPROVED BY**

Mt. Airy Town Council 01/19/23 City Planning Commission on xx/xx/23 City Council on xx/xx/23



Logo Source: James Weaver



Flag Source: Cincy Flags

The **MAP Our Future** plan's logo and plan layout is inspired by the Mt. Airy neighborhood flag and features in the neighborhood. The neighborhood's water tower represents the **M**. The **A** is a tree representing Cincinnati's largest park, Mt. Airy Forest. Within the **A** sits a north arrow, as Mt. Airy is one of the Cincinnati's most northern neighborhoods. Lastly, a flag with 961.5' composes the **P**. The water tower is located 961.5' above sea level, one of the highest points in Cincinnati.

### The City of Cincinnati *Department of City Planning & Engagement* prepared this plan document.

The planning process was led by the MAP Our Future Steering Committee comprised of residents and stakeholders from Mt. Airy Town Council, Mt. Airy CURE, and Community Learning Centers Institute.

# ACKNOWLEDGMENTS

Thank you to everyone who contributed to this plan by sharing your stories, ideas, expertise, and time.

#### **City of Cincinnati Mayor**

Aftab Pureval

#### **City Council**

Jan-Michele Kearney, Vice Mayor Victoria Parks, President Pro Tem Jeff Cramerding, Councilmember Reggie Harris, Councilmember Mark Jeffreys, Councilmember Scotty Johnson, Councilmember Liz Keating, Councilmember Meeka Owens, Councilmember Seth Walsh, Councilmember

#### **City Manager's Office**

Sheryl Long, City Manager William Weber, Assistant City Manager Virgina Tallent, Interim Assistant City Manager

#### **City Planning Commission**

Byron Stallworth, *Chair* Sheryl Long, *City Manager* Jan-Michele Kearney, *Vice Mayor* John Eby Jacob Samad Anne Sesler

### Department of City Planning & Engagement

Katherine Keough-Jurs, Director Alex Peppers, Deputy Director Jesse Urbancsik, Senior City Planner and Project Manager James Weaver, Former Senior City Planner and Project Manager Samantha McLean, Former Senior City Planner and Project Manager Emily Burns, Former Seasongood Intern and Assistant Project Manager

#### **Steering Committee**

Adelyn Hall, Community Learning Center Institute Mark Menkhaus, Mt. Airy Civic Club and Mt. Airy Town Council Belle Walsh, Kiplington Homeowners Association and Mt. Airy Town Council Casandre Walsh, Mt. Airy CURE Daniel Traicoff, formerly with Mt. Airy CURE Emma Norbut, formerly with Mt. Airy CURE

#### **City Department Staff**

Bryan Williams, Department of Transportation and Engineering Steve Shuckman, Formerly with Cincinnati Parks Dan Jones, Cincinnati Recreation Center Steve Pacella, Cincinnati Recreation Center

#### **Working Group Participants**

Over **300 community members** were engaged in events, working groups, or participated by providing feedback or filling out surveys throughout the planning process.

# LETTER FROM **MT. AIRY TOWN COUNCIL**



November 7, 2022

When Mt. Airy Community Urban Redevelopment Enterprise (CURE) approached Mt. Airy Town Council (MATC) for support to help in the execution of a Neighborhood Plan, we were excited to participate both financially and through volunteer time from members of the Board of MATC.

This is the first time in nearly five decades that community members and residents have been able to partner with CURE, MATC and the City to create an innovative, comprehensive plan to guide Mt. Airy in the foreseeable future.

The process has been lengthy – encompassing over 2 years. Due to the pandemic, alterations needed to be made to traditional 'in person' meetings. Instead, numerous virtual meetings were held to collect the concerns and ideas of more than 250 Mt. Airy residents and business owners. More than 100 survey responses were collected through Mt. Airy Elementary School, sponsored events, and MATC's website. In the end, we believe that this Neighborhood Plan speaks for our residents and business owners.

MATC is proud of the collaboration between the neighborhood organizations. We are confident the outcome of all the input and research will help bring Mt. Airy back to the gateway community that it once was!

Mt. Airy Town Council,

Lesley Jones, Interim President Belle Walsh, Secretary Mark Menkhaus Terry Crooker



# TABLE OF **CONTENTS**

Executive Summary Introduction to Mt. Airy & The Plan Planning Process	6 7
	The Past
History	12
Past Plans	13
Existing Conditions	16
Vision, Goals & Strategies	22
Business District	24
Community & Marketing	26
Housing	28
Parks & Recreation	30
Public Safety	32
Transportation	34
Future Development Opportunities	36
Acadia	38
Business District	39
Hawaiian and Bahama	40
Little Flower	41
Mt. Airy Forest	42
Shepherd	43
Appendices	44
Implementation Tables	46
Mt. Airy Colerain Corridor Study	56
Mt. Airy Survey Results and Feedback Documents	78

# EXECUTIVE **SUMMARY**

*Mount Airy Plan: Our Future* is the first comprehensive plan for the neighborhood since 1980 and represents an extensive collaboration effort between the community and the City. Mt. Airy is one of Cincinnati's northernmost neighborhoods and is positioned as a gateway between the City and surrounding townships.

**MAP:** Our Future encapsulates the aspirations of all the residents, business owners, and property owners who collaborated on a vision for the future of Mt. Airy. That vision centers on creating a revitalized environment, particularly within the Neighborhood Business District, connecting residents to economic and social centers, highlighting famous landmarks, and welcoming new neighbors who can contribute to the bright future of the neighborhood.

With the creation of the MAP Our Future Steering Committee, the community of Mt. Airy kicked off the two-year planning process exploring goals, strategies, and action steps in each of the Plan's **six theme areas**:



#### Transportation

Safe and comfortable connections between hubs of activity are the focus of Mt. Airy's transportation future. Whether a person is traveling by car, foot, bike, or bus, the overarching goal is to foster a transportation environment that allows people to easily get where they want to go while strengthening Mt. Airy's business district.



#### **Public Safety**

Getting more eyes on the street is a core component of Mt. Airy's public safety goals. The residents and businesses that are invested in creating a community that watches out for each other, the safer the neighborhood will be.



#### **Business District**

The vision for Mt. Airy's business district hinges on revitalization of both the physical built environment and the social atmosphere, transforming the district into the welcoming gateway it was meant to be.



#### **Community and Marketing**

Communicating important neighborhood meetings, issues, and opportunities to Mt. Airy residents and encouraging participation in community matters is paramount to the future development of the neighborhood. In addition to internal marketing and communication, Mt. Airy is also looking to its neighbors and the City to collaborate and share what Mt. Airy has to offer.



#### Housing

Mt. Airy should support existing and future residents of all income levels and lifestyles by providing a variety of quality, well-cared for housing options with incentives and assistance for property owners to maintain housing units.



#### **Parks and Recreation**

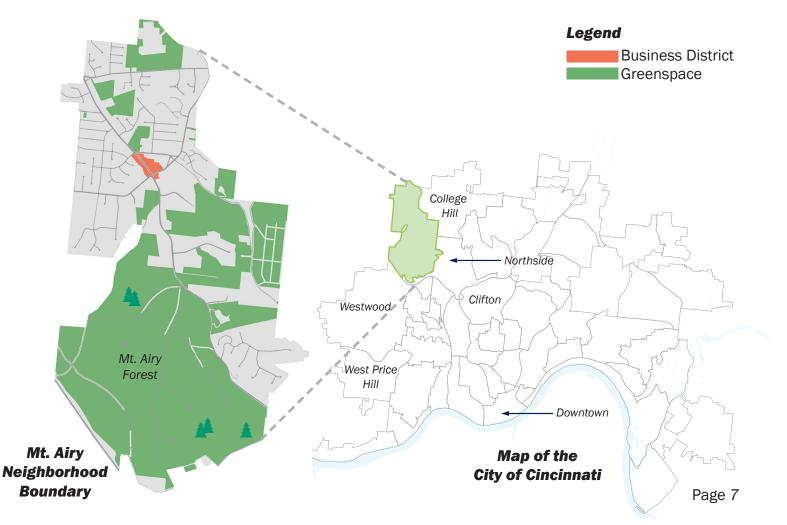
Capitalizing on Mt. Airy's current recreational resources, from the vast and beautiful Mt. Airy Forest to the Colerain and Shepherd Recreation Area, the future of Mt. Airy Parks and Recreation relies on improving existing facilities and providing greater access for all residents and visitors.

## **INTRODUCTION** TO MT. AIRY AND THE PLAN

Situated against the neighborhoods of College Hill, Northside, Westwood, and more, Mt. Airy is one of Cincinnati's northernmost neighborhoods. The neighborhood sits on the northern edge of the City's boundary, also bordering Colerain Township, Springfield Township, and Green Township. Known for its famous, castle-like water tower and Mt. Airy Forest, Mt. Airy is home to 9,210 residents and sits at around 2,314 acres (3.16 square miles).

As Cincinnati's largest park at 1,459 acres, Mt. Airy Forest makes up most of that acreage, taking up nearly half of the entire neighborhood. The man-made forest is home to miles of hiking trails, several picnic areas, a world-class disc golf course, and a multi-use mountain biking trail. The Forest additionally contains Ohio's only wheelchair accessible public tree house, an enclosed dog park, and a beautiful arboretum.

For the first time since 1980, Mount Airy community members and residents have partnered directly with the City to establish an innovative and progressive comprehensive plan document to continue guiding Mt. Airy for the upcoming decades. The **M**ount **A**iry **P**lan: Our Future, is the plan the neighborhood has been building for the past four decades. Neighborhood plans are vital for helping communities pinpoint development efforts as well as providing a stronger case for funding from both the City and other grants. *MAP: Our Future* builds upon previous community planning efforts and incorporates a robust community engagement process, instrumental in creating the unified vision of development.



Mt. Airy residents, in collaboration with Mt. Airy CURE (a 501(c)3 non-profit), business associations, and the Department of City Planning and Engagement, passionately and dedicatedly led the efforts to create the final draft of this document after two years of work, all during the Covid-19 global pandemic. Planning during the Covid-19 Pandemic made everyone think outside the box. Over a dozen of virtual meetings, virtual happy hours, surveys, and engagement sessions occured to prioritize the health and safety of the community.

The Mount Airy CDC, known as CURE or Community Urban Redevelopment Enterprise, has been active in the past decade to promote the business district, apply for grants and funding, attempted to engage the business owners and identify opportunities to increase the business services and facilitate occupancy in vacant storefronts or free-standing structures.

Mt. Airy CURE has been dedicated to improving the neighborhood, specifically focusing on improving the Business District along Colerain Avenue and, along with revitalizing the key assets of the neighborhood, showcasing opportunities for growth, and organizing placemaking events. A partnership between Mt. Airy Council, Mt. Airy Civic Association, and Mt. Airy CURE led these efforts to beneficial results and create the main topics of the plan: Transportation, Public Safety, Community and Marketing, Housing, Parks and Recreation, with a focus on revitalizing the Colerain Avenue Business District.

Lastly, this plan will **map** the future of Mount Airy.

This plan charts a course beginning with the planning process, before backtracking and exploring Mt. Airy's **past** and previous planning efforts. Moving forward on the timeline to the **present** day, Mt. Airy's existing conditions and current land use and zoning are examined. Looking to the **future**, the plan navigates through Mt. Airy's focus areas and future development opportunities identified by the community.



# CONSISTENCY WITH **PLAN CINCINNATI** (2012)

**MAP: Our Future** is based upon and consistent with the Comprehensive Plan for the City of Cincinnati, *Plan Cincinnati*, that was adopted by City Council in 2012. As the goals of *MAP: Our Future* are implemented, they will be assessed with *Plan Cincinnati* to ensure consistency with the City's comprehensive goals.

Specifically, *MAP: Our Future* is consistent with all five Initiative Areas of *Plan Cincinnati* - Compete, Connect, Live, Sustain, and Collaborate. These Initiative Areas align with the Guiding Policy Principles by increasing our population, building on our assets, becoming recognized, being aggressive and strategic in future growth and development, and to develop a culture of health embodied by thriving residents.

#### **Compete** | Be the pivotal economic force of the region.

Goal to "**Foster a climate conducive to growth, investment, stability, and opportunity**" (page 102) and the Strategy to "Pursue new growth and business recruitment efforts in target industries" (page 108). This plan is additionally consistent with the Goal to "Become nationally and internationally recognized as a vibrant and unique city" (page 121) through the Strategy to "Promote Cincinnati's lifestyle" (page 122).

As it states in Plan Cincinnati, "Cincinnati is a special place...our distinctive housing, unique and walkable neighborhoods...**Cincinnati can begin to grow into a large city while maintaining the benefits of a smaller community**" (page 122).

#### **Connect** | Bring people and places together.

Goal to "**Develop an efficient multi-modal transportation system that supports neighborhood vitality**" (page 129) and the Strategy to "Support regional and intercity transportation initiatives" (page 144).

#### **Live** | Strengthen our magnetic City with energized people.

Goals to "**Build a robust public life**" (page 149) and "Create a more liveable community" (page 156) and the Strategies to "Develop and maintain inviting and engaging public spaces to encourage social interaction between different types of people" (page 150), to "**Become more walkable**" (page 157), to "Support and stabilize our neighborhoods" (page 160).

#### **Sustain** | Steward resources and ensure long-term vitality.

Goals to "**Become a healthier Cincinnati**" (page 181) and to "Preserve our natural and built environment" (page 193) with the Strategies to "Protect our natural resources" (page 194) and "Preserve our built history" (page 197).

#### **Collaborate | Partner to reach our common goals.**

Goal to "Work in Synergy with the Cincinnati Community" through the Strategy to "**Unite our communities**" (page 210).

### PLANNING PROCESS



This section outlines the planning process undertaken by Mt. Airy to create this neighborhood plan. The planning process began in **mid-2020** and ended in **September 2022**.

#### **Steering Committee**

The planning process was championed by the Steering Committee, a group of five neighborhood residents and stakeholders, including representatives from Mt. Airy CURE, who met monthly with the Department of City Planning and Engagement to guide the planning structure and process. The Steering Committee was instrumental in preparing for plan events and engaging their neighbors.

#### **Community Engagement**

#### Plan Kick-Off (Mid 2020 to Early 2021)

The plan kicked-off in mid-2020. To maintain the health and safety of residents, the MAP Steering Committee held small group gatherings, some of them structured as happy hour gatherings, rather than large group meetings. Residents volunteered to host the meetings and distribute invitations to their neighbors. City staff and the MAP Steering Committee created the invitations and virtual meeting links, coordinated the meeting logistics, and facilitated the meetings. The following meetings were held:

- July 28, 2020: Kiplington Neighborhood
- August 17 and 19, 2020: Business District
- October 20, 2020: Kiplingwood and Willowcove Drives
- October 26, 2020: NW Mt. Airy
- October 29, 2020: Mt. Airy School
- November 9, 2020: Raeburn Neighborhood
- November 10, 2020: Mt. Airy School
- November 17, 2020: SW Mt. Airy
- January 11, 2021: NE Mt. Airy
- May 2, 2021: In-Person Meeting at Mt. Airy School

Besides being great opportunities to gather with neighbors safely during the height of the COVID-19 pandemic, the gatherings collected important information in the initial kick-off and brainstorming stage. Community members were asked to provide insight on assets, opportunities, and challenges in the neighborhood. The maps with community feedback from these meets are included in the Appendix at the end of this document.

In addition to the virtual gatherings, there were two online opportunities for input, including a survey and interactive map. All the feedback from the gatherings, survey, and interactive map was compiled into feedback summaries that are included in Appendix B. These feedback summaries informed the first draft of the goals, strategies, and action steps, as well as the future development opportunity sites.

#### **Draft Goals and Future Development Opportunities Review**

Draft goals, strategies, and action steps were created in the later half of 2021 and shared with the community

via an online feedback form and an in-person open house event. The community event was originally scheduled for January 2022; however, due to health and safety concerns associated with the COVID-19 pandemic, it was postponed to April 7, 2022.

The open house event was held at Little Brothers-Friends of the Elderly, a social service organization, in the neighborhood's Business District. The event was from 3 – 8 p.m. which allowed community members to attend at their convenience. During the event, community members reviewed the draft goals and future development opportunity sites, provided feedback, and enjoyed refreshments with their neighbors. Approximately 25 people attended the event.

In addition to the open house event, there was an online feedback survey that was open from December 2021 – May 2022. This survey was distributed to the Mt. Airy CURE contact list and shared during Mt. Airy Town Council meetings.

#### **Prioritzation and Draft Plan Review**

After all the meetings were held with an enormous amount of input received, goals and strategies were prioritized and the draft plan came to fruition. This plan was guided by the *Essential Elements of a Plan*, a guide used by the Department of City Planning and Engagement for the neighborhood plan process.

#### **Approval Process**

#### Community Council Approval

The Mt. Airy Town Council voted to approve the *MAP: Our Future Plan* on January 19, 2023. Multiple community members were in attendance and Mt. Airy Town Council voted to approve the plan following a presentation by the Steering Committee and City staff.

#### Departmental Review

City of Cincinnati departments, offices, and agencies reviewed this plan on February 13, 2023. Many of the departments were involved throughout the planning process while working groups were drafting and refining the goals, strategies, and action steps. Departments provided comments and thoughts on the plan.

#### City Planning Commission and City Council Review

The Steering Committee and members of the working groups presented this plan, along with City Planning & Engagement staff, to City Planning Commission on March 3, 2023 and to City Council in **[insert month]** 2022. The City Planning Commission recommended **[insert action]** and the City Council **[insert action]** the plan as Resolution No. **[insert number]**.

**Virtual Working Group meeting during the Pandemic** (photo by Belle Walsh)



**Scotty Johnson with the Steering Committee** (photo by Samantha McLean)

# HISTORY

This plan acknowledges that the neighborhood is the native homeland of the Osage, Shawnee, Myaamia, Kaskaskia, Hopewell, and Adena peoples. Following the Battles of Wabash and Fallen Timbers in the late 1700s and decades of violent land disputes, these tribes signed the Treaty of Greenville and were forced to relinquish their land. This history summary of Mt. Airy begins in the mid-1800s. Until the mid-nineteenth century, Mt. Airy was known as Brown's Grove, a small rural hamlet. Even though it was incorporated as the Village of Mt. Airy in 1865 with land given by Mill Creek and Green Townships, it was sparsely populated with only 162 residents by 1880. Most of the residents of Mt. Airy worked in the farming industry or farm-related activities with some businesses scattered along Colerain Pike such as a grocery store, wagonmaker's shop, and several saloons or inns.

In the late 1880s and early 1890s, Mt. Airy experienced a burst of growth with new residents moving in, increasing the population of between 500-600 by 1893. A significant number of residents in Mt. Airy by this time had jobs located outside of the village or had businesses not related to the agricultural industry. In the late 1890s and early 1900s, both residential development and agricultural activity slowed down. In 1911, Mt. Airy was annexed by the City of Cincinnati. In the 1910s and 1920s, the agricultural industry slowly disappeared as development was revived. By the early 1930s, there were ten businesses clustered around the intersection of Colerain Avenue and North Bend Road alone, a sharp contrast from the state of the business district in the 1880s.


The Mt Airy neighborhood is a post war (WW II) community. Though the bulk of housing was built from 1950 to 1975, much of the single-unit construction occurred since 1980. With the City's population expanding to "suburban" City neighborhoods after WW II, the community became a strong demand destination for families desiring newer construction and larger yards. Housing styles and lot sizes reflect market demand from family households formed by the baby boomers and later generations. Ranch and 1.5 story homes with three to four bedrooms are evident as built during the decades of the 1950s through the 1970s, constructed on lots twice the size of the older urban neighborhoods of the City. Strong housing demand continued into the 1980s through to the millennium, with the housing stock increasing by 400 homes within eight subdivisions built from 1985 through 2006. These later subdivisions offered a range in settings and provided amenities and styles at affordable pricing for households looking to upgrade or to initiate their home ownership status. A drive through of the housing pockets illustrates pride in ownership for all the various price points of the community with homes and yards well maintained, complimented with tree lined streets.

As the community developed, the one block business district offered a variety of walk-up or drive to businesses with a diversity of services commencing and stabilizing during the decade of the 1960s and 1970s. The history of the commercial district along Colerain from North Bend to Kirby offered a range of consumer services including at various or concurrent times the following: one IGA grocery, a United Dairy Farmers, three sit-down restaurants, multiple fast food restaurants, one household appliance store, one hardware store, one bookstore, one pharmacy, three dry cleaners, two banks, one bakery, one auto parts store, and more.

Currently the business district provides in part, wireless retail operators, a carwash, beauty product and clothing services, hair care operations, salons and barber shops, convenient stores with gas sales, an independent food mart, the Cincinnati Chapter of Little Brothers and Friends of the Elderly, a carryout restaurant and a property maintenance office.

# **PAST PLANS**

Mt. Airy has had a variety of past plans: one comprehensive neighborhood plan (1980), *Neighborhood Business District Urban Design Plan* (1996), and two area specific plans, the *Kirby Valley Hillside Study* (1980) and the *Colerain Corridor Study* (1983). These plans were considered in the creation of this plan. This section provides an overview of the past plans for the neighborhood.



#### Kirby Valley Hillside Study (1980)

After Cincinnati City Council amended the City's Zoning Code in 1976 to include Environment Quality (EQ) District Regulations, establishing Hillside Areas under the designation of Environmental Quality Hillside (EQ-HS) type became a high priority for many neighborhoods. The 1980 Kirby Valley Hillside Study reflects the neighborhood support for defining EQ-HS districts and proposes the establishment of the Kirby Valley/Mt. Airy EQ-HS 7. The land use recommendations follow the 1980 Mt. Airy Community Plan, recommending that future residential development should primarily be lowdensity and cluster, although the plan allows for medium density residential in hillside properties with insufficient lot sizes. Most of the recommended zoning changes are from current medium density residential sites to low density. The plan also proposes low-density residential as an alternative land use around the proposed Colerain Modified Freeway area, recognizing the appropriateness of alternative general land uses in case the freeway project should be abandoned in the future. The plan recognizes the important role of the

thepast


hillsides in the Mt. Airy neighborhood, where hillsides form a natural green edge delineating the College Hill, Mt. Airy, and Northside communities. The Mt. Airy Forest hillside planning boundary identified in the report stretches from 1-74 and the West Fork Valley north to North Bend Road and east to Virginia Avenue and Kirby Road. The hillside area is still an important neighborhood green space today and a touchstone of neighborhood identity.

#### Mt. Airy Community Plan (1980)

After a 1975 comprehensive plan for Mt. Airy failed to be adopted by the City Planning Commission due to insufficient community input, the Mt. Airy Town Council (MATC) spent the next few years surveying residents to develop the more community-based 1980 Mt. Airy Community Plan, which was amended in 1996. The plan was broken down into the following areas: land use and zoning; economic development; hillsides, parks, and open spaces; transportation; housing; recreation; public safety; health; social services; historic preservation; and education.


The overarching goals included eliminating blight in Mt. Airy's Neighborhood Business District (NBD) and encouraging revitalization of the NBD, preserving the beauty of Mt. Airy's hillsides, improving traffic safety and public transportation, developing a plan for bicycles, encouraging homeownership, providing housing for aging population, providing recreational opportunities for residents of all ages, reducing crime, improving and maintaining the health of all residents, providing support for a wide range of social services, raising community awareness of the history of Mt. Airy, ensuring that all students have a quality education, and providing opportunities for youth to be involved in the community.

The future land use plan focuses on the primarily residential character of Mt. Airy. As of the writing of the plan, about 33% of land was zoned as multi-family residential under the R-4 designation. However, due to the many hillsides present in Mt. Airy, much of the land zoned for multi-family could not be developed to that intensity with the available technology. To



Mt. Airu: A City of Cincinnati Neighborhood

further protect the hillsides, the plan recommends pursuing an Environmental Quality overlay that would regulate development, which was proposed in the 1980 Kirby Valley Hillside Study.




#### **Colerain Corridor Study (1983)**

The 1983 Colerain Corridor Study was created to respond to uncertainties about transportation and land use issues in the corridor. The uncertainty stemmed from changing philosophies about transportation improvement since the interchange was conceived, resulting in several iterations of the Colerain Corridor plan. The 1983 study represented a significant shift from the previously proposed expressway to identifying a group of improvements along the transportation corridor. The study also expanded on concerns mentioned in the 1980 Mt. Airy Community Plan about current residential streets, namely North Bend Road and Colerain Avenue, being treated as highways. stating that unless either the attitude changes or the city finds a way to substantially decrease traffic from those two roads. Four alternative plans for the Colerain Corridor were proposed: 1) an on-grade minimal improvement; 2) elevated connections between I-74 and Colerain; 3) adding a Virginia bypass directly connected to I-74; and 4) extending the Virginia Bypass to Hamilton and Springlawn. The four major alternatives also

included nine common roadway improvements. As of the publishment of the study, a final decision had not been made on the form of improvement. Public transportation was also considered in this study, with recommendations including increased usage of route 16 buses and increasing bus service in several designated areas. The land use recommendations outlined in the study also agree with the previous Mt. Airy plans adopted by the City Planning Commission.

### Mt. Airy Neighborhood Business District Urban Design Plan (1996)

The goal of this urban design plan was to direct the future of Mt. Airy's Neighborhood Business District (NBD). The impetus for the plan was a lack of adequate parking and the need to provide physical continuity within the district. The NBD encompasses properties along Colerain Avenue from south of North Bend Road north to Kirby Avenue and is near other economic centers. The goals and objectives of the design plan were grouped into six functional areas and ranked in order of performance: cleanliness; safety; marketing and promotions; parking and circulation; design and infrastructure; and business development. The ranking was determined through a collaboration with businesses, property owners, neighborhood residents, investors, leaders, and City staff. In addition to Urban Design implementation guidelines, an Environmental Quality-Urban District (EQ-UD) was proposed to complement the Urban Design plan by protecting and enhancing the NBD's environmental features, including signs, facades, site amenities, paving, landscaping, lighting, and parking.



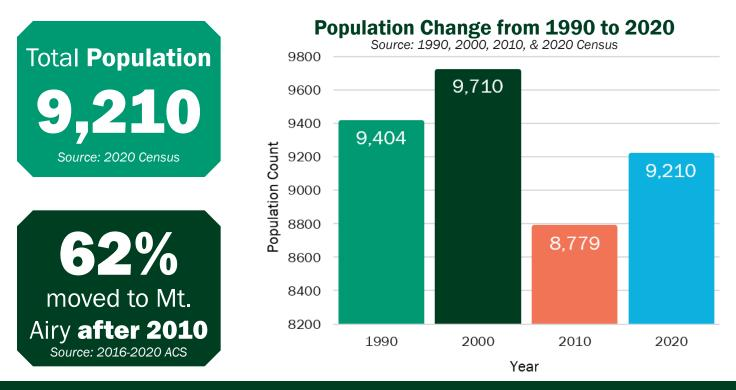
Page 15

thepast

# thepresent

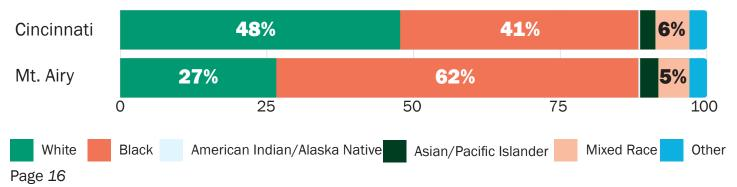
# EXISTING CONDITIONS

### POPULATION



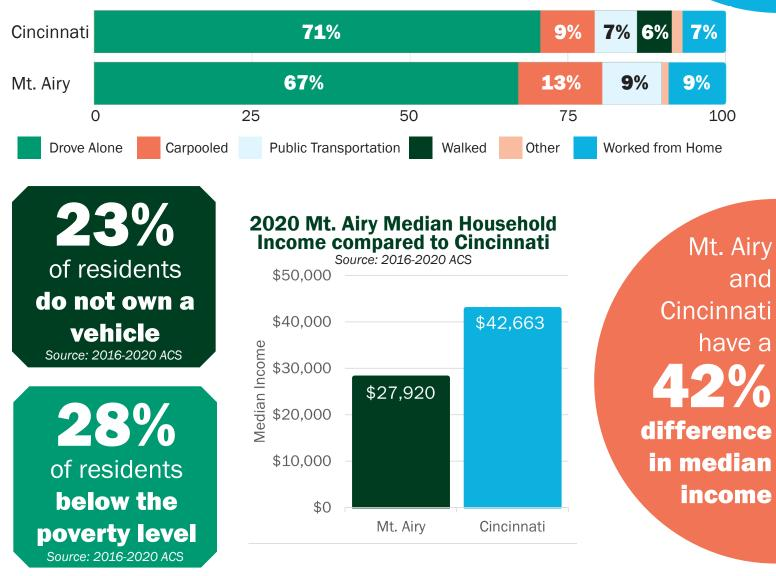
The total Mt. Airy population in 2020 was 9,210, a 5% increase from 2010, although still lower than 1990 and 2000 population levels. The increase in population was accompanied by an influx of new residents, with 62% of current Mt. Airy residents moving to the neighborhood after 2010. Mt. Airy is also a majority-minority neighborhood, with a higher percentage of Black or African American residents compared to Cincinnati as a whole, 62% and 41% respectively.

### Race Breakdown in Mt. Airy compared to Cincinnati Source: 2020 Census



### Commute Methods in Mt. Airy compared to Cincinnati Source: 2020 Census

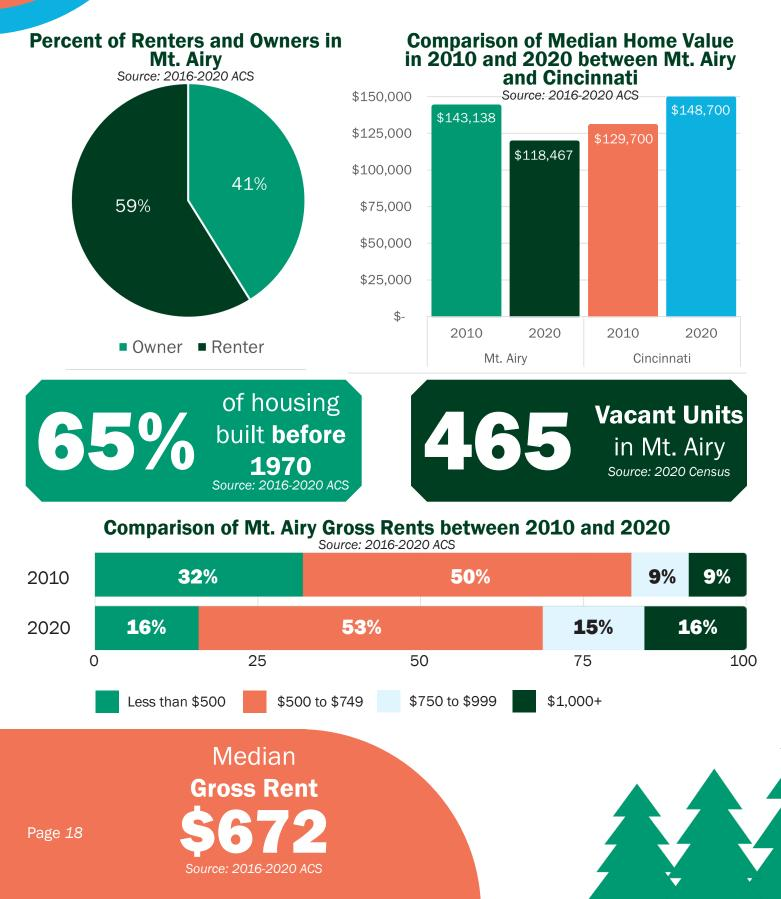




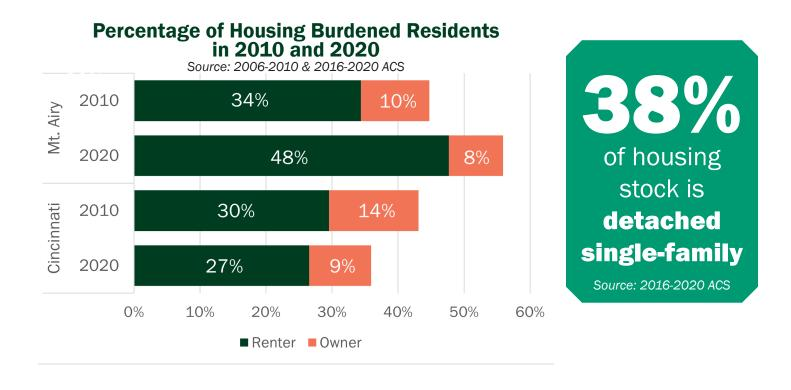
At 67%, the primary method Mt. Airy residents use to commute is driving alone in a personal vehicle, although carpooling is a distant second at 13%. The percentage of carpooling residents is four percentage points higher than in Cincinnati overall, which could be linked to 23% of Mt. Airy residents not owning a vehicle, compared to 19% of Cincinnati residents who do not own a vehicle. The largest category difference was the number of residents who commute by walking, with almost zero percent of residents in Mt. Airy walking to work.

The median household income in Mt. Airy is lower than the City as a whole, with a difference of 42% and lower by about \$14,743. Additionally, the poverty rate among Mt. Airy residents is 28%, four percentage points higher than the City of Cincinnati.

HOUSING



# thepresent



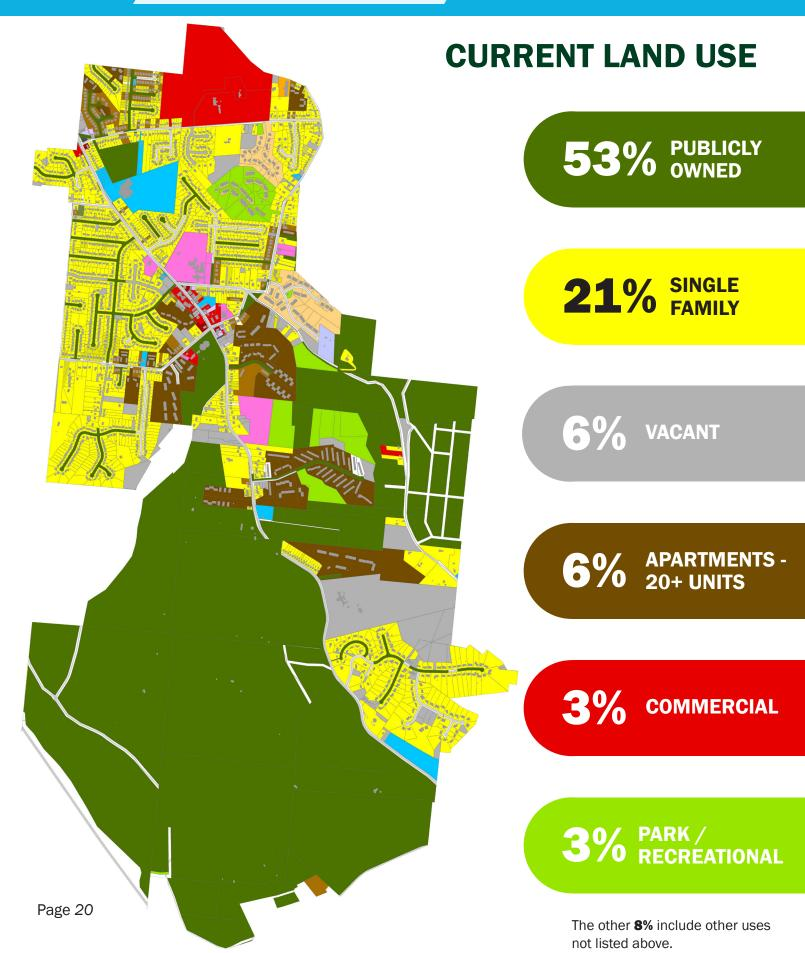
**A majority of Mt. Airy residents rent their homes instead of owning them**, 59% to 41%, respectively. Almost 50% of residents who are renting are considered housing burdened by HUD's definition, meaning nearly half of Mt. Airy renters spend 30% or more of their income on housing.

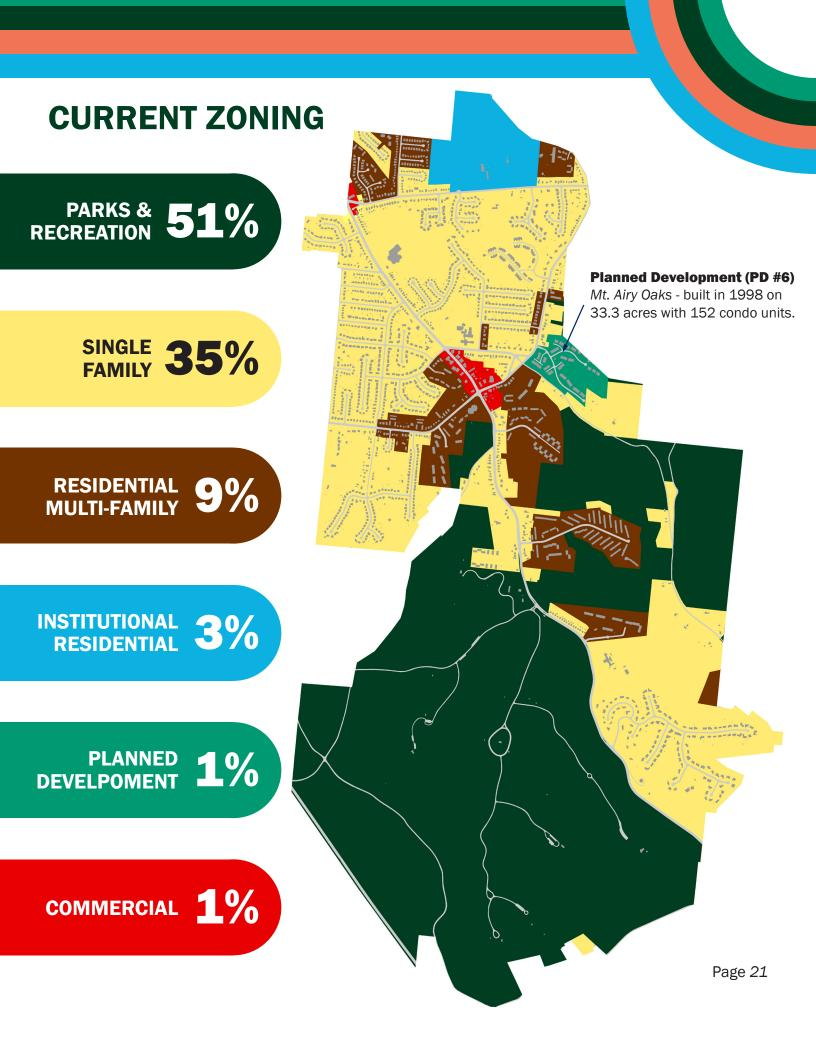
The overall percentage of housing burdened residents in Mt. Airy is around 20 percentage points higher than Cincinnati as a whole.

The **median rent in Mt. Airy increased since 2010**, going from \$583 to \$672 per month, with the percentage of units renting at \$750 per month or more increasing from 18% to 31%.



# thepresent





# thefuture

# THE GUIDING

Mount Airy is a **gateway** neighborhood, with access points to three townships and other Cincinnati neighborhoods, that strives to create an *inviting*, *appealing*, *safe*, and **revitalized** environment, highlighting famous *landmarks* and **welcoming** new neighbors who will work collaboratively with one another to **map the future** of Mount Airy.

The six Theme Areas for Mount Airy: Map our Future are found on the next page (page 23).

Each of these theme areas have detailed goals, strategies, and action steps that prioritize the ideas of the community. Each of these may be found in the Implementation Tables in the Appendix located at the end of the document. These Implementation Tables will help the community prioritize each goal and strategy, while identifying appropriate resources and timelines.







# TRANSPORTATION

# **PUBLIC SAFETY**



# BUSINESS DISTRICT



# COMMUNITY & MARKETING



## HOUSING



# PARKS & RECREATION

## **TRANSPORTATION** GOALS, STRATEGIES, & ACTION STEPS

Safe and comfortable connections between hubs of activity are the focus of Mt. Airy's transportation future. Whether a person is traveling by car, foot, bike, or bus, the overarching goal is to foster a transportation environment that allows people to easily get where they want to go while strengthening Mt. Airy's business district.



Implement traffic calming on major thoroughfares to reduce accidents and speeding

#### Strategy 1.1: Increase on-street parking

Strategy 1.2: Consider a roundabout at Kirby Road and the W. North Bend Road intersection

**Strategy 1.3: Consolidate or eliminate left hand turns in the business district** 

Action Step 1.3.1: Review crash data for left hand turns, specifically at Thornton's, Taco Bell, and the southern portion of the Business District where appropriate

Action Step 1.3.2: Work with businesses to combine access points to eliminate excessive curb cuts

Action Step 1.3.3: Reference and coordinate goals from Colerain Township's Colerain Corridor Study

# GOAL 2

#### Enhance multimodal transportation options and increase pedestrian safety

### Strategy 2.1: Improve crosswalks with enhanced lighting or traffic lights

Strategy 2.2: Build sidewalks where needed and repair existing sidewalks to City standards

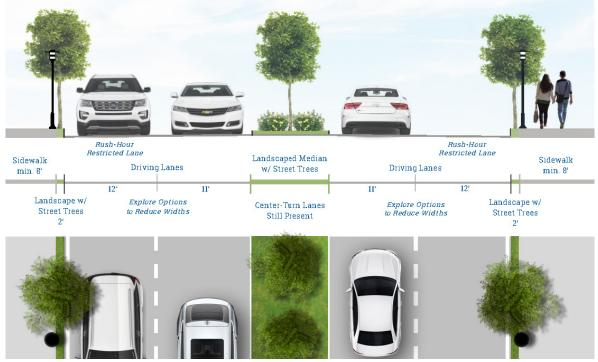
Strategy 2.3: Develop a bike/walking trail from Mt. Airy Forest to the Business District

#### Mt. Airy CURE Colerain Avenue Corridor Study (June 2021)

In pursuit of creating a consistent, appealing, and safe public environment along the Colerain Avenue Corridor, Mt. Airy CURE, in partnership with KZF Design, generated goals and recommendations that will foster a safer transportation experience. The recommendations from the study are:

- Construct new 8' minimum sidewalks with 2' collector strip, curbs, and rebuild driveways along both sides of Colerain Avenue
- Incorporate street trees along the Corridor where possibe
- · Buffer areas between street, sidewalk, and parking lots
- Utilize service/access roads
- Enforce uniform signage and consolidation
- Implement pedestrian-scale lighting along the Corridor

#### The proposed improvements to Colerain Avenue were explored in the graphic below.



Source: Mt. Airy CURE Colerain Avenue Study

## **PUBLIC SAFETY** GOALS, STRATEGIES, & ACTION STEPS

Getting more eyes on the street is a core component of Mt. Airy's public safety goals. The more residents and businesses are invested in creating a community that watches out for each other, the safer the neighborhood as a whole will be.



Reduce speeding on Colerain Avenue and North Bend Road Strategy 1.1: Install raised crosswalks, bump outs, speed cushions where appropriate and make crosswalks more visible

Action Step 1.1.1: Prioritize these improvements along Colerain Avenue and W. North Bend Road and areas with higher pedestrian traffic

Strategy 1.2: Work with Police District 5 to increase targeted speeding enforcement



Work with Police District 5 to improve community/police relations Strategy 2.1: Work with District 5 to assign a Community Police Officer specifically for Mt. Airy who is involved in the community

Strategy 2.2: Identify resources and social capital to restart Citizens on Patrol

Action Step 2.2.1: Partner with local businesses for sponsorships of forest amenities

Strategy 2.3: Partner with Police with National Night Out or bus students to Police Station for tours/touch a truck



Implement a neighborhood wide Neighborhood (Block) Watch program

### Strategy 3.1: Create a neighborhood safety plan with the Police advising

Action Step 3.1.1: Work with institutions to run safety/ outreach campaigns in neighborhood

Action Step 3.1.2: Lights on front porches, lock doors, design standards to reduce crime

Strategy 3.2: Collaborate with Recreation for amenities and programming and the Colerain and Shepherd Recreation Area

Action Step 3.2.1: Connect youth who sell water on corners with the established programming

# **GOAL**<sup>4</sup>

Increase safety on Hawaiian Terrace and Bahama Terrace

### Strategy 4.1: Work with property owners to improve buildings, playgrounds and common spaces

Action Step 4.1.1: Apply for the City's rental inspection program

Strategy 4.2: Encourage landlords neighborhood wide to accept a mix of market rate and housing vouchers with the aim to deconcentrate poverty

Strategy 4.3: Create plan for purchasing the property if owners decide to sell



### **BUSINESS DISTRICT** GOALS, STRATEGIES, & ACTION STEPS

The vision for Mt. Airy's business district hinges on revitalization of both through the physical built environment and the social atmosphere, transforming the district into the welcoming gateway it was meant to be.

GOAL<sup>1</sup>

Develop the Business District into an attractive environment for both Mt. Airy residents and visitors Strategy 1.1: Develop attractive gateways at both entrances to the Business District

Strategy 1.2: Make the Business District more pedestrian friendly

Action Step 1.2.1: Design and implement a well-lit, aesthetically pleasing, safe, and uniform streetscape

Action Step 1.2.2: Study the feasibility of landscape medians, bump outs, raised crosswalks, etc.

Action Step 1.2.3: Create more public gathering spaces that are programmed year-round

### Strategy 1.3: Hold more events within the Business District

Action Step 1.3.1: Build partnerships with local businesses to host these events

Strategy 1.4: Address litter challenges in the Business District

Strategy 2.1: Strategically acquire and redevelop property according to the Urban Design Overlay District standards

Strategy 2.2: Work with the Department of Transportation & Engineering to implement the KZF study recommendations

GOAL 2

Improve the built environment of the Business District



Improve the built environment of the Business District (cont.) Action Step 2.2.1: Study the feasibility of an access road behind the eastern businesses to help eliminate lefthand turns onto Colerain Avenue

Strategy 2.3: Focus on maintaining and creating building facades that contribute to the streetscape of the Business District

Action Step 2.3.1: Help current businesses freshen up their storefronts

#### Strategy 2.4: Prioritize future redevelopment efforts for one-to-two single story commercial uses where appropriate for the corner of Colerain Avenue and W. North Bend Road

Action Step 2.4.1: Reassess potential opportunities (if any come to fruition) in 2-3 years and rethink efforts to include 3-4 story mixed-use development(s)

Action Step 2.4.2: Continue outreach to potential developers or investors to highlight corner property

Action 2.4.3: Ensure all developments meet the Urban Design Overlay District guidelines and continue to update the guidelines to meet the community's wishes

Action 2.4.4: The existing buildings on this corner are recommended for demolition by this Plan (see map on page 39)

#### Strategy 2.5: Expand the existing Neighborhood Business District north along Colerain to include Little Flower Future Development Opportunity (FDO):

Action 2.5.1: Explore the option of 'splitting' the Little Flower FDO to allow for the possibility of mixeduse development along the eastern side of Colerain Avenue allowing the western half of the site to continue with future single-family development or mixed-use efforts.

## **COMMMUNITY & MARKETING** GOALS, STRATEGIES, & ACTION STEPS



Communicating important neighborhood meetings, issues, and opportunities to Mt. Airy residents and encouraging participation in community matters is paramount to the future development of the neighborhood. In addition to internal marketing and communication, Mt. Airy is also looking to its neighbors and the City to collaborate and share what Mt. Airy has to offer.



Develop programs/ incentives for more people to attend Mt. Airy Town Council meetings Strategy 1.1: Partner with Mt. Airy institutions to raise awareness of meetings and issues affecting the neighborhood



Strengthen the Quality-of-Life Committee under Mt. Airy Town Council Strategy 2.1: Recruit volunteers to attend meetings and get organized

Strategy 2.2: Lobby the City for the Neighborhood Enhancement Program (NEP)

Strategy 2.3: Increase access to resources for housing, job centers, events and social service programming

Action Step 2.3.1: Recruit social services into the neighborhood during neighborhood events, etc.

Action Step 2.3.2: If demand is there, recruit job and social service providers to open an office in the neighborhood

# GOAL <sup>3</sup>

Develop a community meeting space for Mt. Airy residents to gather

## Strategy 3.1: Host pop-up community events to create temporary gathering spaces

Action Step 3.1.1: Have a mobile circus event in Business District and Church parking lot

Action Step 3.1.2: Partner with Little Flower Parish to host events on their property

Strategy 3.2: Create a designated indoor/outdoor public space at Mt. Airy School or within the Business District



Create a neighborhood roundtable with other neighborhoods to discuss similar problems/solutions Strategy 4.1: Reach out to College Hill, Northside, Villages at Roll Hill, Westwood, and Colerain and Green Township to discuss common issues and developments that may affect both areas

Action Step 4.1.1: Develop contacts with each neighborhood and share information when needed



Market Mt. Airy's assets to existing and future residents, business owners, and visitors Strategy 5.1: Develop a marketing program for Mt. Airy Community Learning Center, Mt. Airy School-Based Health Center, Mt. Airy Forest, Mt. Airy Commons, etc.

Action Step 5.1.1: Research existing Mt. Airy businesses that could help, or utilize UC students, as part of a design studio



Page 31

# **HOUSING** GOALS, STRATEGIES, & ACTION STEPS



Mt. Airy should support existing and future residents of all income levels and lifestyles by providing a variety of quality, well-cared for housing options with incentives and assistance for property owners to maintain housing units.



Maintain and enhance the singlefamily housing stock

#### **Strategy 1.1: Conduct outreach and connect property** owners with financial and technical assistance to help them maintain their property

Action Step 1.1.1: Identify and connect property owners with programs, such as the Homestead Exemption, that can assist them with rapidly increasing property taxes and other financial assistance programs, such as utility assistance

Action Step 1.1.2: Partner with landlords of singlefamily properties to address property maintenance concerns

Action 1.1.3: Continue to report and be proactive with reporting code violations

#### Strategy 1.2: Create an incentive program for wellmaintained properties

Action Step 1.2.1: Start a "Home of the Month" program with yard signs



Identify blighted and problem properties and work with property owners to improve them Strategy 2.1: Create a landlord partnership with larger multi-family properties to help better understand landlords and what services could be provided to assist them

Action Step 2.1.1: Build a database of existing multifamily properties and contact information and keep it updated

Action Step 2.1.2: Hold quarterly meetings with landlords to discuss common issues/problems and brainstorm ideas for solutions and incentives to help

## Strategy 2.2: Encourage a mix of market-rate and subsidized rental units in large apartment complexes

#### Strategy 2.3: Improve the quality of rental units

Action Step 2.3.1: Apply for the City rental inspection pilot program to inspect all units in Mt. Airy



Support existing residents who want to stay in Mt. Airy Strategy 3.1: Develop tenant support programs to help families address substandard living conditions without fear of retaliation from their landlord

Strategy 3.2: Develop more senior housing so seniors can stay in Mt. Airy

Strategy 3.3: Develop support/toolkits to assist low-moderate income homeowners and increase homeownership opportunities

# **PARKS & RECREATION** GOALS, STRATEGIES, & ACTION STEPS

Capitalizing on Mt. Airy's current recreational resources, from the vast and beautiful Mt. Airy Forest to the Colerain and Shepherd Recreation Area, the future of Mt. Airy Parks and Recreation relies on improving existing facilities and providing greater access for all residents and visitors.

# GOAL 1

Hold more events in Mt. Airy Forest to bring people into the neighborhood

# Strategy 1.1: Partner with Cincinnati nature groups to bring events to Mt. Airy Forest

#### Strategy 1.2: Improve perception of safety in Mt. Airy Forest

Action Step 1.2.1: Add more security lighting in Park

Action Step 1.2.2: Add functioning and regularly maintained cameras to the Forest

Strategy 2.1: Continue to market and attend Mt. Airy Forest Advisory Committee meetings to maintain and improve the forest

Strategy 2.2: Improve identification and wayfinding signage for the forest

Action Step 2.2.1: Partner with local businesses for sponsorship of forest amenities

Strategy 2.3: Develop a bike/walking trail from Mt. Airy Forest to the Business District

**GOAL** 2 Work with the Park Board to implement the recommendations of the Mt. Airy Forest Plan **GOAL**3

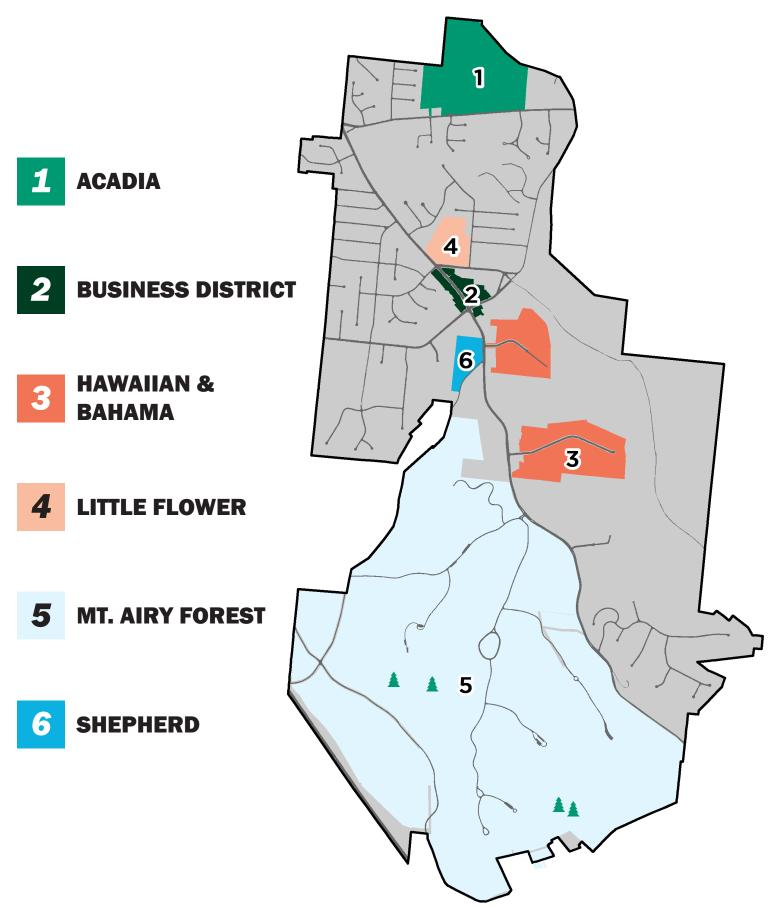
Increase awareness/ utilization of existing recreational amenities and enhance existing recreation assets to serve the neighborhood population Strategy 3.1: Utilize Mt. Airy School for community events, potentially partnering with Cincinnati Recreation Commission

Strategy 3.2: Collaborate with Cincinnati Recreation Commission and local nature clubs for amenities and programing, including the Colerain and Shepherd Recreation Area

# thefuture

# FUTURE DEVELOPMENT OPPORTUNITIES

Based on the many goals and strategies that were outlined in the previous section, the following six future development opportunities (FDOs) were identified on page 37. These areas were identified solely as **potential** development opportunities in the future, in case there would be possibilities of redevelopment or sales.



# ACADIA

Future development opportunities for the **excess land surrounding the Pinecroft at Crosley Estate** and the Glenwood Gardens Behavioral Center focus on bringing more recreational opportunities to Mt. Airy residents. Recreational concepts proposed include an outdoor or drive-in movie theater, a park with a walking loop connecting to Pinecroft, and a fishing lake.

The goal of the development would be to attract more people to the area and add to Mt. Airy's portfolio of recreational activities. Another potential development option is to construct more single-family homes on the excess land, contributing to the neighborhood's residential character.



# **BUSINESS DISTRICT**



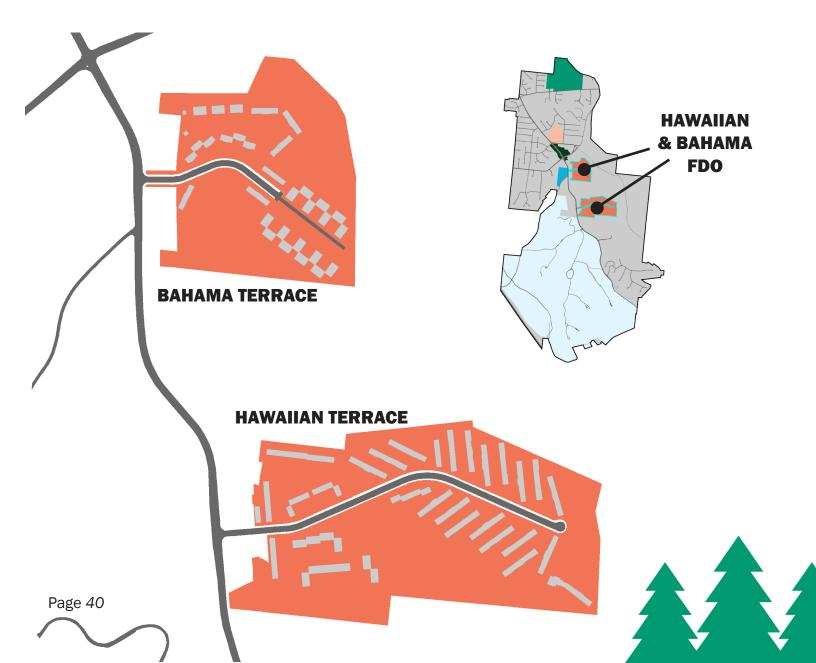
While Mt. Airy's current **Neighborhood Business District** is a little lackluster, a partnership with KZF Design produced a plan to make the district a focal point for the community. A major factor impacting accessibility in the district is traffic safety. Between excessive speeding on Colerain Avenue and dangerous intersections, particularly at crossroads North Bend and Colerain, implementing traffic calming measures is a priority to make the street safer. Some ideas for future development that could slow traffic and create a safer pedestrian experience are adding a roundabout or square at the intersection of Colerain and North Bend, making the intersection a gateway into the district, constructing medians on the stretch of Colerain Avenue that runs through the business district, widening sidewalks to eight feet, and improving crosswalks.

Other development opportunities identified in the business district are using the Impact Worship Center and Little Flower Church parking lots for big events, engaging Speedway and Thornton's to become more integrated into the community, bringing a wider variety of businesses to the district and creating job opportunities for Mt. Airy residents, more extensive marketing of Mt. Airy restaurants, and exploring the potential for rooftop gardens in the district. The corner of North Bend and Colerain is ideal for redevelopment efforts. Page 39

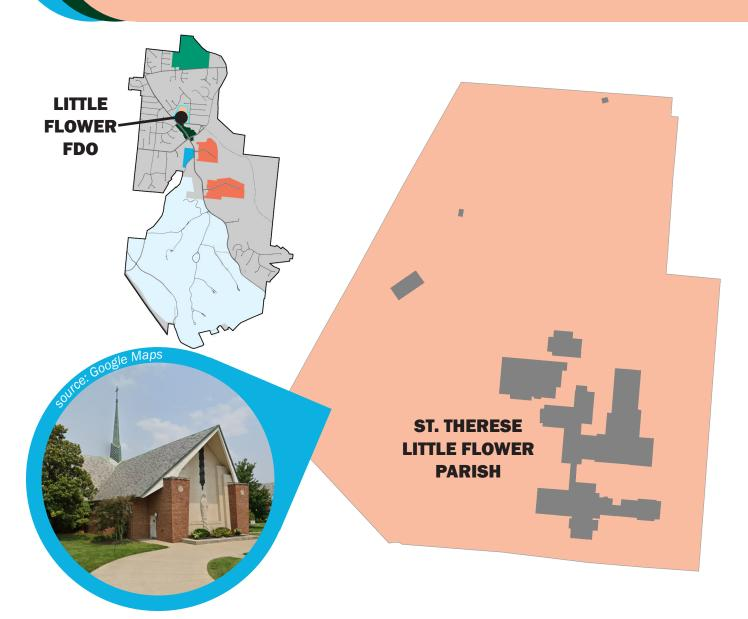
# HAWAIIAN & BAHAMA

Redevelopment along **Hawaiian Terrace and Bahama Terrace** presents several opportunities to improve the lives of residents on those streets. According to feedback, current living conditions are poor, with reports of broken playground equipment, absentee landlords, neighborhood isolation, lack of amenities, and long distances to bus stops, with some apartments being up to a mile away.

The proposed future development of these streets includes creating a mixed-income community with different types of housing by maintaining the current number of low-income units and adding additional mixed-income units. Existing buildings and landscape should be improved, and initiatives to get more residents involved with the Mt. Airy Town Council would help current residents guide the development of their communities.



# **LITTLE FLOWER**



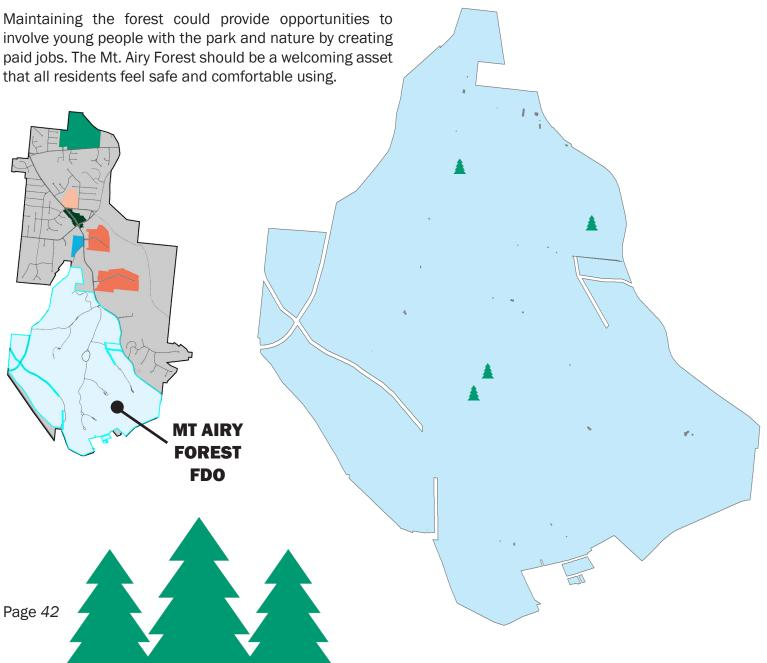
St. Therese Little Flower Parish is a Catholic Church on the corner of Kirby Avenue and Little Flower Avenue, just north of Mt. Airy's business district. While the church will ideally stay in operation, potential redevelopment options were considered in case they decide to relocate. The existing buildings could be used by future institutions, although other options include creating a public park with programming as a community gathering space, starting a community garden, adding walking paths to connect surrounding neighborhoods to the business district, bringing more commercial development along Colerain Avenue, and using the land for more single-family homes with some park space. While all the options described are potential redevelopment opportunities, if the site is ever sold, it will be imperative to involve the community early on in any redevelopment plans. Across the street from Little Flower Parish, south of Kirby Avenue, another development opportunity was identified: building a playground behind the Little Brothers - Friends of the Elderly building. The playground addition would benefit the nearby Constance Constant Care daycare center.

Page 41

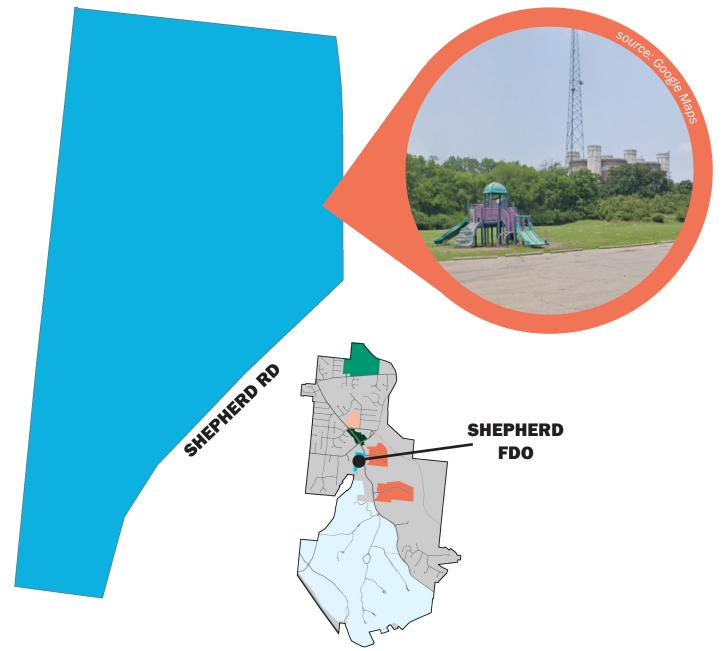
# **MT. AIRY FOREST**

The **Mt. Airy Forest** is a recreational highlight of the neighborhood, although feedback recognized that the sites existing assets and events, including disc golf, walking groups, arboretum, and amphitheater, could benefit from better advertising. In addition to supporting existing facilities, more mountain bike trails would benefit visitors, since people are currently mountain biking on hiking trails when they are muddy, which tears them up and makes hiking on the trails less pleasant. The horse trail along Shepherd Creek should also be improved to make it more navigable by foot.

To expand the forest, the City should purchase the property northwest of Shepherd Creek Road and Diehl Road between I-74 and West Fork Road. Another focus in the Mt. Airy Forest is increasing investments in safety measures and litter reduction, including more frequent security patrols and removing graffiti at Trail Ridge.



# SHEPHERD



The current Shepherd Recreation Area is underutilized; more activities are needed for children and youth. Activities could include a winter park, flag football leagues, a splash pad, and more active programming, such as a fitness trail. The recreation space has tremendous potential to connect the business district to Mt. Airy Forest and surrounding neighborhoods and includes a great view of the water towers.

The developed amenities, including more seating and lighting, would also serve the nearby area as a safety measure, putting more eyes on the street. Traffic calming elements should also be explored, particularly adding a sheltered bus stop in front of the water towers and installing traffic lights at Bahama Terrace and south of Bahama Terrace.

# APPENDICES IMPLEMENTATION TABLES



# **ABBREVIATIONS**

Each goal, strategy and action step may be found outlined in each of the appropriate tables on the next few pages. These are highlighted in addition to the priority level, approximate time frames, and suggested partners that could assist or can collaborate with in the implementation of the vision. Abbreviations of suggested partners may be found below.

#### Abbreviations:

- B&I Department of Buildings and Inspections
- CCA Citizen Complain Authority

**CPD** – Cincinnati Police Department

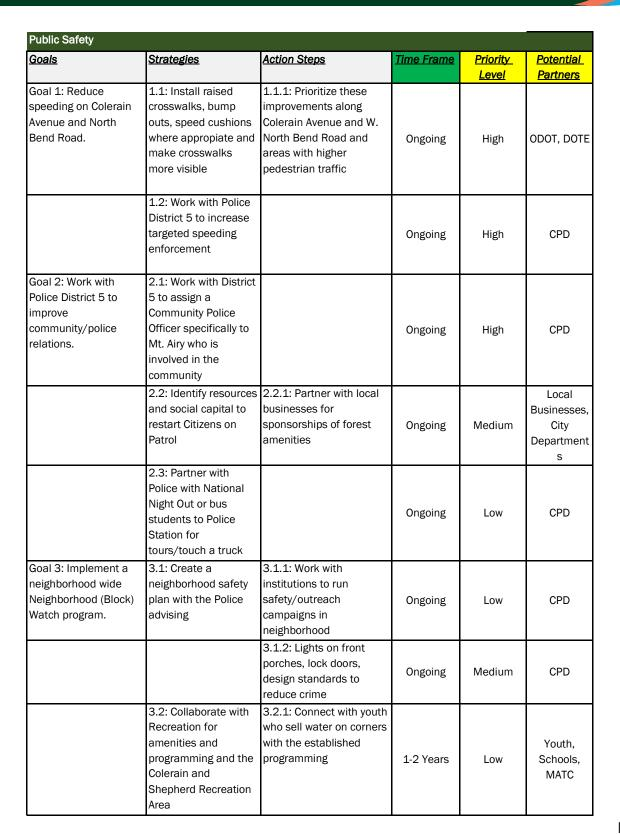
- CP Cincinnati Parks
- **CPS** Cincinnati Public Schools
- **CRC** Cincinnati Recreation Commission
- DCED Department of Community and Economic Development
- DCPE Department of City Planning and Engagement
- **DPS** Department of Public Services
- DOTE Department of Transportation and Engineering
- **INN** Invest in Neighborhoods
- **ODOT** Ohio Department of Transportation
- OKI Ohio Kentucky Indiana Regional Council of Governments
- MACLC Mt. Airy Community Learning Center
- MAFAC Mt. Airy Forest Advisory Committee
- MAS Mt. Airy School
- MATC Mt. Airy Town Council
- **NBW** Neighborhood Block Watch
- TST Tri-State Trails



# **TRANSPORTATION** GOALS, STRATEGIES, & ACTION STEPS

Goals	<u>Strategies</u>	Action Steps	<u>Time Frame</u>	<u>Priority</u> <u>Level</u>	<u>Potential</u> <u>Partners</u>
Transportation			<u> </u>		
Goal 1: Implement traffic calming on	1.1 Increase street parking		Ongoing	Medium	DOTE
major thoroughfares to reduce accidents and speeding.	1.2: Consider a roundabout at Kirby Road and the W. North Bend Road intersection		2-5 Years	Low	DOTE, ODOT, MATC
	1.3: Consolidate or eliminate left hand turns in the business district	1.3.1: Review crash data for left hand turns, specifically at Thorton's, Taco Bell, and the southern portion of the Business District where appropriate	2-5 Years	Medium	OKI, DOTE, ODOT
		1.3.2: Work with businesses to combine access points to eliminate excessive curb cuts	Ongoing	Medium	Businesses, MATC, DOTE
		1.3.3: Reference and coordinate goals from Colerain Township's Colerain Corridor Study	Ongoing	Medium	Colerain Township, DOTE, ODOT
Goal 2: Enhance multi- modal transportation options and increase pedestrian safety.	2.1: Improve crosswalks with enhanced lighting or traffic lights		Ongoing	High	ODOT, DOTE
	2.2: Build sidewalks where needed and repair existing sidewalks to City standards		Ongoing	High	ODOT, DOTE
	2.3: Develop a bike/walking trail from Mt. Airy Forest to the Business District		5-10 Years	Low	Parks, Businesses, TST

# **PUBLIC SAFETY** GOALS, STRATEGIES, & ACTION STEPS



# **PUBLIC SAFETY** GOALS, STRATEGIES, & ACTION STEPS



Goal 4: Increase safety on Hawaiian Terrace and Bahama Terrace.	4.1: Work with property owners to improve buildings, playgrounds and common spaces	4.1.1: Apply for the City's rental inspection program	1-2 Years	Low	B&I
	4.2: Encourage landlords neighborhood wide to accept a mix of market rate and housing vouchers with the aim to deconcentrate poverty		Ongoing	Medium	DCED, City Department s
	4.3: Create plan for purchasing the property if owners decide to sell		2-5 Years	Medium	DCED, City Department S

# **BUSINESS DISTRICT** GOALS, STRATEGIES, & ACTION STEPS

Business District	Business District				
<u>Goals</u>	<u>Strategies</u>	<u>Action Steps</u>	<u>Time Frame</u>	<u>Priority</u> <u>Level</u>	<u>Potential</u> <u>Partners</u>
Goal 1: Develop the Business District into an attractive environment for both Mt. Airy residents and visitors.	1.1: Develop attractive gateways at both entrances to the Business District		5-10 Years	High	
	1.2: Make the Business District more pedestrian friendly	aesthetically pleasing, safe, and uniform streetscape	2-5 Years	High	
		1.2.2: Study the feasibility of landscape medians, bump outs, raised crosswalks, etc.	2-3 Years	High	ODOT, DOTE
		1.2.3: Create more public gathering spaces that are programmed year-round	Ongoing	Medium	Parks, Businesses
	1.3: Hold more events within the Business District		Ongoing	Low	Businesses, MATC
	1.4: Address litter challenges in the Business District		Ongoing	Medium	DPS
Goal 2: Improve the built environment of the Business District.	2.1: Strategically acquire and redevelop property according to the Urban Design Overlay District standards		5-10 Years	Medium	The Port, DCED, City Depts.
	2.2: Work with the Department of Transportation and Engineering (DOTE) to implement the KZF study recommendations	2.2.1: Study the feasibility of an access road behind the eastern businesses to help eliminate lefthand turns onto Colerain Avenue	2-5 Years	High	DOTE
	2.3: Focus on maintaining and creating building facades that contribute to the streetscape of the Business District	2.3.1: Help current businesses freshen up their storefronts	Ongoing	High	Businesses

	for one-to-two single story commercial uses where appropriate for the corner of Colerain	2.4.1: Reassess potential opportunities in 2-3 years and rethink efforts to include 3-4 story mixed- used development(s)	2-3 Years	Medium	DCED
	Avenue and W. North Bend Road	2.4.2: Continue outreach to potential developers or investors to highlight corner property	Ongoing	Medium	DCED, City Depts.
		2.4.3: Ensure all developments meet the Urban Design Overlay District guidelines and continue to update guidelines to meet the community's wishes	Ongoing	Medium	DCPE, City Depts.
	2.4.4: The existing buildings on this corner are recommended for demolition by this Plan	1-2 Years	High	Buildings, City Depts.	
	2.5: Expand the existing NBD north along Colerain to include Little Flower FDO	2.5.1: Explore the option of 'splitting' the Little Flower FDO to allow for the possibility of mixed- use development along the eastern side of Colerain Ave, allowing the western half of the site to continue with future development efforts	2-5 Years	Low	MATC, DCED

# COMMMUNITY & MARKETING



## GOALS, STRATEGIES, & ACTION STEPS

Community & Marketin	g				
<u>Goals</u>	<u>Strategies</u>	Action Steps	<u>Time Frame</u>	<u>Priority</u> <u>Level</u>	<u>Potential</u> <u>Partners</u>
Goal 1: Develop programs/incentives for more people to attend Mt. Airy Town Council Meetings.	1.1: Partner with Mt. Airy institutions to raise awareness of meetings and issues affecting the neighborhood.		Ongoing	Medium	Businesses, MATC
Goal 2: Strengthen the Quality-of-Life Committee under Mt. Airy Town Council.	2.1: Recruit volunteers to attend meetings and get organized		Ongoing	Medium	MATC
	2.2: Lobby the City for the Neighborhood Enhancement Program (NEP)		Ongoing	High	City Department S
	2.3: Increase access to resources for housing, job centers, events and social service programming	2.3.1: Recruit social services into the neighborhood during neighborhood events, etc.	Ongoing	High	Businesses, City Department S
		2.3.2: If demand is there, recruit job and social service providers to open an office in the neighborhood	Ongoing	Medium	
Goal 3: Develop a community meeting space for Mt. Airy residents to gather.	3.1: Host pop-up community events to create temporary gathering spaces	3.1.1: Have a mobile circus event in Business District and Church parking lot	1-2 Years	Low	Businesses, Church
		3.1.2: Partner with Little Flower Parish to host events on their property	Ongoing	Low	Little Flower
	3.2: Create a designated indoor/outdoor public space at Mt. Airy School or within the Business District		2-3 Years	Medium	DCED, City Department s

Goal 4: Create a neighborhood roundtable with other neighborhoods to discuss similar problems/solutions.	4.1: Reach out to College Hill, Northside, Villages at Roll Hill, Westwood, and Colerain and Green Township to discuss common issues and developments that may affect both areas	4.1.1: Develop contracts with each neighborhood and share information when needed	Ongoing	Medium	DCED, City Department S
Goal 5: Market Mt. Airy's assets to existing and future residents, business owners, and visitors.	5.1: Develop a marketing program for Mt. Airy Community Learning Center, Mt. Airy School-based Health Center, Mt. Airy Forest and Mt. Airy Commons	5.1.1: Research existing Mt. Airy businesses that could help, or utilize UC students, as part of a design studio.	2-5 Years	Low	UC, Schools, Businesses

# **HOUSING** GOALS, STRATEGIES, & ACTION STEPS



Housing	Stratagies	Action Store	Time Frence	Drioriti	Detential
<u>Goals</u>	<u>Strategies</u>	<u>Action Steps</u>	<u>Time Frame</u>	<u>Priority</u> Level	<u>Potential</u> <u>Partners</u>
Goal 1: Maintain and enhance then single- family housing stock.	1.1: Conduct outreach and connect property owners with financial and technical assistance to help them maintain their property	1.1.1: Identify and connect property owners with programs, such as the Homestead Exemption, that can assist them with rapidly increasing property taxes andother financial assistance programs, such as utility assistance	2-5 Years	High	City Depts.
		1.1.2: Partner with landlords of single-family properties to address property maintenance concerns	Ongoing	High	Landlords, MATC
		1.1.3: Continue to report and be proactive with reporting code violations	Ongoing	High	CPD
	1.2: Create an incentive program for well-maintained properties	1.2.1: Start a "Home of the Month" program with yard signs	6 Months - 1 Year	Low	MATC
Goal 2: Identify blighted and problem properties and work with property owners to improve them.	partnership with larger multi-family properties	2.1.1: Build a database of existing multi-family properties and contact information and keep it updated	Ongoing	Low	City Depts.
		2.1.2: Hold quarterly meetings with landlords to discuss common issues/problems and brainstorm ideas for solutions and incentives	Ongoing	Medium	Landlords, MATC
	2.2: Encourage a mix of market-rate and subsidized rental units in large apartment complexes		Ongoing	High	City Depts.

	2.3: Improve the quality of rental units	2.3.1: Apply for the City rental inspect pilot program to inspect all units in Mt. Airy	2-3 Years	Low	B&I, City Depts.
Goal 3: Support existing residents who want to stay in Mt. Airy.	3.1: Develop tenant support programs to help families to address substandard living conditions without fear of retaliation from their landlord		Ongoing	Medium	Landlords, MATC, City Depts.
	3.2: Develop more senior housing so seniors can stay in Mt. Airy		Ongoing	High	City Depts.
	3.3: Develop support/toolkits to increase low- moderate income homeowners and homeownership opportunities		Ongoing	Medium	CMHA, City Depts.

## **PARKS & RECREATION** GOALS, STRATEGIES, & ACTION STEPS

#### Parks & Recreation

<u>Goals</u>	<u>Strategies</u>	<u>Action Steps</u>	<u>Time Frame</u>	<u>Priority</u> Level	<u>Potential</u> Partners
Goal 1: Hold more events in Mt. Airy Forest to bring people into the neighborhood.	1.1: Partner with Cincinnati nature groups to bring events to Mt. Airy Forest		Ongoing	Medium	MATC
	1.2: Improve perception of safety in Mt. Airy Forest	1.2.1: Add more security lighting in Park	2-5 Years	High	CPD
Goal 2: Work with the Park Board to implement the recommendations of the Mt. Airy Forest Plan.	2.1: Continue to market and attend Mt. Airy Forest Advisory Committee meetings to maintain and improve the forest		Ongoing	High	MAFAC
	2.2: Improve identification and wayfinding for the forest	2.2.1: Partner with local businesses for sponsorships of forest amenities	Ongoing	High	Businesses
	2.3: Develop a bike/walking trail from Mt. Airy Forest to the Business District		5-10 Years	Medium	Businesses MAFAC
Goal 3: Increase awareness/utilization of existing recreational amenities and enhance existing recreation assets to serve the neighborhood population.	3.1: Utilize Mt. Airy School for community events, potentially partnering with Cincinnati Recreation Commission		Ongoing	Low	Schools
	3.2: Collaborate with Cincinnati Recreation Commission (CRC) and local nature clubs for amenities and programming, including the Colerain and Shepherd Recreation Area		Ongoing	Medium	CRC


# MT. AIRY COLERAIN AVENUE COORIDOR STUDY KZF Design & Mt. Airy Cure

Page 56

Page 56

## **Mt. Airy** Colerain Avenue Corridor Study

June 2021



## Acknowledgements



Mount Airy Community Urban Redevelopment Enterprise (CURE)

Daniel Traicoff, Former Executive Director, Mt. Airy CURE Emma Norbut, Executive Director, Mt. Airy CURE Casandre Walsh, President, Mt. Airy CURE Mark Menkhaus, President, Mt. Airy Civic Club

#### **City of Cincinnati**

James Weaver, Senior City Planner, City of Cincinnati Planning Department Diego Jordan, City Planner, City of Cincinnati Planning Department Bryan Williams, Supervising Engineer, City of Cincinnati Department of Transportation & Engineering Morgan Kolks, City of Cincinnati Department of Transportation & Engineering



Eric Anderson, Project Manager Noah Pennekamp, Planner Mary McConnell, Civil Engineer Artie Spaw, Architect David Ross, Architect

## **Table of Contents**

Executive	Summary	4
-----------	---------	---

- Design Standards 6
- Design Recommendations and Goals 12
  - Proposed Site Plan and Renderings 14
    - Proposed Road Improvements 20

### **Executive Summary**

Mount Airy Community Redevelopment Enterprise (CURE) has been working to create a consistent, appealing, safe public environment along the Colerain Avenue Corridor that will be impactful for quality of life and property values in Mt. Airy.

As part of this process, Mt. Airy CURE and KZF Design partnered to perform a study for strategic enhancements to the neighborhood's section of Colerain Avenue.

As a gateway neighborhood to three Townships, Mt. Airy is a diverse area with a suburban feel that is very much part of the urban community of the City of Cincinnati With significant landmarks such as Mt. Airy Forest and the iconic, castle-like Mt. Airy Tanks, there are many unique features to this charming neighborhood that can benefit from improving conditions along Colerain Avenue.

#### **Process of the Study**

The Colerain Avenue Corridor Study began with evaluating existing conditions supported by base mapping, crash and traffic data, and driving and walking the Corridor followed by analyzing said existing conditions through a series of maps that combined conditions and feedback from meetings with Mt. Airy CURE.

After meeting with Mt. Airy CURE, recommendations made prioritized safety and consistent design along the Corridor. Some items discussed focused on landscaping, such as street trees and greenspace, and access, such as providing continuous and adequate sidewalks along Colerain Avenue and connecting businesses through new access points while exploring methods to reduce vehicle speed.

After these discussions, the design was

digitally tested and illustrative mapping was developed that would demonstrate how improvements could be implemented.

The design team held two Working Committee Meetings consisting of CURE members and representatives from KZF Design and the City of Cincinnati throughout the duration of this study.

Meetings that occurred during the duration of the Study are included below:

- 07/21/20 Project Kickoff Meeting
- 07/28/20 Existing Conditions Discussion
- 10/01/20 City Planning Meeting
- 12/04/20 Preliminary Recommendations
- 03/10/21 Final Plan & Renderings Review
- 05/20/21 DOTE Review

#### Mt. Airy CURE's Goals

- Relate the Mt. Airy segment of Colerain Avenue to the Colerain Township and Green Township sections
- Look at key Mt. Airy intersections and stretches of road for potential road improvements to improve the walkability, safety, traffic calming, and transit options for Colerain Avenue
- Identify estimated costs that CURE and DOTE could use to apply for grants to implement the proposed changes
- Develop a plan that is feasible and can be collaboratively implemented by CURE and the City of Cincinnati

#### Colerain Avenue Corridor Study's Goals, Strategies, and Design Standards

#### Safety

- Consolidate number of driveways
- Create safe pedestrian spaces
- Provide continuous and accessible sidewalks along Colerain Avenue

#### **Beautification**

- Incorporate gateways and signage
- Install street trees, landscape buffers, and pedestrian-scale lighting
- Create buffer between vehicles and pedestrians

#### Access Management

- Efficient traffic flow throughout the Corridor
- Access improvements and developing service/access roads
- Design bus-stop pull-offs to alleviate congestion along Colerain Avenue

#### Cleanliness

- Reduce visual clutter along the roadway
- Utilize trash receptacles and recycling bins at bus-stops
- Consolidate signage and enforce sign code

#### Redevelopment

Project

- Provide opportunity for catalytic development and redevelopment
- Break up and connect fields of parking
- Update and enhance buildings

#### **Project Implementation**

Implementation of this study will take a coordinated effort between CURE, the City of Cincinnati, Hamilton County, and the businesses and residents in Mt. Airy. This study is an essential step in a multi-year process to create a safe public environment along Colerain Avenue and offer a series of public improvements that will further the growth and development of private investment for decades to come spanning multiple jurisdictions.

The work laid out in this study is broken out in to short- and long-term improvements. Short term improvements should be implemented within three years of adopting this study. A three-year time-frame is critical because these improvements are at the forefront with residents. Long term improvements are much broader and include projects that will need to be scaled based on funding opportunities, will, and capacity.

		Louinatea ooot				
Traffic Analysis: Signal Timing, Midblock Crossing, Unrestricted Parl	king	\$30,000	STP, SCI			
Signage Standards/Guidelines		\$30,000			0	
Mt. Airy NBD Streetscape Improvements:		0001000				
Landscaped Medians, Landscaping, etc.		\$1,500,000	STP, TA,	TID		
Sidewalk Improvements*:		A COURSE OFFICE			0	
*Factored at \$190/LF (\$1M/mile) - 3.1 Miles Studio	ed	\$3,100,000	STP, TID,	CMAQ		
Crosswalk Improvements*:						
*Considered at \$5,000/intersection - 4 Studied		\$20,000	OPWC			
Safety, Median, and Streetscape Engineering Fees Total		\$468,000	FHWA			
		\$4,680,000				
	Ĩ	<b>F</b>	m		N	
Funding Source		Funding Agency	Туре	Award	Min. Match	Categories
Surface Transportation Program OKI Application Deadline - June (Annually)	STP	OKI	Grant	Varies	20%	Roads, Safety, Economic Development
Transportation Alternatives OKI	-	0111	0		000	Bikepaths, Streetscape, Economic
Application Deadline - June (Annually)	TA	OKI	Grant	Varies	20%	Development
Hamilton County TID						Roads, Bridges, Bikepaths, Trails,
Application Deadline - June (Annually)	TID	COUNTY	Grant	Varies	75%	Streetscape, Economic Development
State Capital Improvement Program Dist. 2				\$ SCIP:		
Application Deadline - September (Annually)	SCIP	OPWC	Grant/Loan	\$10,738,100	10%	Roads, Bridges, Safety
Local Transportation Improv. Program Dist. 2				\$ LTIP		
Application Deadline - September (Annually)	LTIP	OPWC	Grant/Loan	\$4,410,000	10%	Safety, Economic Development
Congestion Mitigation and Air Quality Improv.				\$ FEDERAL		
Application Deadline - February (Annually)	CMAQ	FHWA	Grant	\$ 2.499 B		Roads, Transportation

Estimated Cost Possible Funding Sources

## **Design Standards**

*The following design standards were used as strategies and guidelines for development of the conceptual planning within this report.* 

#### **Safety Principles**

#### Continuous and Accessible Sidewalks

Mt. Airy must construct 8' wide (minimum) accessible sidewalks along the entire Colerain Avenue Corridor.

Sidewalks are essential in providing safe facilities to pedestrians, bicyclists, and transit users. Current facilities are adequate along some areas of Colerain Avenue and absent entirely in others.

Additional safety principles that could be considered for traffic calming efforts and pedestrian safety could include, but are not limited to, raised crosswalks, and flashing signage at pedestrian crossings.

There are many segments of roadway along this Corridor that do not have any sidewalks or those that have fallen into disrepair.

At the time this report was published, seven (7) foot wide sidewalks meet ODOT's minimum design standards. Sidewalk benefits include improved safety, mobility, and healthier communities. Inadequate sidewalks can lead to vehiclepedestrian conflicts and accidents. Providing walkways separated from travel lanes could help to prevent up to 88 percent of "walking along roadway crashes," as noted in FHWA's An Analysis of Factors Contributing to "Walking Along Roadway" Crashes: Research Study and Guidelines for Sidewalks and Walkways. By providing facilities that are more comfortable, Mt. Airy can encourage walking, particularly in areas with mixed land uses.

#### High Visibility Crosswalks

Mt. Airy must work with the City of Cincinnati to provide clear and boldly-marked crosswalks at all intersections. Intersection crossings are the places where the potential for conflict is increased. Creating an environment where pedestrians feel safe to cross is critical to the success and overall connectivity of Colerain Avenue. The signalized intersections of Colerain Avenue and W. North Bend Road and Colerain Avenue and Kilby Avenue should have compliant pedestrian crossing signals with countdown beacons and proper crosswalk markings.

#### Buffer Between Vehicles and Pedestrians

Mt. Airy should work with private property owners to encourage landscaping and knee walls to better define the pedestrian "safe zone" along the roadway.



Example of the buffer between vehicles and pedestrians

Many private parking lots along the Corridor encroach on the public right-of-way and/ or sidewalks, creating an unpleasant environment for pedestrians and bicyclists. With little or no distinction between private property and the sidewalk, and sidewalk and the roadway, there is a prominent safety issue for pedestrians, as well as a cramped and chaotic feeling to the Corridor.

Landscape buffers between sidewalk and parking lots must be created, where applicable, as many areas have the sidewalk directly abutting the parking areas which creates safety issues. By constructing wider sidewalks, redefining continuous curb cuts, and "right-sizing" existing driveways, Mt. Airy can calm traffic and provide safer pedestrian spaces.

ODOT must replace missing or inadequate curbs throughout the Corridor. In many areas along the Corridor, curbs are 1" to 2" in height where they exist, and many areas have no curbs to adequately protect pedestrians from vehicular traffic.

#### Access Roads at Rear of Properties

Mt. Airy must work with the City of Cincinnati, as well as individual property owners, to develop service and access roads at the rear of properties.

As indicated on the Proposed Site Plan maps, there are opportunities to create crossaccess between properties along Colerain Avenue. Service/access roads can be public or private in ownership and allow access to properties from side streets at the rear of the property. Service/access roads make it safer to access signals, and when accompanied with consolidated signage, make finding businesses easier.

#### Cross-Access Between Parking Lots

Mt. Airy must work with property owners to reduce barriers between parcels and connect abutting parking lots.

Cross-access points connect adjacent parcels, allowing circulation between parking lots and relieving traffic on Colerain Avenue. Parking lot connections make it easier for drivers to move from one business to another without having to enter Colerain Avenue.



Creating cross-access between parking lots and providing access to service roads at the rear of businesses/properties.

Cross-access between parking lots can also make it easier for drivers to access nearby signals, providing safe options for turning onto Colerain Avenue. A right-turn only situation exists with most driveways, and increasing cross-access options/locations can relieve current traffic.

#### Street Connectivity

#### Mt. Airy must plan for future connections between existing properties and roadways and future developments.

Street network connectivity can help reduce the volume of traffic and traffic delays on Colerain Avenue. Street network connectivity is achieved by providing connections within individual developments, between developments, and having a well-planned collector road network to complement the existing roadway network.

#### Shared Parking Lots

# Mt. Airy must encourage the development of shared parking, allowing multiple businesses to utilize a single lot.

Shared parking allows for more efficient use of parking facilities. Parking can be shared among different buildings and facilities in an area to take advantage of different peak periods. For example, an office complex can efficiently share parking facilities with a restaurant or theaters, since offices require maximum parking during weekdays, while restaurants and theaters require maximum parking during evenings and weekends. As

## Design Standards Continued

a result, the total amount of parking can be reduced 40-60% compared with standard off-street parking requirements for each destination. Shared parking facilities allow for additional "greenspace" throughout the corridor, create new opportunities for development, and increase development density throughout the Corridor.

Many private parking lots along the Corridor encroach on the public right-of-way and/or sidewalks, creating an unpleasant business district.

#### **Beautification**

#### Streetscape/Landscaping Buffer Zone

Mt. Airy should consider zoning/land use updates to require a streetscape/landscape buffer zone outside of the City of Cincinnati's right of way that is solely dedicated to lighting and landscape improvements.



Example of Streetscape improvements within the buffer zone

To create a consistent aesthetic, more appealing streetscape experience, and beautify the corridor, Mt. Airy should collaborate with the City of Cincinnati to develop a legislative mechanism to encourage landscaping, gateway, signage, and lighting improvements between the sidewalk and parking areas/buildings that face Colerain Avenue. Since the City of Cincinnati's right-of-way is dedicated to roadway, sidewalks and other infrastructure, Mt. Airy should look to establish a formal streetscape/landscape buffer zone area. This area will be dedicated to the streetscape improvements laid out in this study.

#### *Streetscape, Landscape, and Aesthetic Improvements* **Street Trees**:

#### Mt. Airy should encourage street trees spaced a maximum of 30' on center, located between the sidewalk and parking areas/buildings.

Street trees should be utilized to create a continuous "green" element throughout the Corridor. Trees can make the pedestrian environment more appealing by defining the boundaries between the road and pedestrian areas, screening parking lots and utility poles, encouraging more appropriate traffic speeds, and creating visual "walls" that frame streets. Street trees also allow features, that should be dominant, to be seen, such as traffic, regulatory, and business signage. Tree locations should take into consideration overhead utilities.

For areas of concentrated development or catalytic development projects, Mt. Airy should implement concentrated street tree elements in 1,500 linear foot increments, where trees are spaces 10' to 20' on center.

#### Site Landscaping:

## Mt. Airy should encourage additional site landscaping on private property.

Updating zoning regulations to require additional site landscaping will help soften

the harsh aesthetics and sharp lines of concrete and asphalt throughout the Corridor. Specific site landscaping improvements include:

- Additional landscaping between the sidewalk and parking areas/buildings
- Tree lines perpendicular to Colerain Avenue along property lines
- Landscaped islands in parking lots
- Evergreen screening of buildings
- Tree-lined private drives

#### **Bus Stops**:

# Mt. Airy and SORTA/Metro should work to improve the design of bus stops to improve aesthetics.

Transit organizations have been moving toward transit "hubs" that offer amenities and design improvements to make the transit experience more appealing. Hubs can include custom shelters highlighting Mt. Airy community icons, plazas, lighting/vertical elements for pedestrian and vehicular identification, stop markers, kiosks featuring routes and neighborhood information and ticketing vending machine technology for convenient bus pass purchases.

#### **Pedestrian-Scale Lighting:**

Implementation of pedestrian-scale lighting spaced a maximum of 60' on center located between the sidewalk and parking areas/ buildings throughout the corridor.



Visionaire Lighting New Orleans II High-Top Lighting which is being incorporated along the Colerain Avenue Corridor

Pedestrian-scale lighting should continue to be installed in the streetscape/landscape buffer zone. For areas of concentrated development or catalytic development projects, concentrated lighting lights are recommended spaced 40' on center.

#### **Gateways and Signage**

Mt. Airy should implement strategic gateway elements to create a more consistent look, enhance wayfinding and establish a visual identity for the corridor.

A hierarchy of gateway elements is recommended, adding walls and signage using materials that utilize Mt. Airy's monument signage. Color could be coordinated to ease in wayfinding and should be implemented in the form of banners on light poles, color of lettering on gateway elements and color of LED lighting in towers.

Gateway elements should follow a hierarchy, with the largest elements focused on neighborhood boundaries, then key intersections throughout the corridor, with smaller intersection improvements at all other locations.

#### Neighborhood Gateways

Improvements occur at intersection corners within the right-of-way and include 6' high walls, 8' to 12' high internally-illuminated towers and 2' to 3' high knee walls, with landscaping and signage identifying the two entries into Mt. Airy.



Newly installed Neighborhood Gateway monument sign located at the corner of W. North Bend Road and Colerain Avenue

## Design Standards Continued

#### **Hardscape Palette**

To soften the harshness of the existing streetscape along Colerain Avenue, streetscape features such as street trees, planters, benches, pedestrian lighting, and others should be implemented into the Corridor. The goal is to introduce more natural materials such as wood, stone, and light colors, in addition to screening landscaping and walls along Colerain Avenue.

Below are several examples of collector strip materials and other various hardscape elements such as stone screening walls, planters and bus stop benches.



Collector Strip Material (Example 1)



Collector Strip Material (Example 2)



Collector Strip Material (Example 3)



Trash Receptacles



Black and Metal Bus Stop Benches



Pedestrian Lighting



Black Intersection Mast Arms



Landscape Planters at Corners

THIS PAGE INTENTIONALLY LEFT BLANK.

#### **Design Recommendations and Goals**

#### **Mt. Airy CURE's Mission**

- Relate the Mt. Airy segment of Colerain Avenue to the Colerain Township and Green Township sections
- Look at key Mt. Airy intersections and stretches of road for potential road improvements to improve the walkability, safety, traffic calming, and transit options for Colerain Avenue.
- Identify estimated costs that CURE and DOTE could use to apply for grants to implement the proposed changes
- Develop a plan that is feasible and can be collaboratively implemented by CURE and the City of Cincinnati

#### Recommendations

- Construct new 8' minimum sidewalks with 2' collector strip, curbs, and rebuild driveways along both sides of Colerain Avenue
- Incorporate street trees along the Corridor where possible
- Buffer areas between street sidewalk and parking lots
- Utilize service/access roads
- Enforce uniform signage and consolidation
- Implement pedestrian-scale lighting along the Corridor

#### *Colerain Avenue from Virginia Avenue to Highforest Lane:*

- Where possible, widen sidewalks to a minimum of 8' to meet current standards
- Explore options of reducing lane widths from 12' and 11' lanes, to a 10' inside lane and 11' outside lane with a possible 3-4' striped median with a center line rumble strips incorporated
- Study the possibility of extending traffic calming measures, such as medians

#### *Colerain Avenue from Highforest Lane to Blue Spruce Road:*

 Where possible, widen sidewalks to a minimum of 8' to meet current standards

#### *Colerain Avenue from Blue Spruce Road to W. North Bend Road:*

- Where possible, widen sidewalks to a minimum of 8' to meet current standards
- Construct a grass median at Bahama Terrace
- Explore options of adding a climbing bike lane and possible center median along this portion of Colerain Avenue
- Explore options of reducing speed limit to 25 MPH and introduce speed limit pavement striping

#### *Colerain Avenue from W. North Bend Road to Kirby Avenue:*

- Repair and construct new sidewalks along both sides of Colerain Avenue to meet current standards
- Incorporate grass medians with street trees in targeted areas along the Corridor
- Incorporate street trees and bike racks as part of a streetscape project
- Construct curb bump outs and introduce striped crosswalks to improve pedestrian safety
- Introduce painted sharrows for bikers
- Explore options of acquiring Thorntons Gas Station and developing a Mt. Airy Square
- Coordinate with the City to study a possible signal mid-block and raised crosswalk
- Study options of converting rush-hour restricted outside lanes into 24-hour parking, narrowing this section to one lane both Northbound and Southbound

#### *Colerain Avenue from Kirby Avenue to Kipling Avenue:*

Where possible, widen sidewalks to a minimum of 8' to meet current standards



Current sidewalk conditions between Hawaiian Terrace and Shepherd Creek Road along Colerain Avenue



Current sidewalk conditions between Virginia Avenue and Highforest Lane along Colerain Avenue



Current road conditions of Colerain Avenue through the Mt. Airy Neighborhood Business District



Current sidewalk conditions in the Mt. Airy NBD in the 5500 Block of Colerain Avenue

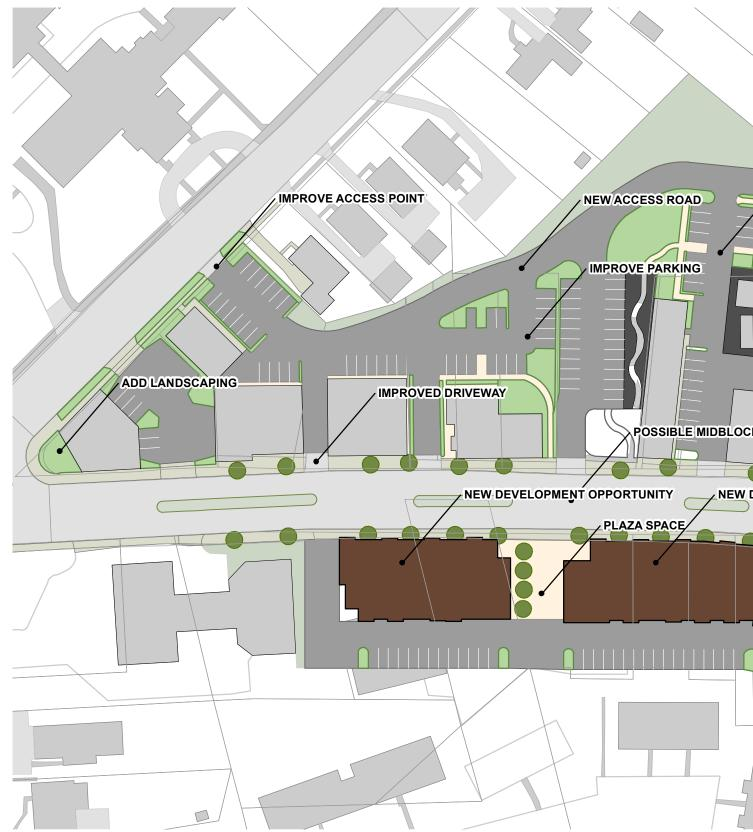


Additional redevelopment opportunity in the 5500 Block of Colerain Avenue



Redevelopment opportunity at the corner of W. North Bend and Colerain Avenue (5400 Block)

Renderings are for illustrative purposes only and are intended to convey a concept and vision. They are for guidance only and may alter as design and engineering work progresses. They do not represent a true and accurate depiction of a final design.



NOT FOR CONSTRUCTION



Renderings are for illustrative purposes only and are intended to convey a concept and vision. They are for guidance only and may alter as design and engineering work progresses. They do not represent a true and accurate depiction of a final design.



#### **Conceptual Development Information\*:**

- 17,000 Square Feet of Potential Commercial Space, Underground Parking located on site
- 51 Total Units 27 One-Bedroom / 24 Two-Bedroom Units

\*Square footage and unit counts are approximations and are derived from conceptual renderings. They do not represent a true and accurate depiction of a final design.





Southeast Intersection of W. North Bend Road and Colerain Avenue

Renderings are for illustrative purposes only and are intended to convey a concept and vision. They are for guidance only and may alter as design and engineering work progresses. They do not represent a true and accurate depiction of a final design.



#### **Conceptual Development Information\*:**

- 22,000 Square Feet of Potential Commercial Space, Underground Parking located on site
- 60 Total Units 36 One-Bedroom / 24 Two-Bedroom Units

\*Square footage and unit counts are approximations and are derived from conceptual renderings. They do not represent a true and accurate depiction of a final design.

NOT FOR CONSTRUCTION



#### 5500-5549 Block of Colerain Avenue

#### **Proposed Road Improvements**



 Restricted Lane
 Landscape

 Sidewalk
 Driving Lanes
 Landscape

 min. 8'
 12'
 11'
 11'

 Landscape w/
 Explore Options
 Center-Tu

 Street Trees
 to Reduce Widths
 Still P


 2'
 2'
 11'




#### NOT DRAWN TO SCALE



#### *Rush-Hour Restricted Lane*





#### Typical Section of Colerain Avenue in Mt. Airy

#### **Contact Us:**

Mount Airy Community Urban Redevelopment Enterprise (CURE) 2563 W. North Bend Road Cincinnati, Ohio 45239 Phone: 513-437-2873 mtairycure@gmail.com



www.mtairycure.com

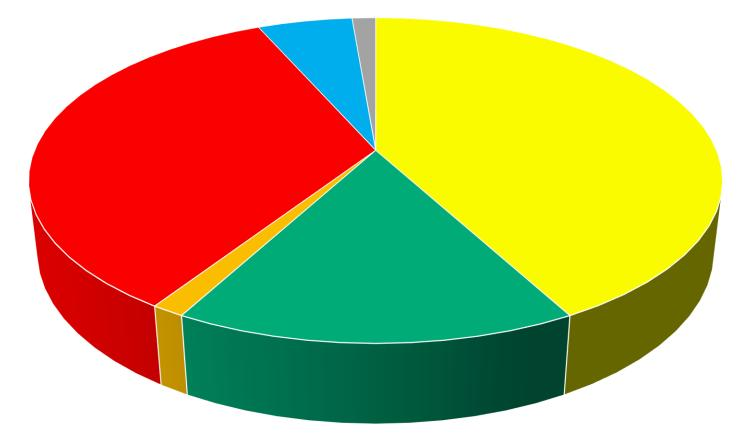
# MOUNT AIRY SCHOOL: SURVEY RESULTS



### **SURVEYS COLLECTED:**

# 

### **CONNECTION TO MT. AIRY**

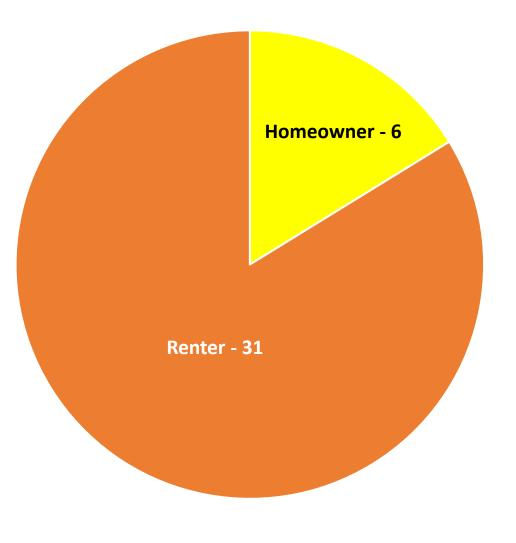


- I live in Mt. Airy (32)
- I live in and own property in Mt. Airy (1)
- I work in and visit Mt. Airy (4)

- I visit Mt. Airy (12)
- I work in Mt. Airy (26)
- I live in North College Hill (1)



#### **HOUSING STATUS**





## I CHOOSE MT. AIRY BECAUSE:

- "It is quiet and everything that my family needs is within a 5-10 minute distance from our home."
- "I have family here."
- "Very peaceful place to raise my children."
- "Mt. Airy Elementary CLC and Mt. Airy Forest."
- "The surrounding businesses & restaurants and how close it is to other neighborhoods."
- "Very clean neighborhood, good stores available."
- "I believe the community has a lot to offer if provided enough support and resources."

- "I love where I live. Its quiet, close to everything and just perfect."
- "I live in Bahama most unsafe place to live."
- "School."
- "It was the perfect community when we were looking for a house."
- "We have a great school family!"
- "Love the school! One of the best schools I have ever worked at. Love hiking in Mt. Airy Forest."
- "I have lived in Mt. Airy in the past and still attend church here."

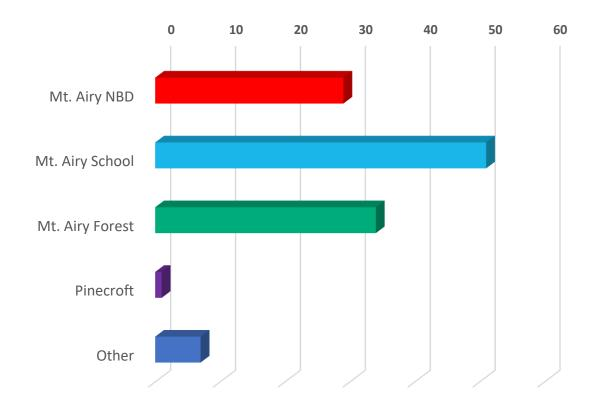


#### **LEVELS OF SATISFACTION**





### **PLACES VISITED**



"Impact Worship Center Church"

"Friends and family members houses"

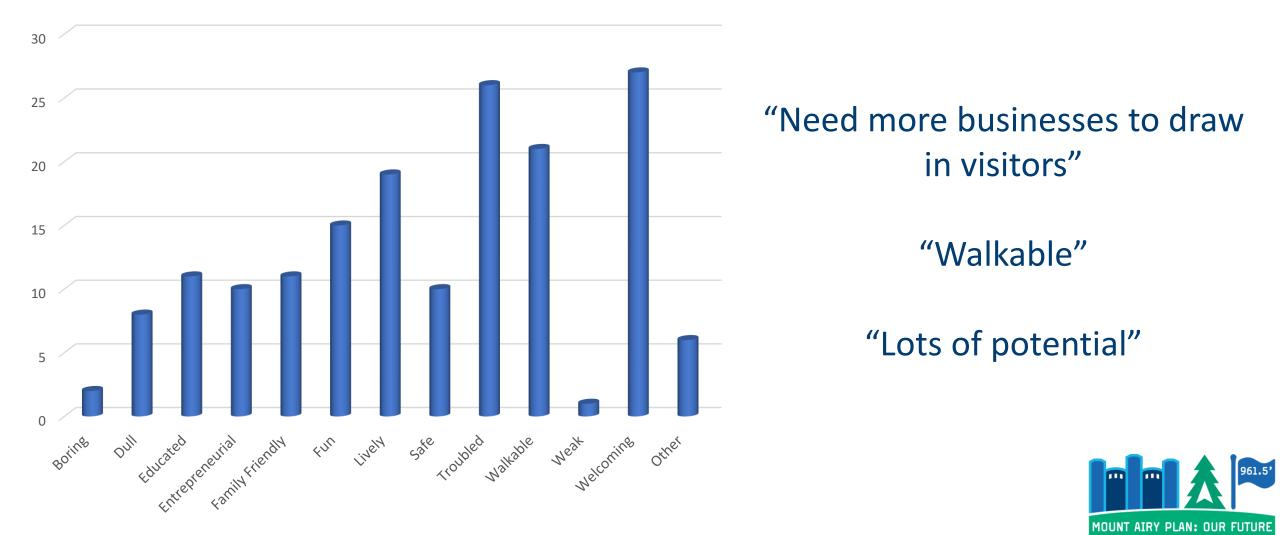
"Grandparents live here"

"Apartments"

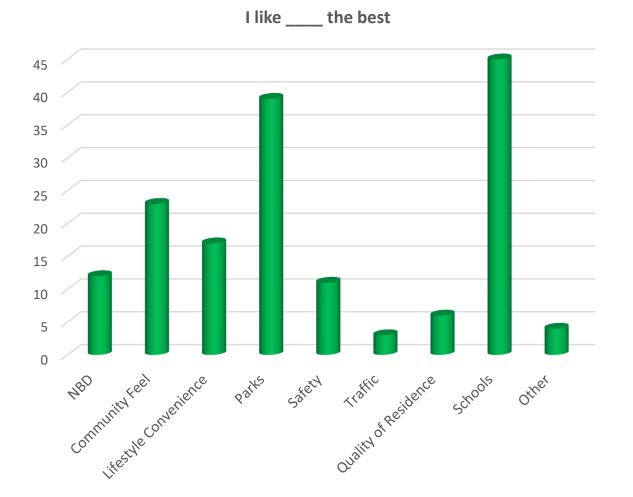
"Family"

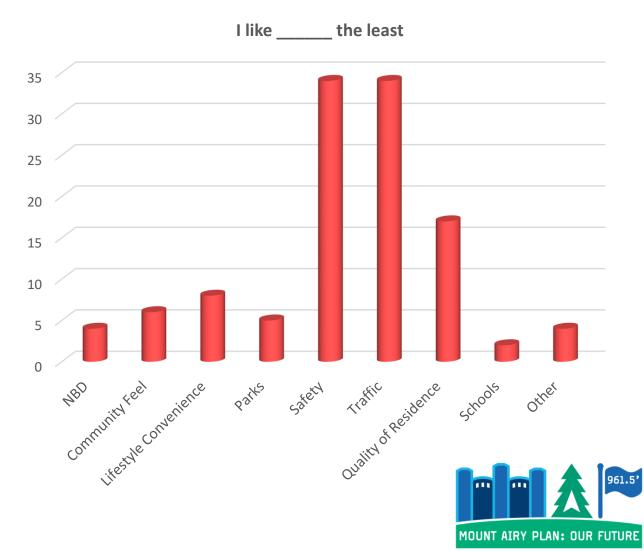


#### I WOULD DESCRIBE MT. AIRY AS:



### **LIKES AND DISLIKES**





## **OPPORTUNITIES**

- "Better housing. Grocery stores. Coffee place. Many more."
- "Family-friendly businesses."
- "Making low-income housing safer."
- "Need a grocery store."
- "Improve traffic (speeding) and crime."
- "Hawaiian and Bahama Terrace need more attention, beautification, more than one entrance in and out."

- "Business District (NBD) plenty of street visibility"
- "Heavy traffic on Colerain is crazy. Need more crosswalks for teens crossing the street during school hours."
- "Mt. Airy CLC as hub for community. More resources can be provided to entire neighborhood community"





# MOUNT AIRY PLAN: OUR FUTURE

#### BUSINESS DISTRICT

#### ASSETS

- Plenty of street visibility
- Some great restaurants that need more publicity



### NEEDED IMPROVEMENTS

- Loitering at Thornton's and Speedway
- Block off cut-through from apartments to NBD on east side
- Nothing to do besides getting gas, I didn't know there was a business district
  - No real anchor in NBD
- Lack of diversity in businesses
- Opportunities for minority owned businesses
- Feels unsafe crime and speeding on Colerain Avenue
  - Sidewalks too close to street or missing completely kids walking next to speeding cars
  - Hard to cross the street as a pedestrian
- North Bend/Colerain Intersection is unsafe
  - Turning left out of Thornton's is dangerous
- Too much litter



### OPPORTUNITIES

- The Colerain/Northbend intersection needs to be a gateway
- Engage Speedway/Thornton's to become a part of the community
- Impact Worship Center and Little Flower have large parking lots that could be used for events
- Create a bypass around business district, like Montgomery
  - Mt. Airy Square
- Tear down business district and start over
- Streetscape improvements and landscaping
  - Widen sidewalks/make sure they connect, better crosswalks
- Attract a wider variety of businesses (grocery store, sit-down/quick service restaurants, coffee shop, hardware store, brewery/taproom, deli/bakery, arts and crafts, dry cleaner game room, etc.) and employ Mt. Airy residents
- Rooftop gardens in business district
- Restaurant district need more publicity



### OPPORTUNITY SITES

- Mt. Airy Square
  - Creating a roundabout or square at the intersection of Colerain and Northbend was brought up to help calm traffic
- Little Flower Church and School
  - The campus is ~15 acres just north of the business district. While ideally Little Flower will stay, there needs to be a redevelopment plan in place if they decide to leave Mt. Airy







# MOUNT AIRY PLAN: OUR FUTURE

#### HOUSING & NEIGHBORHOOD

#### ASSETS

- High quality affordable housing stock
- Central location close to everything
- Friendly and diverse
- Mt. Airy School
- Religious institutions



### NEEDED IMPROVEMENTS

#### • Hawaiian Terrace and Bahama Terrace

- Unsafe for kids/students, playground equipment is broken, poor living conditions, cut off from rest of neighborhood
  - Bus routes pick up at Colerain over a mile from some apartments
- Poor living conditions at Shady Mist Apartments
- Absentee landlords
- Need a way for people without a car to obtain fresh food (grocery store)
- Vacant commercial properties in proximity to Mt. Airy
  - Kroger area in Green Township



### OPPORTUNITIES

- Hawaiian and Bahama Terrace
  - Could be redeveloped into mixed-income community with different types of housing
- Getting more residents involved with Mt. Airy Town Council
  - Partner with churches
- Working together with surrounding neighborhoods/jurisdictions
- Have Business Association meetings before CURE to get more people involved
- Community housing for the elderly
- Need for more neighborhood services
  - Job center, health clinic, youth center



### OPPORTUNITY SITES

- Acadia Excess Land
  - Could be an outdoor theatre or drive-in, a park/walking loop that connects to Pinecroft, something to attract people
- Hawaiian and Bahama
  - Could be redeveloped into a mixed-income area with different types of housing
- Lot adjacent to Raeburn
  - Donate to Hillside Trust park, trails to avoid walking next to Colerain Avenue





# MOUNT AIRY PLAN: OUR FUTURE

#### RECREATION

#### ASSETS

- Mt. Airy Forest
  - Arboretum
- Pinecroft at Crosley Estate
- Water Tower
- Shepherd Recreation Area
- Mt. Airy Park
- Tanglewood



### NEEDED IMPROVEMENTS

- Too few cultural events/activities
- No community pool, recreation center or sports complex
- Community needs a third space to go besides home and work
- Shepherd Recreation Area underutilized
- More events at schools and churches for kids
- Very few activities for young people
- Mt. Airy Forest
  - Crime/sexual activity in forest
  - Lots near Putz's are small, fill up quickly
  - Not enough programming/marketing
  - Poor access for walkers and bikers



### OPPORTUNITIES

- Pinecroft Estate
- Excess land on Acadia site
  - Outdoor theatre/drive in
  - Park, walking trail loop tie in to Pinecroft Estate
- Shepherd Recreation area need more activities for children and youth
  - Winter park, flag football leagues, splash pad, more active space
- Mt. Airy Forest
  - More mountain bike trails
  - Focus on safety, litter reduction, and increase investment
  - Not properly advertised
  - Find a way for young people to work with nature (paying jobs)
  - Walking groups, disc golf leagues, beer garden, amphitheater, marketing
  - Large events have been successful drive-thru circus sold out
  - Arboretum



### OPPORTUNITY SITES

- Shepherd Recreation Area
  - This area below the water towers is a tremendous opportunity for a large recreation space to connect the business district to the neighborhood



- Mt. Airy Forest
  - The Park Board is going through a process for updates to the Forest Master Plan





# MOUNT AIRY PLAN: OUR FUTURE

#### SAFETY

#### ASSETS

- Safety is improving in Mt. Airy the last few years
- Several institutions that can create programming to give young people something to do



### NEEDED IMPROVEMENTS

- Loitering at gas stations (Thornton's and Speedway)
- Drugs, crime, violence
- Police
  - More presence in business district
  - Better community/police relations especially in high crime areas
- Some areas are safe, some areas aren't
  - Little Flower neighborhood
- Cleanliness and upkeep
- Families don't know each other in some areas



### OPPORTUNITIES

- Business owners pooling resources for more cameras in the business district
- Few activities for young people places to work or play
- Programs for youth and children apprenticeships, after school programs
  - More activities from institutions (churches, school, etc.)
- Neighborhood watch groups/Citizens on Patrol





# MOUNT AIRY PLAN: OUR FUTURE

#### TRANSPORTATION

#### ASSETS

- Easy access to downtown/highways
- Proximity to bus lines



### NEEDED IMPROVEMENTS

#### • Traffic on Colerain Avenue

- Business district
- Speeding/accidents on the curve going down the hill to Northside
- Sidewalks too close to street, missing or in poor condition
  - Business district, Kirby/North Bend triangle (redesign), Kipling and North Bend
    - Hard for students to walk to school, catch a bus
- Hard to get out of Kiplington neighborhood
- Traffic on North Bend Road
  - Accidents, hard to turn left onto Colerain Avenue
- Students in Hawaiian and Bahama have to walk up to a mile to catch a school bus
  - Bus only picks up on Colerain Avenue



### OPPORTUNITIES

- 24-hour street parking in business district
- Safer crosswalks
  - Signage, striping
- Widen sidewalks, add trees and grass
- Targeted traffic enforcement
- Traffic calming measures on Colerain Avenue and North Bend Road
  - Roundabout, Mt. Airy Square
- Enhancing the sidewalk/trail network to connect the business district with Mt. Airy Forest, neighborhoods and other amenities

