



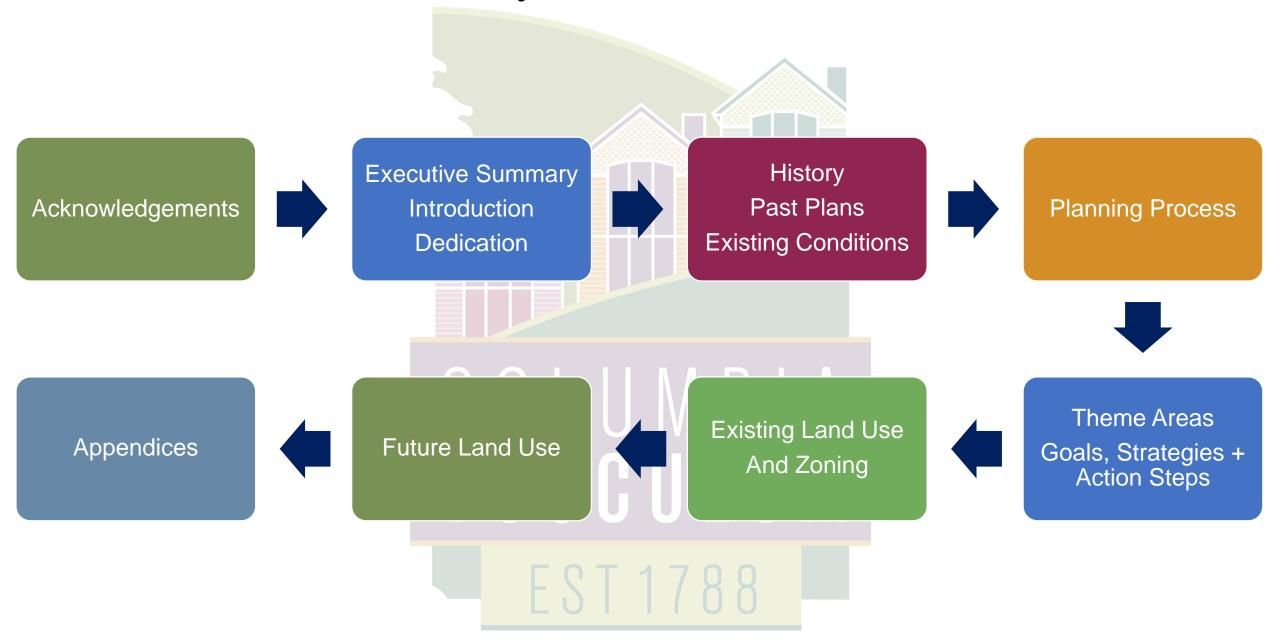


# **Approval Process**

- Columbia Tusculum Community Council
  - Approved by CTCC in November of 2022
- Interdepartmental Meeting
  - April 26, 2023
- City Planning Commission Meeting
  - May 5, 2023
- Equitable Growth and Housing Committee
  - Today ☺
- City Council



## Do You Live CT? - Document Layout







## **DEDICATION**

Do You Live CT? is dedicated to former City of Cincinnati employee, colleague, and friend, Jared Ellis.

Jared was with Columbia Tusculum at the very start of the neighborhood plan process, and helped step up the success of this neighborhood plan. Humorous, passionate, kind, and dedicated are just a few of the million words to describe Jared. He was a hard-working and proud city planner and all the community members loved working with Jared. He was a prime example of the perfect public servant.

This plan will continue to carry Jared's spirit forward.



### **BUSINESS**

CT strives to preserve and grow its strong collection of local businesses through emphasizing business diversity, walkability, and accessibility to Cincinnati's greatest playground while honoring our colorful heritage as Cincinnati's oldest community.



#### TRANSPORTATION & CONNECTIONS

Increasing safety and efficiency to promote a vibrant and diverse neighborhood for residents and visitors by implementing pedestrian safety, traffic calming, and beautification. Thereby creating connectivity within a balanced network of transportation and recreation options including enhanced roads, walkways, and trails.



## **HOUSING & DEVELOPMENT**

CT is a community embracing its historic roots and is inclusive to all incomes and backgrounds. We strive to maximize the 15-minute community model with an emphasis on walkability and accessibility, integrate business assets and housing in a safe and "green" way, and grow with a diverse range of structure types, sizes, costs, and uses.



#### PUBLIC SPACE & COMMUNITY

Building on our history, CT is committed to developing and preserving a safe, walkable neighborhood filled with charm and areas for recreation and community engagement.



## BUSINESS

CT strives to preserve and grow its strong collection of local businesses through emphasizing business diversity, walkability, and accessibility to Cincinnati's greatest playground while honoring our colorful heritage as Cincinnati's oldest community.

- Increase business density
- Invest in multi-modal connection between businesses and community members/visitors
- Focus our community on local business programs and certifications
- Encourage and promote affordability options





## BUSINESS

CT strives to preserve and grow its strong collection of local businesses through emphasizing business diversity, walkability, and accessibility to Cincinnati's greatest playground while honoring our colorful heritage as Cincinnati's oldest community.

- Fill empty storefronts and prioritize filling of empty lots
- Encourage a mix of developments
- Establish and promote clear incentives for redevelopment
- Capitalize on proximity to bike trails
- Emphasize the importance of Business Enterprises
- Support creative options in order to attract new businesses, restaurants, and local entrepreneurial efforts





## TRANSPORTATION & CONNECTIONS

Increasing safety and efficiency to promote a vibrant and diverse neighborhood for residents and visitors by implementing pedestrian safety, traffic calming, and beautification. Thereby creating connectivity within a balanced network of transportation and recreation options including enhanced roads, walkways, and trails.

- Capitalize on regional bicycle connections
- Promote pedestrian safety & connectivity throughout the neighborhood
- Promote access to quality transportation alternatives and options
- Maintain and enhance community character while expanding transportation infrastructure



## TRANSPORTATION & CONNECTIONS

Increasing safety and efficiency to promote a vibrant and diverse neighborhood for residents and visitors by implementing pedestrian safety, traffic calming, and beautification. Thereby creating connectivity within a balanced network of transportation and recreation options including enhanced roads, walkways, and trails.

- Promote completion of trails in the CT vicinity
- Develop & maintain accessible, well-lit entrances to trail network
- Partner with DOTE to identify best practices and locations for traffic calming, focusing on pedestrian safety along Columbia Parkway between Tusculum Avenue and Delta Avenue (in the Neighborhood Business District)
- Prioritize sidewalk safety and maintenance
- Expand place-making and wayfinding opportunities to complement existing urban design



#### HOUSING & DEVELOPMENT

CT is a community embracing its historic roots and is inclusive to all incomes and backgrounds. We strive to maximize the 15-minute community model with an emphasis on walkability and accessibility, integrate business assets and housing in a safe and "green" way, and grow with a diverse range of structure types, sizes, costs, and uses.

- Embrace and promote density in the neighborhood
- Continue embracing Columbia Tusculum's historic roots while welcoming all backgrounds and incomes





### HOUSING & DEVELOPMENT

CT is a community embracing its historic roots and is inclusive to all incomes and backgrounds. We strive to maximize the 15-minute community model with an emphasis on walkability and accessibility, integrate business assets and housing in a safe and "green" way, and grow with a diverse range of structure types, sizes, costs, and uses.

- Provide and increase a full spectrum of housing options and price points
  - Focus on not just single-family, but also 2-,3-, 4-family and multi-family developments
- Use the existing development momentum to further spur development activity
  - Continue educating residents and promoting progressive trends: Transit-oriented developments (TODs), microneighborhoods, and placemaking
- Support future inclusion of Accessory Dwelling Units (ADUs)



#### PUBLIC SPACE & COMMUNITY

Building on our history, CT is committed to developing and preserving a safe, walkable neighborhood filled with charm and areas for recreation and community engagement.

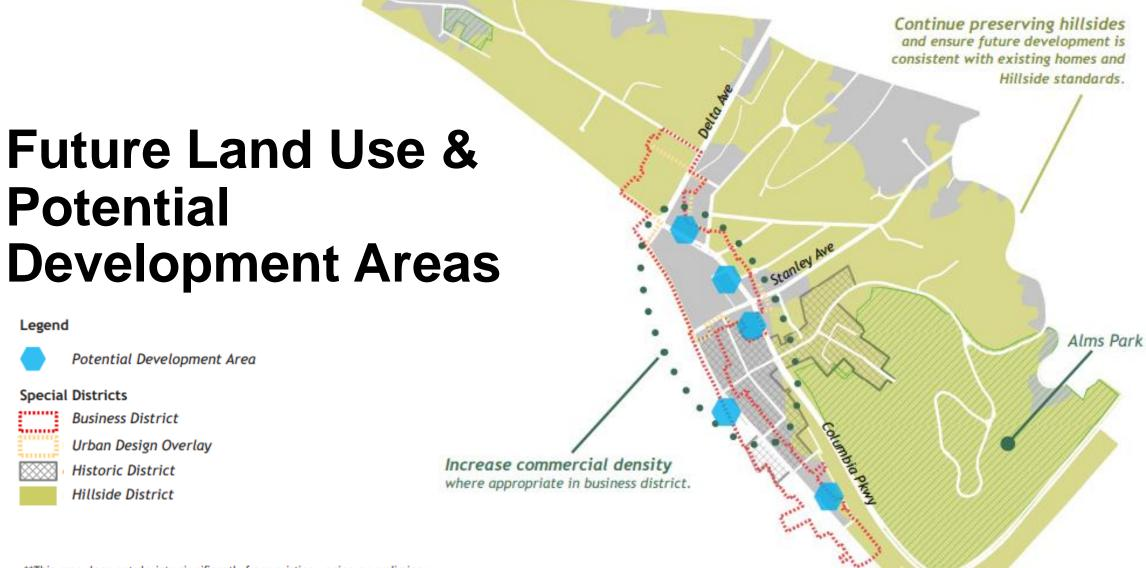
- Foster relationships within the community
- Celebrate CT's historic charm
- Ensure complete, safe connections within the neighborhood





- Continue building relationships
- Continue ongoing maintenance of existing historic buildings and aesthetic detail
- Ensure continuity and access of sidewalks for a more accessible/walkable neighborhood





<sup>\*\*</sup>This map does not deviate significantly from existing zoning or preliminary land development code updates but should be used to guide potential zoning changes and redevelopment, and to encourage a land use planning process that emphasizes community input.

# **Implementation**

## HOUSING & DEVELOPMENT THEME AREA

Goal	Strategy	Action Step	Priority Low, Medium, High	Time Frame Short, Medium, Long	Partners/ Resources
Embrace and promote density in the neighborhood	Provide and increase a full spectrum of housing options and price points	Focus on not just single- family, but also two-family, four-family, and multi- family developments	High	Ongoing	DCPE, DCED, City Departments
	Use the existing development momentum to further spur development activity	Ramp up housing production to catch-up with other regions	Medium	Ongoing	Developers, DCED
		Continue educating residents and promoting progressive trends that correlate with City- and Region-wide goals such as Transit-Oriented Development (TODs), Microneighborhoods, and Placemaking	High	Ongoing	City Departments
	Review existing guidelines and codes to identify potential adjustments	Support the future inclusion of Accessory Dwelling Units (ADUs) into the Cincinnati Zoning Code	High	Ongoing	DCED, DCPE, City Council
		Review the existing conservation guidelines and consider potential changes	Low	2-3 Years	City Departmnts

### **BUSINESS THEME AREA**

Goal	Strategy	Action Step	Priority Low, Medium, High	Time Frame Short, Medium, Long	Partners/ Resources
		Identify anchor businesses and create a map to share with business owners and community members	Medium	3-6 Months	DCED, DCPE, Business Owners, CTCC
		Identify property owners and find out why lots or property is open	Medium	3-6 Months	Hamilton County, DCED, DCPE, Realtors
Increase Business Density	Fill Empty Storefronts and prioritize filling of empty lots	Conduct exercises and participatory mechanisms where residents and stakeholders can provide input on priority reinvestment areas	Medium	Ongoing	Business Owners, Residents
		Continue to work with business owners, developers, real estate agencies to enhance and maintain relationships for the good of Columbia Tusculum	High	Ongoing	Business Owners, Residents, Realtors, CTCC
	Encourage a mix of developments within the neighborhood	Analyze existing areas within the neighborhood where multi-use development can occur and where it is appropriate with the permitted land use	High	3-6 Months	DCPE, DCED
		Incentivize energy efficient developments	High	Ongoing	Developers, OES



Connect With City Planning and Engagement: 🕈 🍑



City Planning and Engagement / Neighborhood Plans / Ongoing Neighborhood Planning Processes / Do You Live CT? | Columbia Tusculum

#### CITY PLANNING AND ENGAGEMENT MENU

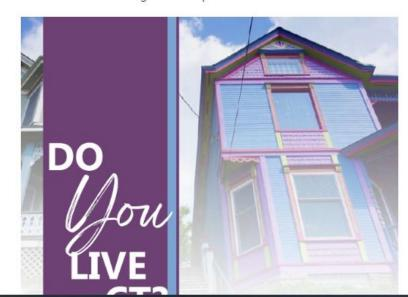
About City Planning and Engagement	~
City Planning and Engagement Caler	ıdar
City Planning Commission	
Community Engagement Meetings	~
Maps, Data, and Resources	
Neighborhood Plans	^
Approved Plans	
Ongoing Neighborhood Planning Processes	
Plan Cincinnati	~
Planning Projects and Studies	V
Subdivisions and Lot Splits	
Historic Conservation	~
Zoning Administration	
News	
Contact Us	

#### Do You Live CT? | Columbia Tusculum

#### Status Spotlight

The Columbia Tusculum community is finished the goals, strategies and action steps for each of the four theme areas in the Do You Live CT? Neighborhood Plan.

Click here or the image below to read the draft neighborhood plan!



### Columbia Tusculum Neighborhood Planning Process

**Transportation & Connections** 

Business

Housing & Development

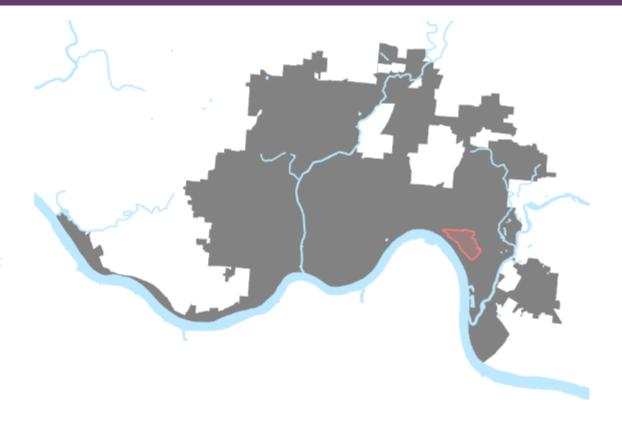
Public Space & Community



The City Planning and Engagement Department of Cincinnati is in the process of developing a new neighborhood plan for Columbia Tusculum, titled *Do You Live CT?* The neighborhood is past due for an updated neighborhood plan, as the last plan for the area was produced in 1999 through the *Columbia Tusculum Design Plan Phase 2.* The creation of a neighborhood plan can be an exciting opportunity for community members to develop the future that they want to see for their community, and the success of the plan will depend on support from these same community members.

This website is meant to serve as a tool for Columbia Tusculum residents and stakeholders to learn more about the planning process as well as provide input on the plan itself. Residents will find resources to better understand the process, how it will benefit their community, and how they can ensure that their voice is heard throughout the process. The details of which are outlined below.

The plan itself is separated into four distinct themes that will guide future planning efforts in the community. These themes are centered around





#### **Columbia Tusculum Neighborhood Planning Process**

Transportation & Connections

Business

Housing & Development

Public Space & Community



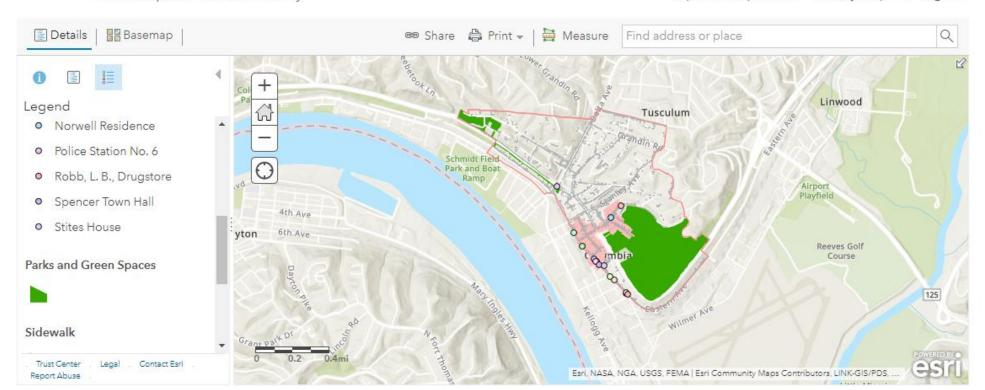
#### Do You Live CT? Community Feedback Survey

The purpose of this survey is to gather feedback from community members and stakeholders of the Columbia Tusculum neighborhood on their thoughts related to the neighborhood plan currently being developed.

Take Survey

ArcGIS ♥ Public Space & Community

Open in Map Viewer Modify Map & Sign In



# Consistency with Plan Cincinnati (2012)

#### **Compete** | Be the pivotal economic force of the region.

Goal to "Foster a climate conducive to growth, investment, stability, and opportunity" (p. 102) and the Strategy to "Pursue new growth and business recruitment efforts in target industries" (p. 108). This plan is additionally consistent with the Goal to "Become nationally and internationally recognized as a vibrant and unique city" (p. 121) through the Strategy to "Promote Cincinnati's lifestyle" (p. 122).

As it states in Plan Cincinnati, "Cincinnati is a special place...our distinctive housing, unique and walkable neighborhoods...Cincinnati can begin to grow into a large city while maintaining the benefits of a smaller community" (p. 122).

#### **Connect** | *Bring people and places together.*

Goal to "develop an efficient multi-modal transportation system that supports neighborhood vitality" (p. 129) and the Strategy to "support regional and intercity transportation initiatives" (p. 144).

#### **Live** | Strengthen our magnetic City with energized people.

Goals to "build a robust public life" (p. 149) and "create a more liveable community" (p. 156) and the Strategies to "develop and maintain inviting and engaging public spaces to encourage social interaction between different types of people" (p. 150), to "become more walkable" (p. 157), to "support and stabilize our neighborhoods" (p. 160).

#### **Sustain** | Steward resources and ensure long-term vitality.

Goals to "become a healthier Cincinnati" (p. 181) and to "preserve our natural and built environment" (p. 193) with the Strategies to "protect our natural resources" (p. 194) and "preserve our built history" (p. 197).

#### **Collaborate** | Partner to reach our common goals.

Goal to "Work in Synergy with the Cincinnati Community" through the Strategy to "unite our communities" (p. 210).





## Recommendation

City Planning Commission recommends that City Council take the following action:

**APPROVE** the *Do You Live CT?* plan as the neighborhood's guiding comprehensive plan document.

