

Cincinnati Police Department Hot Spot Response Law & Public Safety 1/20/2021





Hot Spots

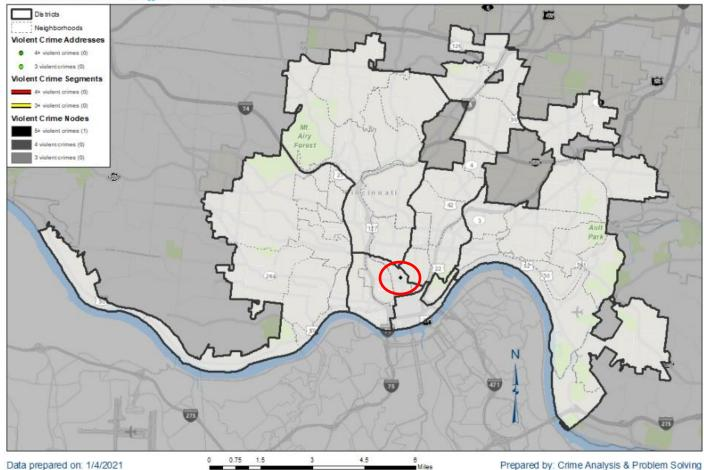
- Identification / Data Analysis
- Response Short Term
- Response Long Term

Identification / Data Analysis

Citywide Violent Crime* Locations: 06-Dec-20 to 02-Jan-21



"Violent crimes include homicides, aggravated assaults, and robberies

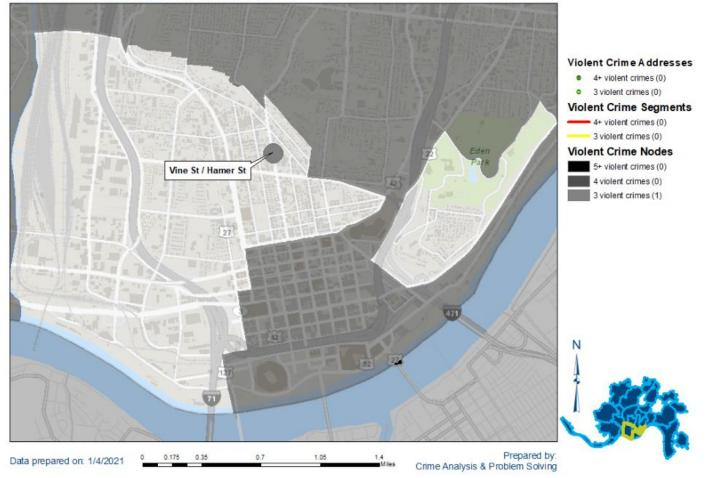


Identification / Data Analysis

District 1 Violent Crime* Locations: 06-Dec-20 to 02-Jan-21



*Violent crimes include homicides, aggravated assaults, and robberies

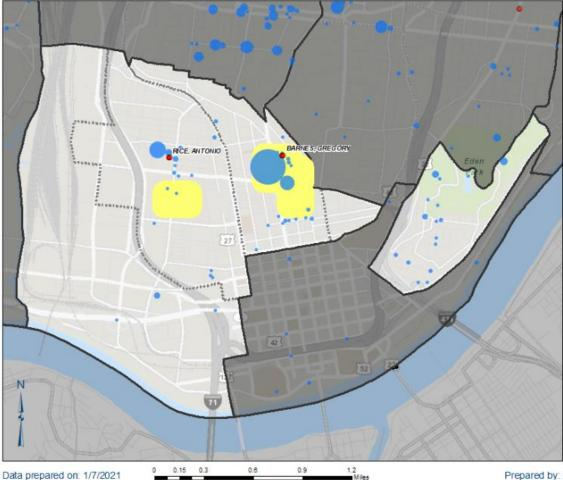


Response – Directed Patrol

Directed Patrols and Elevated Shooting Risk Areas past 10 days ending 07-Jan-21: District 1



Shooting risk zones* identified as of 5 days ago using weapon-related** calls-for-service





"Three levels of shooting risk zones are identified: 1) emerging zones are concentrations of 3 or more weapons-related CFS within 5 days, 2) active zones are concentrations of 4 or more weapons-related CFS within 10 days, and 3) established zones are concentrations of 4 or more weapons-related CFS within 14 days. "Weapons-related calls-for-service include shootings, shots fired, gun,



weapon and robbery runs.

Prepared by: Crime Analysis & Problem Solving

Response - PVO



Date: October 16, 2020

- To: Colonel Eliot K. Isaac, Police Chief
- From: Captain Maurice A. Robinson, District One Commander

Copies to:

Subject: District One PVO Plan - October 2020 - December 2020

District One was allotted \$30,000 of PVO overtime funds to be utilized between the months of October 2020 through December 2020. The District One PVO plan is detailed below:

<u>Overview</u>

District One analyzed violent crime data (Felonious Assaults, Shootings, Homicides, Rapes and Robberies) from January 1, 2020 to October 9, 2020. The following locations were identified as problem areas where PVO should be directed:

OTR Violent Crime locations:

- Green & Republic Streets
- > Grant Park McMicken Ave., Back & Hamer Streets
- > 1600 Walnut Street and north to Moore Street
- 1200 Main Street north to Liberty Street

The attached density maps demonstrate the historical violence associated with these street segments for 2020. Day of the week and hour of day data supports the hours of deployment in four-hour blocks that span 2000 to 0300 hours.

West End Violent Crime location:

- Linn & Poplar Streets
- Linn & Livingston Streets
- Baymiller & Findlay Streets
 - Laurel Park Drive, John & David Streets have become prime areas of gunfire as confirmed by ShotSpotter activations.

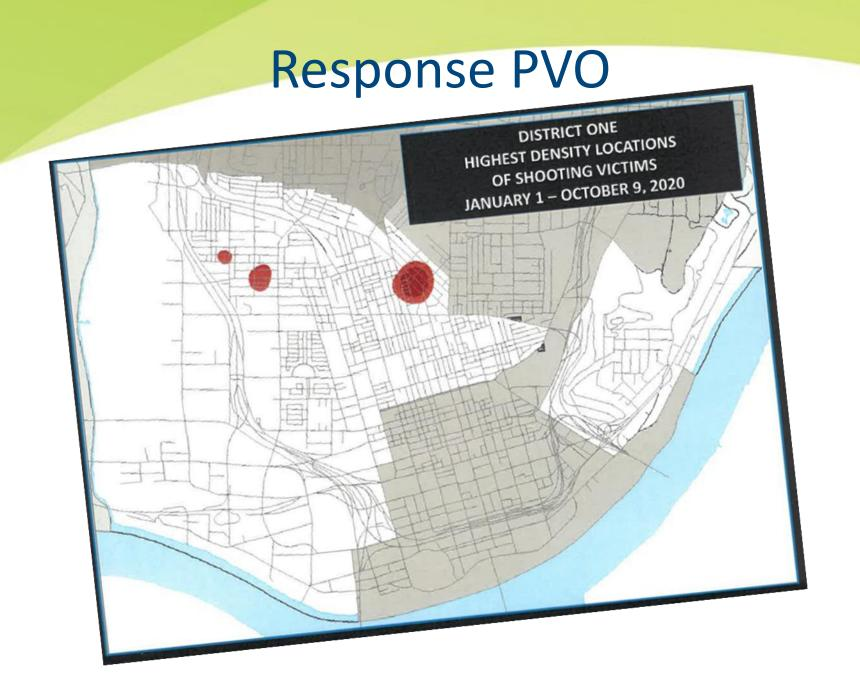
By focusing PVO activity in these areas in addition to VCS investigations, the deployment of light towers, restricted parking hours and Resident Permit Parking we can begin to mitigate some of the violence.

MAR/Attachments

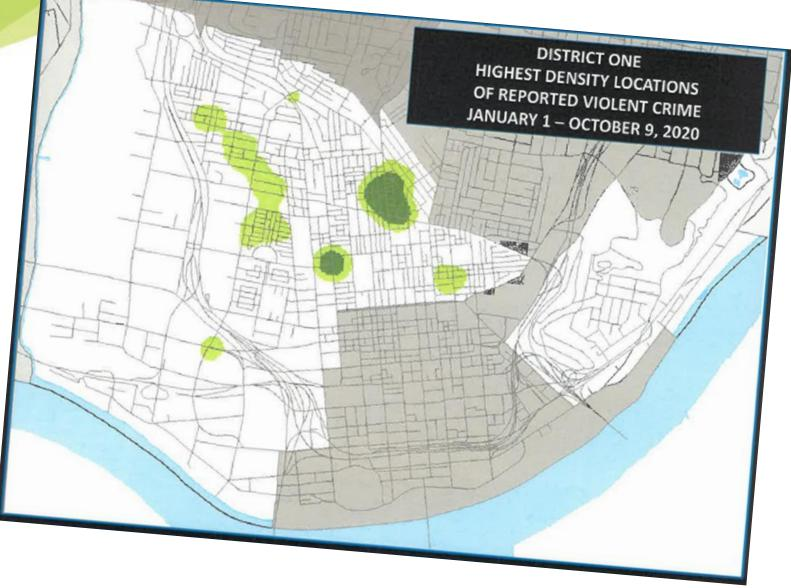
MAL

Detailed Work Plan

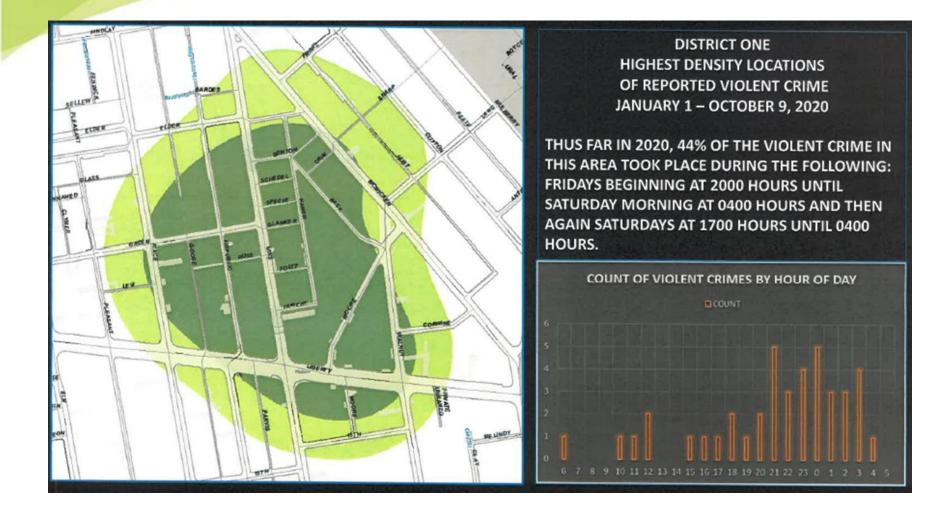
Focused areas



Response PVO



Response PVO



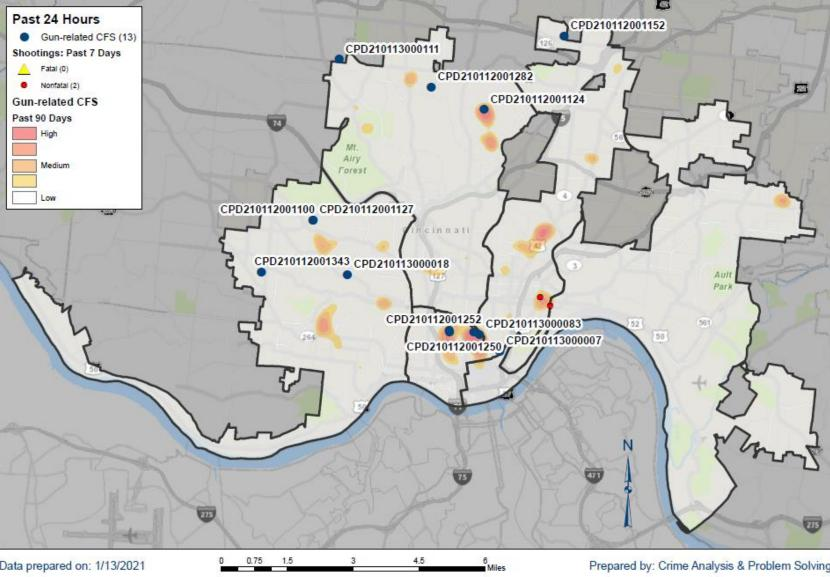
Gun Crime Task Force – Daily Briefing



Gun-related Activity Report

Prepared by: Crime Analysis & Problem Solving

Gun-related Activity Report: Past 24 Hours CINCINNATI as of 1/13/2021 05:00 POLICE

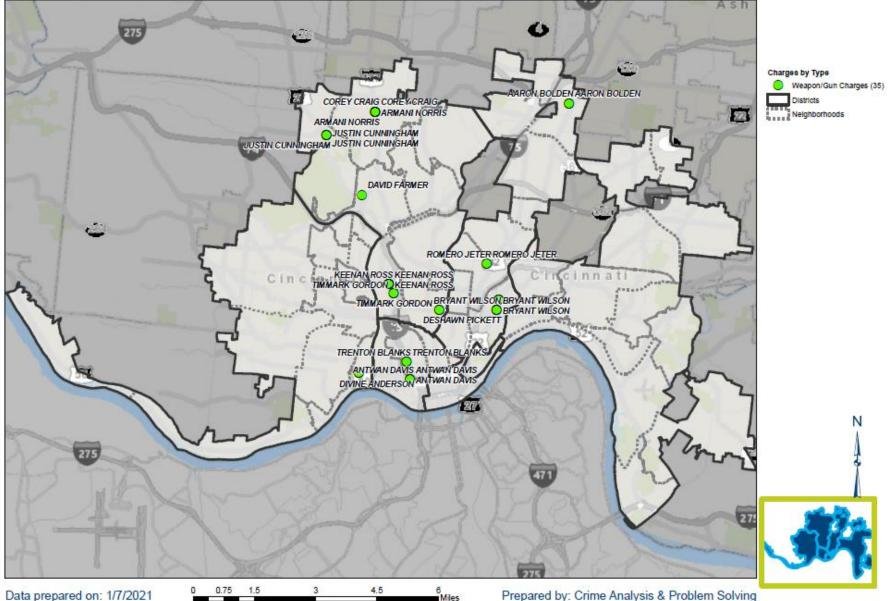


Data prepared on: 1/13/2021

Prepared by: Crime Analysis & Problem Solving

Weapons Charges Past 7 Days Citywide through 07-Jan-21 10:13





Miles

Prepared by: Crime Analysis & Problem Solving



Gun Crime Task Force (GCTF) Briefing Date: 11/03/2020

CALL FOR SERVICE #1:

CPD201103000621 11/03/2020 XX5X Liddell St

MALE SUB[JECT] PULLED A GUN ON COMP[LAINANT] AND THREATENED TO KILL [HIM]; [SUSPECT IS] DXXXX HXXXXX, MW, MISDEMEANOR-WARRANT NAM/HXXXXN/DXXXXL/R; AGE/43; SEX/M; RACE/W, HT/509 WT/150, TATTOOS, CTLNO/1XXXXXX8

NAME: DOB: CNTL: LNA:	DXXXXL RXXXXD HXXXXN (Aliases/Nicknames: JXXXXH XX/XX/1977 (43 YOA) 1XXXXX8 XX5X Liddell Street [Data Source Cited] – current as of 11/0 XX8X Greenlee Avenue [Data Source Cited] - current as of	03/2020;
	STORY & OTHER INFORMATION:	
Active Want		
	R WARRANT: AGGRAVATED MENACING (Issued: 11/03/2020)	
Reference #:		1 June Calendar
MISDEMEANC	R WARRANT: DOMESTIC VIOLENCE (Issued: 11/03/2020)	A REAL PROPERTY AND A REAL
Reference #:	20BXXXX2B	and the second s
	R WARRANT: OBSTRUCTING OFFICIAL BUSINESS (Issued:	1 Martinetter
08/28/2020)		
Reference #:		
Reference #:	R WARRANT: SIMPLE ASSAULT (Issued: 08/28/2020)	
	R WARRANT: THEFT (Issued: 08/20/2020)	and the second se
Reference #:		
	ANT: DRIVING UNDER SUSPENSION (Issued: 02/08/2017)	N
Reference #:	XXX0485XXX	1
TRAFFICWARR	ANT: LEAVING THE SCENE OF AN ACCIDENT (Issued: 02/08/2017)	
Reference #:		
General Con	dition x1:	
PAROLE VIOLA	TION - (Occurred: 03/01/20XX)	
Remarks: PAR	DLE VIOLATION ON 03/01/20XX. *THIS IS NOT A WANT.	and the second
Felony Convi	ctions x	A REAL PROPERTY AND A REAL
	T- (Occurred: 01/24/2013)	
DISPOSITION &	DATE: CONFINEMENT AND PROBATION 08/16/2013	
	CE: XXRP9520XX	
CHARGE: POS	SESSION OF DRUGS - (Occurred: 11/10/2012)	
	DATE: CONFINEMENT 08/13/2013	
	CE: XXR89412XX APE - (Occurred: 08/18/2009)	
	DATE: COSTS REMITED 05/04/2010	
	CE: XXR86273XX	
	SERY - (Occurred: 09/07/2006)	
	DATE: CONFINEMENT 12/06/2006	
	CE: XXX08310-XX	
CHARGE: INTIN	IDATION OF A VICTIM OR WITNESS - (Occurred 11/12/2002)	
DISPOSITION &	DATE: CONFINEMENT 02/03/2003	
	CE: XXXP2212XX	
CHARGE: DON	IESTIC VIOLENCE [FELONY II] (Occurred: 02/08/2000)	
DISPOSITION &	DATE: CONFINEMENT 8/15/2000	
CASE REFEREN	CE: - XX0094X	

Detailed breakdown of previous 24 hours

Example

- Criminal History
- Active warrants



Gun Crime Task Force (GCTF) Briefing Date: 11/03/2020 DAY 74

CALL FOR SERVICE #2 - CONTINUED

CPD201103000704 11/03/2020 1:35:33 PM X7X W Marlin Luther King Dr *.....RCIC VEHICLE: JEL33XX/OH; DARE BUIE] 2010 BMW IN LOT UNOC[CUPIED]. COMP[LAINANT] ADV[ISED] THE VEHICLE! WAS REG(STREED) TO HER"

VEHICLE INFORMATION:

DESCRIPTION (MAKE/MODEL): 2008 BMW Sedan (Dark Blue) PLATE: OHIO JEL33XX (Temporary Tag)

REGISTRATION NAME:	LXXXXN AXXE MXXXE GXXXXS
DOB:	XX/XX/1990 (30 YOA)
CNTL:	1XXXXXX2
LNA:	X2X Southern Trace Apt X OR Apt XXX
	{Clermont County} [Data Source Cited] - current as of 11/2/2020
	X7X Martin Luther King Drive
	[Data Source Cited] - current as of 09/28/2020
	X0X McAlpin Ave [Data Source Cited] - current as of 09/09/2020

CRIMINAL HISTORY & OTHER INFORMATION:

General Conditions: None Active Wants: None Felony Convictions: No Felony convictions. Other Relevant Criminal History: CHARGE: POSSESSION OF DRUGS FELONY II (Occurred 05/11/2019) DISPOSITION & DATE: IGNORED 5/17/2019 CASE REFERENCE: XX1943XX

LPR DATA:

OHIO Temporary Plate JEL33XX was last captured on LPR Trailer 4.1 on 11/02/2020 at 11:38 PM. This plate is <u>frequently</u> captured on Cincinnati LPR Reader: (*Trailer*) 4.1.

. 17	Associated White Associated White Vehicle Compare Passer Address Org	91 0 21 0	Convoy Adalysis Locate Analysis Vehicle Oversitew
Care	ette	Statesd	by
Alaena Type Longels Literad		Agricy Uter System Secor	SOBHC 1981 Tailer 41 Georwat, Staler, 41 Listof



Detailed breakdown of previous 24 hours

Example

- Vehicle Information
- Criminal history
- License Plate Reader history



Gun Crime Task Force (GCTF) Briefing Date: 11/03/2020

SOCIAL MEDIA:

Subject #1: https://www.instagram.com/b



Instagram post reads: "Because I'm fired of getting locked up that's the reason that officer got shot up"



Intelligence breakdown

Social Media postsWhat's being said

Focus on gun violence



Gun Crime Task Force (GCTF) Briefing Date: 11/03/2020 DAY 74

SOCIAL MEDIA: Subject # 2: https://www.instagram.com/tay



OTHER IMAGES/POSTS FROM INSTAGRAM PAGE:







Self identified gun play

GCTF – Text Alerts

Real Time Alerts

• City-wide information

12:52		all LTE 🔳
<	inforad@cincinnati-oh.gov >	
CP3	Time:01/13/21 11:48 pm	

(CAD page) Incident: SHOTS Address: Colerain Av / Bahama Ter Location: ON BAHAMA District: CP5 Time:01/14/21 12:05 am

(CAD page) Incident: GUN Address: 2349 Moerlein Av Location: District: CP5 Time:01/14/21 12:48 am

Today 02:31

(CAD page) Incident: GUN Address: <u>5300 - 5479</u> Bahama Ter Location: PHASE 2 District: CP5 Time:01/14/21 02:29 am

Teday 12:01

A

(CAD page) Incident: ROBB Address: 731 E Mitchell Av Location: District: CP4 Time:01/14/21 12:00 pm

(CAD page) Incident: GUN Address: Boudinot Av / Montana Av Location: HOUSE ON CORNER District: CP3 Time:01/14/21 12:38 pm

Other Hot Spot Resources

- PIVOT Long Term Response
- Outreach advocates
 - Established response plans
 - Intelligence driven locations