

City of Cincinnati

801 Plum Street Cincinnati, Ohio 45202

CALENDAR

Cincinnati City Council

Wednesday, March 6, 2024

2:00 PM

Council Chambers, Room 300

ROLL CALL

PRAYER AND PLEDGE OF ALLEGIANCE

FILING OF THE JOURNAL

MAYOR AFTAB

1. 202400665

APPOINTMENT, submitted by Mayor Aftab Pureval, I hereby appoint John Neyer to the Cincinnati Board of Park Commissioners for a term of six years. This appointment is submitted to City Council for its advice and consent pursuant to its Rules. (Male/White)

Recommendation CONFIRM

Sponsors: Mayor

MR. HARRIS

2. 202400481

RESOLUTION, submitted by Councilmember Harris, from Emily Smart Woerner, City Solicitor, **RECOGNIZING** Rev. Nelson Pierce as a 2024 City of Cincinnati Black History Month honoree and **EXPRESSING** the appreciation of the Mayor and the Council of the City of Cincinnati for his lifetime of work uplifting his community through preaching, activism, and service.

Recommendation PASS

Sponsors: Harris

MR. JOHNSON

3. 202400735

RESOLUTION, submitted by Councilmember Johnson, from Emily Smart Woerner, City Solicitor, **RECOGNIZING** Leon Locke and **EXPRESSING** the appreciation of the Mayor and Council for the profound contributions he made to his family, his community, and the Greater Cincinnati area.

Recommendation PASS

Sponsors: Johnson

MS. KEARNEY

4. 202400714

RESOLUTION, submitted by Vice Mayor Kearney, from Emily Smart Woerner, City Solicitor, **RECOGNIZING** Joseph Robinson Patterson as a 2024 City of Cincinnati Black History Month honoree and **EXPRESSING** the appreciation of the Mayor and the Council of the City of Cincinnati for his contributions as an inspiration and strong supporter of Civil Rights in the City of Cincinnati.

Recommendation PASS

Sponsors: Kearney

5. <u>202400720</u> **RESOLUTION**, submitted by Vice Mayor Kearney, from Emily Smart Woerner,

City Solicitor, **RECOGNIZING** Dr. L. Venchael Booth, Sr. as a 2024 City of Cincinnati Black History Month honoree and **EXPRESSING** the appreciation of the Mayor and the Council of the City of Cincinnati for his faithful service and innumerable contributions to civil rights in Cincinnati and throughout the United

States. .

Recommendation PASS

<u>Sponsors:</u> Kearney

6. 202400761 **MOTION**, submitted by Vice Mayor Kearney, **WE MOVE** that the Department

of Planning and Community Engagement convene the Naming Committee to begin the process of changing the permanent name of Bank Street in the West

End to Rep. William L. Mallory Street. (STATEMENT ATTACHED).

Recommendation HEALTHY NEIGHBORHOODS COMMITTEE

Sponsors: Kearney

MS. KEARNEY

MR. WALSH

7. <u>202400707</u> **RESOLUTION**, submitted by Vice Mayor Kearney and Councilmember Walsh,

from Emily Smart Woerner, City Solicitor, **RECOGNIZING** Fr. Albert J. Bischoff, S.J., and **EXPRESSING** the appreciation of the Mayor and the Council of the City of Cincinnati for his years of dedication and service to the Xavier University community and the positive impact he has had on students'

lives for decades.

Recommendation PASS

Sponsors: Kearney and Walsh

MS. ALBI

MR. HARRIS

MR. JEFFREYS

MS. PARKS

MR. WALSH

8. <u>202400786</u> **RESOLUTION**, submitted by Councilmembers Albi, Harris, Jeffreys, Parks and

Walsh, from Emily Smart Woerner, City Solicitor, **EXPRESSING** Cincinnati City Council's sympathy for the ongoing human suffering caused by the current conflict in the Middle East; **CONDEMNING** violence against civilians of any kind; **AFFIRMING** Cincinnati's status as a welcoming community for those of the Jewish and Islamic religions, and all other religions; **SUPPORTING** the right of Palestinian and Israeli civilians to live in safety and peace; and

ENCOURAGING Cincinnati residents to offer support and sincere empathy to members of our community affected by the ongoing violence and loss of life.

Recommendation PASS

Sponsors: Albi, Harris, Jeffreys, Parks and Walsh

MS. OWENS

9. 202400792

RESOLUTION, submitted by Councilmember Owens, from Emily Smart Woerner, City Solicitor, **EXPRESSING** the request of the Council of the City of Cincinnati for a humanitarian ceasefire in the Israel/Hamas War so that humanitarian aid can reach Gazans, Israeli hostages can be released, and additional innocent lives can be spared.

Recommendation PASS

Sponsors: Owens

MS. KEARNEY

MR. JOHNSON

10. <u>202400694</u>

MOTION, submitted by Vice Mayor Kearney and Councilmember Johnson, Individuals who already are struggling financially can be further harmed by old, low-level misdemeanor crimes that can prevent them from obtaining employment and/or housing, and sometimes result in the loss of custody of their children. According to the Center for Community Change, two-thirds of people detained in jails report an income of less than \$12,000. We request a report within 90 days on the feasibility and next steps for City Council to take the following actions: 1. Unilaterally, automatically and annually purge and dismiss capiases and warrants that are seven years old for low-lying, non-violent misdemeanor crimes. (BALANCE ON FILE IN THE CLERK'S OFFICE) (STATEMENT ATTACHED)

Recommendation PUBLIC SAFETY & GOVERNANCE COMMITTEE

Sponsors: Kearney and Johnson

MR. JEFFREYS

11. 202400736

MOTION, submitted by Councilmember Jeffreys, **WE MOVE** that a task force be created to make short, medium and long-term policy recommendations on how the City can provide relief to residents that are tax burdened by the recent spike in property taxes. **WE FURTHER MOVE** that this task force include members from HOME, LISC, the Realtists, Legal Aid, the Urban League, the National Appraiser Bias Task Force, the Greater Cincinnati Northern Kentucky Apartment Association, Community Action Agency, the City of Cincinnati, and the Hamilton County Auditor & Treasurer as well as effected homeowners and other subject matter experts. (BALANCE ON FILE IN THE CLERK'S OFFICE) (STATEMENT ATTACHED).

Recommendation BUDGET AND FINANCE COMMITTEE

Sponsors: Jeffreys

MR. HARRIS

MR. JOHNSON

MR. WALSH

MR. JEFFREYS

MR. CRAMERDING

12. <u>202400688</u> **MOTION**, submitted by Councilmembers Harris, Johnson, Walsh, Jeffreys and

Cramerding, **WE MOVE** that the administration create and execute a plan for parking "blitzes' where resources are dedicated towards ticketing and informing offenders in high impact areas. This should focus on issues related to quality of life, including blocking the sidewalk or other public right-of-way, fire hydrants, bus stops or lanes, accessible ramps or other accessible infrastructure, bike lanes, fire lanes, and street cleaning dates. This should be

accompanied by periodic updates on the effectiveness of the blitzes.

(BALANCE ON FILE IN THE CLERK'S OFFICE) (STATEMENT ATTACHED)

Recommendation PUBLIC SAFETY & GOVERNANCE COMMITTEE

Sponsors: Harris, Johnson, Walsh, Jeffreys and Cramerding

CITY MANAGER

13. <u>202400664</u> **REPORT**, dated 3/6/2024, submitted by Sheryl M. M. Long, City Manager,

regarding Special Event Permit Application for Oakley Celebration of

Community.

Recommendation FILE

Sponsors: City Manager

14. <u>202400666</u> **REPORT**, dated 3/6/2024 submitted by Sheryl M. M. Long, City Manager, on a

communication from the State of Ohio, Division of Liquor Control, advising of a permit application for I HMC CH LLC, DBA I Heart Mac & Cheese & More,

1620 W North Bend Road (#4103037, New, D1) [Objections: None]

Recommendation FILE

Sponsors: City Manager

15. 202400678 ORDINANCE submitted by Sheryl M. M. Long, City Manager, on 3/6/2024,

ACCEPTING AND CONFIRMING the grant of a public utility easement in favor of the City of Cincinnati for water mains and related fixtures, equipment, and appurtenances through certain real property in the Hyde Park neighborhood of Cincinnati in accordance with the plat entitled CIN 334, 20 Garden Place Watermain Easement E-1104, as recorded in Plat Book 493, Page 73,

Hamilton County, Ohio Recorder's Office.

Recommendation BUDGET AND FINANCE COMMITTEE

Sponsors: City Manager

16. 202400679 ORDINANCE submitted by Sheryl M. M. Long, City Manager, on 3/6/2024,

ACCEPTING AND CONFIRMING the grant of a public utility easement in favor of the City of Cincinnati for water mains and related fixtures, equipment, and

appurtenances through certain real property in Green Township, Hamilton County, Ohio in accordance with the plat entitled Easement WSL 3689 Old Stone Ridge Easement No. E-1100, as recorded in Plat Book 493, Page 6, Hamilton County, Ohio Recorder's Office.

Recommendation BUDGET AND FINANCE COMMITTEE

Sponsors: City Manager

17. 202400680

ORDINANCE submitted by Sheryl M. M. Long, City Manager, on 3/6/2024, **ACCEPTING AND CONFIRMING** the grant of a public utility easements in favor of the City of Cincinnati for water mains and related fixtures, equipment, and appurtenances through certain real property in Sycamore Township, Hamilton County, Ohio in accordance with the plat entitled Spencer Avenue Water Main Easement E-1111 (WSL 3539), as recorded in Plat Book 498, Page 90, Hamilton County, Ohio Recorder's Office.

Recommendation BUDGET AND FINANCE COMMITTEE

Sponsors: City Manager

18. 202400696

REPORT, dated 3/6/2024 submitted by Sheryl M. M. Long, City Manager, on a communication from the State of Ohio, Division of Liquor Control, advising of a permit application for Further Concepts & Investors LLC, 1207 Main Street. (#2971333, New, D5J) [Objections: None]

Recommendation FILE

Sponsors: City Manager

19. 202400698

ORDINANCE (EMERGENCY) submitted by Sheryl M. M. Long, City Manager, on 3/6/2024, **DECLARING** improvements to certain real property located at 221 E. Fourth Street in the Central Business District of Cincinnati, to be a public purpose and exempt from real property taxation for a period of thirty years pursuant to Ohio Revised Code Section 5709.41; and **AMENDING** Ordinance No. 412-2002, passed on December 18, 2002, as amended, to remove such real property from the operation of that ordinance.

Recommendation BUDGET AND FINANCE COMMITTEE

Sponsors: City Manager

20. 202400699

ORDINANCE submitted by Sheryl M. M. Long, City Manager, on 3/6/2024, **AUTHORIZING** the City Manager to apply for, accept, and appropriate a grant of up to \$135,030.86 from the FY 2023 Ohio Drug Law Enforcement Fund through the Ohio Department of Public Safety, Office of Criminal Justice Services to provide resources for personnel costs related to investigations conducted pursuant to Title III of the Federal Omnibus Crime Control and Safe Streets Act of 1968; and **AUTHORIZING** the Director of Finance to deposit the grant funds into Law Enforcement Grant Fund 368, Project Account No. 24ODLE.

Recommendation BUDGET AND FINANCE COMMITTEE

Sponsors: City Manager

21. 202400729

ORDINANCE (EMERGENCY) submitted by Sheryl M. M. Long, City Manager, on 3/6/2024, **AUTHORIZING** the City Manager to execute an Amended and Restated Lease Agreement with Host Cincinnati Hotel LLC, the lessee under

an existing lease concerning property commonly known as the Westin Hotel Cincinnati located at the southeast corner of Vine and Fifth Streets in the Central Business District, to extend the lease term, reallocate real property tax liabilities, modify certain rent obligations, and to grant the lessee a right of first offer to purchase the City's interest in the real property.

Recommendation BUDGET AND FINANCE COMMITTEE

Sponsors: City Manager

22. 202400741 REPORT, dated 3/6/2024, submitted Sheryl M. M. Long, City Manager,

regarding 2023 Street Rehabilitation Program Report with Addendum.

Recommendation CLIMATE, ENVIRONMENT & INFRASTRUCTURE COMMITTEE

Sponsors: City Manager

23. <u>202400742</u> **REPORT**, dated 3/6/2024, submitted Sheryl M. M. Long, City Manager,

regarding Accessible Pedestrian Audible Signals with Addendum.

Recommendation CLIMATE, ENVIRONMENT & INFRASTRUCTURE COMMITTEE

Sponsors: City Manager

CLERK OF COUNCIL

24. 202400689 **REGISTRATION**, submitted by the Clerk of Council from Legislative Agent

Charles H. Gerhardt, III, Government Strategies Group, President & CEO, 700 Walnut Street, Suite 450, Cincinnati, Ohio 45202. (BIRKLA INVESTMENT

GROUP)

Recommendation FILE

Sponsors: Clerk of Council

25. 202400690 **REGISTRATION**, submitted by the Clerk of Council from Legislative Agent

Douglas Moormann, Government Strategies Group, Consultant, 700 Walnut

Street, Suite 450, Cincinnati, Ohio 45202. (BIRKLA INVESTMENT GROUP)

Recommendation FILE

Sponsors: Clerk of Council

26. 202400737 **REGISTRATION**, submitted by the Clerk of Council from Legislative Agent

Charles H. Gerhardt, III, Government Strategies Group, President & CEO, 700

Walnut Street, Suite 450, Cincinnati, Ohio 45202. (METRO)

Recommendation FILE

Sponsors: Clerk of Council

27. 202400738 **REGISTRATION**, submitted by the Clerk of Council from Legislative Agent

Charles H. Gerhardt, III, Government Strategies Group, President & CEO, 700

Walnut Street, Suite 450, Cincinnati, Ohio 45202. (LADD)

Recommendation FILE

Sponsors: Clerk of Council

28. 202400739 **REGISTRATION**, submitted by the Clerk of Council from Legislative Agent

Charles H. Gerhardt, III, Government Strategies Group, President & CEO, 700

Walnut Street, Suite 450, Cincinnati, Ohio 45202. (HOLOCAUST &

HUMANITY CENTER)

Recommendation FILE

Sponsors: Clerk of Council

29. **REGISTRATION**, submitted by the Clerk of Council from Legislative Agent 202400740

Charles H. Gerhardt, III, Government Strategies Group, President & CEO, 700

Walnut Street, Suite 450, Cincinnati, Ohio 45202. (MORTAR)

Recommendation FILE

Sponsors: Clerk of Council

30. **REGISTRATION**, submitted by the Clerk of Council from Legislative Agent 202400743

> Douglas Moormann, Development Strategies Group, Vice President, 700 Walnut Street, Suite 450, Cincinnati, Ohio 45202. (O'ROURKE WRECKING

COMPANY)

Recommendation FILE

Sponsors: Clerk of Council

31. 202400744 **REGISTRATION**, submitted by the Clerk of Council from Legislative Agent

> Douglas Moormann, Development Strategies Group, Vice President, 700 Walnut Street, Suite 450, Cincinnati, Ohio 45202. (RIVER METALS

RECYCLING)

Recommendation FILE

Sponsors: Clerk of Council

32. **REGISTRATION**, submitted by the Clerk of Council from Legislative Agent 202400745

James Benedict, Government Strategies Group, Vice President, 700 Walnut

Street, Suite 450, Cincinnati, Ohio 45202. (LIGHTHOUSE YOUTH SERVICES)

Recommendation FILE

Sponsors: Clerk of Council

33. **REGISTRATION**, submitted by the Clerk of Council from Legislative Agent 202400746

> Anna Sesler, Government Strategies Group, Director of Public Affairs, 700 Walnut Street, Suite 450, Cincinnati, Ohio 45202. (BETHANY HOUSE

SERVICES)

Recommendation FILE

Sponsors: Clerk of Council

34. 202400762 **REGISTRATION**, submitted by the Clerk of Council from Legislative Agent

Anna Sesler, Government Strategies Group, Director of Public Affairs, 700

Walnut Street, Suite 450, Cincinnati, Ohio 45202. (MORTAR)

Recommendation FILE

Sponsors: Clerk of Council

35. 202400763 **REGISTRATION**, submitted by the Clerk of Council from Legislative Agent

James Benedict, Government Strategies Group, Vice President, 700 Walnut

Street, Suite 450, Cincinnati, Ohio 45202. (MORTAR)

Recommendation FILE

Sponsors: Clerk of Council **36.** <u>202400764</u> **REGISTRATION**, submitted by the Clerk of Council from Legislative Agent

James Benedict, Government Strategies Group, Vice President, 700 Walnut Street, Suite 450, Cincinnati, Ohio 45202. (HOLOCAUST & HUMANITY

CENTER)

Recommendation FILE

<u>Sponsors:</u> Clerk of Council

37. 202400765 REGISTRATION, submitted by the Clerk of Council from Legislative Agent

Anna Sesler, Government Strategies Group, Director of Public Affairs, 700

Walnut Street, Suite 450, Cincinnati, Ohio 45202. (HOLOCAUST &

HUMANITY CENTER)

Recommendation FILE

Sponsors: Clerk of Council

38. 202400766 **REGISTRATION**, submitted by the Clerk of Council from Legislative Agent

Anna Sesler, Government Strategies Group, Director of Public Affairs, 700

Walnut Street, Suite 450, Cincinnati, Ohio 45202. (LADD)

Recommendation FILE

Sponsors: Clerk of Council

39. 202400767 **REGISTRATION**, submitted by the Clerk of Council from Legislative Agent

Anna Sesler, Government Strategies Group, Director of Public Affairs, 700

Walnut Street, Suite 450, Cincinnati, Ohio 45202. (METRO)

Recommendation FILE

Sponsors: Clerk of Council

40. 202400768 **REGISTRATION**, submitted by the Clerk of Council from Legislative Agent

James Benedict, Government Strategies Group, Vice President, 700 Walnut

Street, Suite 450, Cincinnati, Ohio 45202. (METRO)

Recommendation FILE

Sponsors: Clerk of Council

41. 202400769 **REGISTRATION**, submitted by the Clerk of Council from Legislative Agent

James Benedict, Government Strategies Group, Vice President, 700 Walnut Street, Suite 450, Cincippeti, Obje 45202 (RETHANY HOUSE SERVICES)

Street, Suite 450, Cincinnati, Ohio 45202. (BETHANY HOUSE SERVICES)

Recommendation FILE

Sponsors: Clerk of Council

42. 202400770 **REGISTRATION**, submitted by the Clerk of Council from Legislative Agent

Charles Gerhardt, Government Strategies Group, President & CEO, 700 Walnut Street, Suite 450, Cincinnati, Ohio 45202. (BETHANY HOUSE

SERVICES)

Recommendation FILE

Sponsors: Clerk of Council

43. 202400771

REGISTRATION, submitted by the Clerk of Council from Legislative Agent Anna Sesler, Government Strategies Group, Director of Public Affairs, 700 Walnut Street, Suite 450, Cincinnati, Ohio 45202. (LIGHTHOUSE YOUTH SERVICES)

Recommendation FILE

Sponsors: Clerk of Council

44. 202400778

REGISTRATION, submitted by the Clerk of Council from Legislative Agent Charles H., Gerhardt III, Government Strategies Group, President, 700 Walnut Street, Suite 450, Cincinnati, Ohio 45202. (LIGHTHOUSE YOUTH SERVICES)

Recommendation FILE

Sponsors: Clerk of Council

BUDGET AND FINANCE COMMITTEE

45. 202400620

ORDINANCE, submitted by Sheryl M. M. Long, City Manager, dated 2/28/2024, **AUTHORIZING** the City Manager to apply for, accept, and appropriate a grant of up to \$306,761 from the Ohio Department of Health Get Vaccinated OHIO Public Health Initiative grant to support activities that will increase immunization rates in children under two years of age, school-aged children, and adolescents; and **AUTHORIZING** the Director of Finance to deposit the grant funds into Public Health Research Fund revenue account no. 350x8536.

Recommendation PASS

Sponsors: City Manager

46. 202400623

ORDINANCE, submitted by Sheryl M. M. Long, City Manager, dated 2/28/2024, **AUTHORIZING** the City Manager to apply for, accept, and appropriate a grant of up to \$1,500 from the League of American Bicyclists Community Spark program to support the Cincinnati Health Department's outreach to students on pedestrian and bicycle safety and to provide students with bicycle safety lights; and **AUTHORIZING** the Director of Finance to deposit the grant funds into Public Health Research Fund revenue account no. 350x8571.

Recommendation

PASS

Sponsors: City Manager

47. 202400626

ORDINANCE, submitted by Sheryl M. M. Long, City Manager, dated 2/28/2024, **AUTHORIZING** the City Manager to apply for, accept, and appropriate a grant of up to \$11,770 from the Ohio Environmental Protection Agency Mosquito Control Grant Program to provide funds for investigating the prevalence of mosquito vectors and the incidence of infection in the mosquito populations, identifying density locations for mosquito vector species, and educating communities in the immediate area on how to reduce the mosquito populations; and **AUTHORIZING** the Director of Finance to deposit the grant funds into Public Health Research Fund 350x8536.

Recommendation PASS

Sponsors: City Manager

48. 202400637 ORDINANCE, submitted by Sheryl M.M. Long, City Manager, dated 2/28/2024,

AUTHORIZING the City Manager to apply for, accept, and appropriate a grant of up to \$2,000 from the Center for Clinical & Translational Science & Training to provide staff with leadership and research training and assistance to develop and improve a health program through the Cincinnati Health Department Healthy Communities program; and **AUTHORIZING** the Director of Finance to deposit the grant funds into Public Health Research Fund

revenue account no. 350x8571.

Recommendation

PASS

Sponsors: City Manager

49. 202400650 **ORDINANCE (EMERGENCY)**, submitted by Sheryl M. M. Long, City Manager,

on 2/28/2024, **APPROVING AND AUTHORIZING** the City Manager to execute a Community Reinvestment Area Tax Exemption Agreement with Cincinnati Capital Partners 578, LLC, thereby authorizing a 15-year tax exemption for 100% of the value of improvements made to real property located at 1628 Walnut Street in the Over-the-Rhine neighborhood of Cincinnati, in connection with the remodeling of an existing building to approximately 3,304 square feet of residential space, consisting of five residential units, at a total construction

cost of approximately \$926,954.

Recommendation PASS EMERGENCY

Sponsors: City Manager

50. 202400700 ORDINANCE (B VERSION) (EMERGENCY) submitted by Sheryl M. M. Long,

City Manager, on 3/4/2024, **ESTABLISHING** new capital improvement program project account no. 980x232x242370, "Central Parkway Streetscape Phase-II TIF," to provide resources to complete the final design plans of the Central Parkway Streetscape project for the segment of Central Parkway from Ezzard Charles Drive to Liberty Street; and **AUTHORIZING** the transfer and

appropriation of \$1,600,000 from the unappropriated surplus of

Downtown/OTR West Equivalent Fund 482 to newly established capital improvement program project account no. 980x232x242370, "Central Parkway Streetscape Phase-II TIF," to complete the final design plans of the Central Parkway Streetscape project for the segment of Central Parkway from Ezzard Charles Drive to Liberty Street; and **DECLARING** that expenditures from the

newly created capital improvement program project account no.

980x232x242370, "Central Parkway Streetscape Phase-II TIF," to be a public purpose and constitute a "Public Infrastructure Improvement" (as defined in Section 5709.40(A)(8) of the Ohio Revised Code) that will benefit and/or serve the District 3-Downtown/OTR West District Incentive District, subject to

compliance with Ohio Revised Code Sections 5709.40 through 5709.43.

Recommendation PASS EMERGENCY

Sponsors: City Manager

SUPPLEMENTAL ITEMS

HEALTHY NEIGHBORHOODS COMMITTEE

51. <u>202400640</u> **ORDINANCE (EMERGENCY)**, submitted by Vice Mayor Kearney, from Emily

Smart Woerner, City Solicitor, **DECLARING** that Court Street at Mound Street in the West End neighborhood shall hereby receive the honorary, secondary name of "Wilbert Longmire Way" in honor of Wilbert Longmire and in recognition of his contributions to the City of Cincinnati as a nationally

recognized jazz musician.

Recommendation PASS EMERGENCY

Sponsors: Kearney

ANNOUNCEMENTS

Adjournment

non-tordolos



February 2024

APPOINTMENT

I hereby appoint John Neyer to the Cincinnati Board of Park Commissioners for a term of six years. This appointment is submitted to City Council for its advice & consent pursuant to its Rules.

Mayor Aftab Pureval



Date: February 14, 2024

To:

Councilmember Reggie Harris

From:

Emily Smart Woerner, City Solicitor

Subject:

Resolution - Black History Month - Rev. Nelson Pierce

Transmitted herewith is a resolution captioned as follows:

RECOGNIZING Rev. Nelson Pierce as a 2024 City of Cincinnati Black History Month honoree and **EXPRESSING** the appreciation of the Mayor and the Council of the City of Cincinnati for his lifetime of work uplifting his community through preaching, activism, and service.

EESW/CMZ(dmm) Attachment 397286

CMZ



RESOLUTION NO. - 2024

RECOGNIZING Rev. Nelson Pierce as a 2024 City of Cincinnati Black History Month honoree and **EXPRESSING** the appreciation of the Mayor and the Council of the City of Cincinnati for his lifetime of work uplifting his community through preaching, activism, and service.

WHEREAS, Rev. Nelson Pierce is the senior pastor of Beloved Community Church in Mt. Airy, the co-deputy executive director of the National Black Workers Center, and a dedicated local activist; and

WHEREAS, in 2018, Rev. Nelson Pierce led an effort to mobilize local churches around Cincinnati getting more than 5,000 voters out to the polls, and has continued activating and organizing with the local faith community; and

WHEREAS, Rev. Nelson Pierce has been active in the fight for civil rights his whole life, organizing in 2014 in Ferguson, Missouri after Mike Brown was murdered, and working to establish the Cincinnati Bail Project during the protests following the murder of George Floyd in 2020; and

WHEREAS, Rev. Nelson Pierce has been a steady voice of moral clarity locally, providing the community with spiritual guidance during some of our most troubled times; and

WHEREAS, Rev. Nelson Pierce is recognized nationwide for his thoughtfulness, dedication to justice, and his commitment to uplifting all oppressed peoples; now therefore,

BE IT RESOLVED by the Council of the City of Cincinnati, State of Ohio:

Section 1. That the Mayor and this Council hereby recognize Rev. Nelson Pierce for his decades of service to his community, his commitment to uplifting all people, and his dedication to increasing local civic engagement.

Section 2. That this resolution be spread upon the minutes of Council and that a copy be provided to Rev. Nelson Pierce through the office of Councilmember Reggie Harris.

Passed:	, 2024	
		Aftab Pureval, Mayor
Attest:Clerk		



1000400735

Date: March 6, 2024

To:

Councilmember Scotty Johnson

From:

Emily Smart Woerner, City Solicitor

Subject:

Resolution - Leon Locke

Transmitted herewith is a resolution captioned as follows:

RECOGNIZING Leon Locke and **EXPRESSING** the appreciation of the Mayor and Council for the profound contributions he made to his family, his community, and the Greater Cincinnati area.

ESW/CNS(dmm) Attachment 398570



RESOLUTION NO. ___ - 2024

RECOGNIZING Leon Locke and **EXPRESSING** the appreciation of the Mayor and Council for the profound contributions he made to his family, his community, and the Greater Cincinnati area.

WHEREAS, Leon Locke was born to the union of Reverend Perry and Freddie Mae Locke on October 16, 1953, and departed this life on February 21, 2024; and

WHEREAS, Mr. Locke was a man of faith, work ethic, and commitment to service, demonstrating the values of his upbringing and celebrated for his loyalty, mentorship, and motivation that inspired countless youth throughout the community; and

WHEREAS, Mr. Locke joined the Cincinnati Police Department ("CPD") as a Police Cadet in July 1972 and was promoted to Police Specialist in 1983, serving the City admirably for 37 years; and

WHEREAS, upon retirement from CPD, Mr. Locke joined the Coroner's Office as an Investigator for sixteen years, after being honored for notable service, including receiving forty letters of appreciation and/or commendation, including twelve from Cincinnati Police Chiefs; now, therefore,

BE IT RESOLVED by the Council of the City of Cincinnati, State of Ohio:

Section 1. That the Mayor and this Council recognize Leon Locke for the profound contributions he made to his family, his community, and the Greater Cincinnati area.

Section 2. That this resolution be spread upon the minutes of Council and that a copy be provided to the family of Leon Locke through the office of Councilmember Scotty Johnson.

Passed:	, 2024	
		Aftab Pureval, Mayor
Attest:		
Clerk		

Submitted by Councilmember Scotty Johnson



Date: March 6, 2024

To:

Vice Mayor Jan Michele Kearney

From:

Emily Smart Woerner, City Solicitor

Subject:

Resolution - Honoring Joseph Robinson Patterson

Transmitted herewith is a resolution captioned as follows:

RECOGNIZING Joseph Robinson Patterson as a 2024 City of Cincinnati Black History Month honoree and **EXPRESSING** the appreciation of the Mayor and the Council of the City of Cincinnati for his contributions as an inspiration and strong supporter of Civil Rights in the City of Cincinnati.

ESW/LES(dmm) Attachment · 394496



RESOLUTION NO. ___ - 2024

RECOGNIZING Joseph Robinson Patterson as a 2024 City of Cincinnati Black History Month honoree and **EXPRESSING** the appreciation of the Mayor and the Council of the City of Cincinnati for his contributions as an inspiration and strong supporter of Civil Rights in the City of Cincinnati.

WHEREAS, Joseph Robinson Patterson challenged the Day Law, which prohibited Black people from attending school with White people, by participating in a lawsuit against the University of Kentucky that lead to a June 1949 federal court order forcing the university to admit Blacks; and

WHEREAS, Mr. Patterson was one of the key leaders in the Tri-State area who established the National Association for the Advancement of Colored People (N.A.A.C.P.) and the Congress of Racial Equality ("C.O.R.E.") in Northern Kentucky, resulting in desegregation of public accommodations, public schools, recreational facilities, department stores, and police departments; and

WHEREAS, Mr. Patterson worked to get Black doctors the ability to admit their Black patients into the hospitals without the signatures of White doctors and advocated for Blacks to be hired in higher levels of employment, such as the first Black assistant city manager of Cincinnati; and

WHEREAS, in 1966 Mr. Patterson authored "The Black Manifesto," which provided the guidelines for the pursuit of reparations and was circulated nationally during the Civil Rights Movement; and

WHEREAS, Mr. Patterson created groups that picketed theaters and pressured community leaders to allow Black Americans into theaters that had been closed to Black patrons for over forty years; and

WHEREAS, in recognition of his advocacy as a Civil rights leader in Ohio, Mr. Patterson received the Greater Cincinnati Small Business Coalition's first Humanitarian Award, the Sharei Karate Community Humanitarian Award, the Ohio State Senate Martin Luther King Award for outstanding service in Cincinnati, Ohio, which was presented by Senator William Bowen, and was posthumously recognized by Council on November 6, 1996 in Resolution No. 144-1996 for his civic work; now, therefore,

BE IT RESOLVED by the Council of the City of Cincinnati, State of Ohio:

Section 1. That the Mayor and this Council recognize Joseph Robinson Patterson as a 2024 City of Cincinnati Black History Month honoree for his contributions to the Cincinnati community through his leadership.

Section 2. That this resolution be spr	ead upon the minutes of Council and that a copy be
provided to the family of Joseph Robinson Pa	atterson through the office of Vice Mayor Jan Michele
Kearney.	
Passed:	, 2024
	Aftab Pureval, Mayor
Attest:	
Clerk	
Submitted by Vice Mayor Jan Michele Kearr	ney



Date: March 6, 2024

To:

Vice Mayor Jan Michele Kearney

From:

Emily Smart Woerner, City Solicitor

Subject:

Resolution - Honoring Dr. L. Venchael Booth

Transmitted herewith is a resolution captioned as follows:

RECOGNIZING Dr. L. Venchael Booth, Sr. as a 2024 City of Cincinnati Black History Month honoree and **EXPRESSING** the appreciation of the Mayor and the Council of the City of Cincinnati for his faithful service and innumerable contributions to civil rights in Cincinnati and throughout the United States.

ESW/IMD(dmm) Attachment 398238



RESOLUTION NO. - 2024

RECOGNIZING Dr. L. Venchael Booth, Sr. as a 2024 City of Cincinnati Black History Month honoree and **EXPRESSING** the appreciation of the Mayor and the Council of the City of Cincinnati for his faithful service and innumerable contributions to civil rights in Cincinnati and throughout the United States.

WHEREAS, Dr. L. Venchael Booth, Sr. arrived in Cincinnati in 1952 and served as a pastor at the Zion Baptist Church in Avondale for 32 years before founding and serving an additional thirteen years at the Olivet Baptist Church in Silverton; and

WHEREAS, before arriving in Cincinnati, Dr. Booth also served at the First Baptist Church in Warrenton, Virginia, a congregation in Macomb, Illinois, and the First Baptist Church of Gary, Indiana; and

WHEREAS, in 1961, Dr. Booth founded and led the Progressive National Baptist Convention, a denomination that supported Dr. Martin Luther King Jr. in his fight for freedom, and which continues to serve millions of members to this day; and

WHEREAS, Dr. Booth led the 1963 Membership Campaign for the Cincinnati NAACP to increase membership to 6,100; and

WHEREAS, under Dr. Booth's pioneering leadership in the 1960s and early 1970s, his congregation at the Zion Baptist Church sponsored and constructed five housing developments that provided 339 units of affordable housing to seniors and families in Cincinnati; and

WHEREAS, in 1967, Dr. Booth founded and chaired Cincinnati's Opportunities Industrialization Center, which provided training to unemployed individuals within the City; and

WHEREAS, Dr. Booth was the first African American member of the University of Cincinnati Board of Trustees, was a founding member of the Dr. Martin Luther King Jr. Center for Nonviolent Social Change, served on the board of the Cincinnati City Gospel Mission, served as vice president of the Gospel World Alliance, and helped to establish the Marva Collins Preparatory School in Cincinnati, the Cincinnati Ecumenical Prayer Breakfast, and the National Prayer League; and

WHEREAS, Dr. Booth's passion for uplifting humanity helped to transform the religious, social, and political climate of his time; and

WHEREAS, on October 12, 2023, Dr. Booth was inducted into the Ohio Civil Rights Commission's Civil Rights Hall of Fame; and

WHEREAS, Dr. Booth passed away in Cincinnati on November 16, 2002, but his legacy continues to serve people throughout the City and the Nation; now, therefore,

BE IT RESOLVED by the Council of the City of Cincinnati, State of Ohio:

Section 1. That the Mayor and this Council hereby recognize Dr. L. Venchael Booth, Sr. as a 2024 City of Cincinnati Black History Month honoree for his faithful service and innumerable contributions to civil rights in Cincinnati and throughout the United States.

Section 2. That this resolution be spread upon the minutes of Council and that a copy be provided to the family of Dr. Booth through the office of Vice Mayor Jan Michele Kearney.

Passed:	, 2024		
	_		
	_	Aftab Pureval, Mayor	
Attest:Clerk	<u> </u>		

Submitted by Vice Mayor Jan Michele Kearney

City of Cincinnati



801 Plum Street, Suite 356 Cincinnati, Ohio 45202

Phone (513) 352-5205
Email Jan-Michele.Kearney@
cincinnati-oh.gov
Web www.cincinnati-oh.gov

1900400161

Jan-Michele Lemon Kearney Vice Mayor

March 4, 2024

MOTION

WE MOVE that the Department of Planning and Community Engagement convene the Naming Committee to begin the process of changing the permanent name of Bank Street in the West End to Rep. William L. Mallory Street.

Vice Mayor Jan-Michele Lemon Kearney

STATEMENT

Former Ohio legislator William L. Mallory, who was the state's first Black House Majority Leader and longest-serving in its history.

Elected to the Ohio House in 1966, the Rep. Mallory served 28 years in the Legislature, with two decades as the Democratic leader in the House.

The Cincinnati native worked his way through Central State University, then held various jobs including juvenile court employee, welfare case worker and highway inspector. He taught in Cincinnati Public Schools and was a leader in the city's West End neighborhood.

As a legislator, he pushed successfully for drug prevention efforts, more public transportation, senior citizen issues and civil rights. After leaving the Legislature, he served on the Ohio Elections Commission, founded a nonprofit center for community development in Cincinnati, and taught political science and African American studies at the University of Cincinnati.

The son of a laborer and domestic worker, Mallory had an early interest in politics, reading

newspaper opinion pages and talking politics with Black city councilman R.P. McClain, according to the Cincinnati History Library and Archives. He was in student government in high school, while working a variety of jobs before dropping out to help support his family.

He later resumed his education and then went to Central State. There, he met his future wife, Frannie, and they were married in 1955. Mallory graduated with honors with a major in elementary education. He helped pay his way by painting dormitories and working in the school cafeteria.

Mallory was elected president of the West End Community Council in 1965, leading to his election to the House the next year. Eight years later, he was elected majority floor leader. By his retirement in 1994, he had become the longest-serving majority leader and longest-serving Ohio representative from Hamilton County.

CAL -> Healty Neighborhoods



Date: March 6, 2024

To:

Vice Mayor Jan Michele Kearney and Councilmember Seth Walsh

From:

Emily Smart Woerner, City Solicitor

Subject:

Resolution - Honoring Father B

Transmitted herewith is a resolution captioned as follows:

RECOGNIZING Fr. Albert J. Bischoff, S.J., and **EXPRESSING** the appreciation of the Mayor and the Council of the City of Cincinnati for his years of dedication and service to the Xavier University community and the positive impact he has had on students' lives for decades.

ESW/MSS(dmm) Attachment 398229

RESOLUTION NO.	- 2023

EESW

RECOGNIZING Fr. Albert J. Bischoff, S.J., and **EXPRESSING** the appreciation of the Mayor and the Council of the City of Cincinnati for his years of dedication and service to the Xavier University community and the positive impact he has had on students' lives for decades.

WHEREAS, Fr. Albert Bischoff, S.J., or "Father B" as he is affectionately known, has been an integral part of the Xavier University community for over fifty years; and

WHEREAS, Father B graduated in 1949 from Xavier University with a Bachelor of Arts in Philosophy, was ordained in 1956 in the Archdiocese of Cincinnati, served as a parish pastor and teacher at Elder High School, earned his Master of Education at Xavier in 1958, and entered the Jesuit order in 1979; and

WHEREAS, Father B has supported students and served the Xavier University community in numerous roles including as Emeritus Campus Minister for the Dorothy Day Center for Faith and Justice, resident minister in Husman Hall, and minister of Bellarmine Chapel; and

WHEREAS, Father B recently celebrated his 97th birthday and, as he retires to join the Colombiere Center Jesuit Community in Clarkston, Michigan, has been celebrated as an endearing fixture of the Xavier University community, supporting students and becoming a beloved face on campus; now, therefore,

BE IT RESOLVED by the Council of the City of Cincinnati, State of Ohio:

Section 1. That the Mayor and this Council hereby recognize Fr. Albert J. Bischoff, S.J., for his years of dedication and service to the Xavier University committee and the positive impact he has had on students' lives for decades.

Section 2. That this resolution be spread upon the minutes of Council and that a copy be provided to Fr. Albert Bischoff, S.J., through the office of Vice Mayor Jan Michele Kearney.

Passed:	, 2024	
		Aftab Pureval, Mayor
Attest:	erk	

Submitted by Vice Mayor Jan Michele Kearney and Councilmember Seth Walsh



202400786

Date: March 6, 2024

To:

Councilmembers Anna Albi, Reggie Harris, Mark Jefferys, Victoria Parks, and

Seth Walsh

From:

Emily Smart Woerner, City Solicitor

Subject:

Resolution - Israel and Gaza

Transmitted herewith is a resolution captioned as follows:

EXPRESSING Cincinnati City Council's sympathy for the ongoing human suffering caused by the current conflict in the Middle East; **CONDEMNING** violence against civilians of any kind; **AFFIRMING** Cincinnati's status as a welcoming community for those of the Jewish and Islamic religions, and all other religions; **SUPPORTING** the right of Palestinian and Israeli civilians to live in safety and peace; and **ENCOURAGING** Cincinnati residents to offer support and sincere empathy to members of our community affected by the ongoing violence and loss of life.

EESW/AKS(dmm) Attachment 398568

AKS

FESW

RESOLUTION NO. - 202

EXPRESSING Cincinnati City Council's sympathy for the ongoing human suffering caused by the current conflict in the Middle East; CONDEMNING violence against civilians of any kind; AFFIRMING Cincinnati's status as a welcoming community for those of the Jewish and Islamic religions, and all other religions; SUPPORTING the right of Palestinian and Israeli civilians to live in safety and peace; and ENCOURAGING Cincinnati residents to offer support and sincere empathy to members of our community affected by the ongoing violence and loss of life.

WHEREAS, the Cincinnati City Council has long opposed all forms of hate, including both Islamophobia and Antisemitism, and affirms its support for the Israeli and Palestinian people, and all people around the world, to live in peace and security; and

WHEREAS, many members of our Cincinnati community are impacted by the ongoing conflict, including members of our Palestinian Muslim, Palestinian Christian, Israeli and Jewish community; and

WHEREAS, as of March 4, 2024, there is a framework for a six-week truce deal being negotiated in Cairo before the start of the Muslim holy month of Ramadan; now therefore,

BE IT RESOLVED by the City of Cincinnati, State of Ohio:

Section 1. That this Council supports negotiators in Cairo advocating for a deal that would include a six-week cease-fire, the release of vulnerable hostages, and the provision of unrestricted humanitarian aid; and encourages our federal government leadership to continue working for lasting and permanent peace in the region.

Section 2. That this Council hereby expresses its deepest sympathy for the civilian victims and all those affected by the horrific violence of this war in Israel and Gaza.

Section 3. That this Council condemns all acts of violence committed against civilians, in Gaza, in Israel, and around the world.

Section 4. That this Council condemns the many dehumanizing incidents of Antisemitism and Islamophobia that have taken place, and also condemns the violence and rhetoric directed against Jews, Israelis, Palestinians, and Arabs of both Christian and Muslim faiths.

Section 5. That this Council hereby affirms Cincinnati's status as a welcoming community for those of the Jewish and Muslim faiths, and all other religions, and encourages Cincinnati residents to offer support and condolences to members of these communities.

Section 6. That a copy of this resolution be spread upon the minutes of Council.

Passed:		, 2024		
			Aftab Pureval, Mayor	
Attest:	Clerk			

Submitted by Councilmembers Anna Albi, Reggie Harris, Mark Jeffreys, Victoria Parks, and Seth Walsh



Date: March 6, 2024

To:

Councilmember Meeka Owens

From:

Emily Smart Woerner, City Solicitor

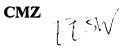
Subject:

Resolution - Resolution for Israel and Gaza

Transmitted herewith is a resolution captioned as follows:

EXPRESSING the request of the Council of the City of Cincinnati for a humanitarian ceasefire in the Israel/Hamas War so that humanitarian aid can reach Gazans, Israeli hostages can be released, and additional innocent lives can be spared.

EESW/CMZ(dmm) Attachment 398669



RESOLUTION NO--2024

EXPRESSING the request of the Council of the City of Cincinnati for a humanitarian ceasefire in the Israel/Hamas War so that humanitarian aid can reach Gazans, Israeli hostages can be released, and additional innocent lives can be spared.

WHEREAS, on October 7, 2023, during the Jewish holiday of Shemini Atzeret, Israel was attacked by a massive incursion via land, sea, and air by Hamas militants, where over 1,200 Israelis were killed, and more than 240 Israeli civilians were taken hostage into the Gaza Strip controlled by Hamas; and

WHEREAS, the death toll of Palestinians killed in Gaza as of February 10, 2024 has climbed to 29,092 (seventy percent of whom are women and children), with over 69,000 injured and more than 1.9 million Palestinians displaced; and

WHEREAS, more than 1.5 million Palestinians are in the southern city of Rafah struggling to obtain basic humanitarian aid, including food, fuel, and water, with an impending Israeli offensive; and

WHEREAS, on December 12, 2023, the United Nations General Assembly adopted a resolution which called for an immediate humanitarian ceasefire, the protection of civilians, the immediate and unconditional release of all hostages, ensuring humanitarian access, and that all parties comply with their obligations under international law, including international humanitarian law; and

WHEREAS, a temporary ceasefire between Israel and Hamas took effect from November 24-30, 2023; and

WHEREAS, an initial agreement mediated by the Qatari government stipulated a four-day break in fighting where fifty Israeli hostages that were being held in Gaza and 150 Palestinian prisoners in Israel were to be released and additionally more humanitarian aid would be allowed into Gaza; and

WHEREAS, this ceasefire was extended by an additional two days and resulted in the release of twenty additional Israeli hostages and sixty Palestinians; and

WHEREAS, since December 13, 2023, Israel and the United States have become increasingly isolated amid growing global calls for a ceasefire; and

WHEREAS, the former temporary ceasefire saved lives and returned civilians on both sides of the conflict back to their homes; and

WHEREAS, as of February 15, 2024, at least 68 members of Congress have called for a reduction in violence committed in this conflict by both sides, with House Resolution 786 calling for an immediate de-escalation and cease-fire being introduced in the U.S. House of Representatives; and

WHEREAS, as of November 30, 2023, 65 percent of Americans said they would support a ceasefire between Israel and Hamas war, while only sixteen percent of respondents said they opposed a ceasefire; and

WHEREAS, on February 8, 2024, President Biden said, "I'm of the view, as you know, that the conduct of the response in Gaza – in the Gaza Strip – has been over the top"; and

WHEREAS, on February 7, 2024, Secretary of State Antony Blinken said, "Israelis were dehumanized in the most horrific way on October 7. The hostages have been dehumanized every day since, but that cannot be a license to others. The overwhelming majority of people in Gaza had nothing to do with the attacks on October 7, and the families in Gaza whose survival depends on deliveries of aid from Israel are just like our families. They are mothers and fathers, sons and daughters, want to earn a decent living, send their kids to school, have a normal life. That's who they are, that's what they want. And we cannot, we must not lose sight of that. We cannot, we must not lose sight of our common humanity"; and

WHEREAS, diplomats have been meeting, including U.S. Representative Greg Landsman (OH-01) who stated on February 16, 2024 that his reason for joining the diplomatic corps was to "advocate with key leaders on getting local loved ones to safety, ending this war, fully tackling the humanitarian crisis, and ensuring that any and all post-conflict work leads to a sustainable peace"; and

WHEREAS, on March 2, 2024, during remarks at the 59th Anniversary of Bloody Sunday, Vice President Kamala Harris stated, "There is a deal on the table. And as we have said, Hamas needs to agree to that deal. Let's get a ceasefire. Let's reunite the hostages with their families. And let's provide immediate relief to the people of Gaza"; and

WHEREAS, Cincinnati has commented on and condemned the ongoing conflict in Ukraine and the attacks on October 7, 2023, in addition to adopting the International Holocaust Remembrance Alliance's working definition of antisemitism; and

WHEREAS, the Council of the City of Cincinnati recognizes the pain of communities affected as a result of this conflict, including members of our Palestinian Muslim, our Palestinian Christian, our Jewish, and our Arab and non-Arab Muslim and Christian communities, and many others; and

WHEREAS, the Council of the City of Cincinnati calls for a humanitarian ceasefire by both Israel and Hamas to find larger solutions for prolonged peace between the Israelis and the Palestinians so that innocent life may be spared; now, therefore,

BE IT RESOLVED by the Council of the City of Cincinnati, State of Ohio:

Section 1. That this Council hereby expresses its deepest sympathy for the civilian victims and all those affected locally and globally by the horrific violence of the Israel/Hamas War.

Section 2. That this Council affirms its condemnation of the attack on Israel on October 7, 2023, which was perpetrated by Hamas.

Section 3. That this Council reaffirms its support of the Biden administration and all diplomats, foreign and domestic, who are committed to finding peaceful solutions to this conflict.

Section 4. That this Council condemns the many violent and dehumanizing incidents of antisemitism and islamophobia that have taken place against Jews, Palestinians, and Arabs who follow both Christianity and Islam.

Section 5. That this Council affirms Cincinnati's status as a welcoming community for those of the Jewish and Muslim faiths, and all religions, and encourages Cincinnati residents to offer support and condolences to members of these communities.

Section 6. That this Council urgently calls for the return of all Israeli civilian hostages taken on October 7, 2023, during the attack executed by Hamas, the immediate and unconditional release of all Palestinian civilians being illegally held/detained or imprisoned, and an immediate humanitarian ceasefire with the goal of finding a prolonged peace between Palestine and Israel.

Section 7. That this Council urgently calls for the immediate establishment of unrestricted humanitarian aid corridors to the Gaza Strip in order to preserve innocent human life.

Section 8. That this Council is firm in its desire for a just and peaceful solution to the present crisis where international law and human rights of all persons in the region are respected

and the safety and security of Palestinians and Israelis is guaranteed; and further, in the long term, this Council envisions a negotiated solution that takes fully into account the aspirations of all parties to live in a free and democratic society.

Section 9. That copies of this resolution be spread upon the minutes of Council and be provided to President Joseph Biden, Secretary Antony Blinken, Ambassador Michael Herzog, Senator JD Vance, Senator Sherrod Brown, and Congressman Greg Landsman.

Passed:		, 2024		
			Aftab Pureval, Mayor	
Attest:	Clerk			

Submitted by Councilmember Meeka Owens

City of Cincinnati



801 Plum Street, Suite 356 Cincinnati, Ohio 45202

Phone (513) 352-5205
Email Jan-Michele.Kearney@cincinnati-oh.gov
Web www.cincinnati-oh.gov

Jan-Michele Lemon Kearney Vice Mayor

February 29, 2024

Motion for Report

Individuals who already are struggling financially can be further harmed by old, low-level misdemeanor crimes that can prevent them from obtaining employment and/or housing, and sometimes result in the loss of custody of their children. According to the Center for Community Change, two-thirds of people detained in jails report an income of less than \$12,000. We request a report within 90 days on the feasibility and next steps for City Council to take the following actions:

- 1. Unilaterally, automatically and annually purge and dismiss capiases and warrants that are seven years old for low-lying, non-violent misdemeanor crimes.
- 2. Repeal city laws that call for mandatory sentencing for crimes for which the state does not require the same punishment.

3. Overturn the city's current policy of d	elaying employment for all candidates
until five years after their conviction, and na	rrow this requirement to specific crimes.
Janichele Kearn	
Dodt Jahr	

STATEMENT

The following statement was written by Tamaya Dennard, Director, Center for Employment Opportunities.

į

The legal system targets poor people and Black people. Being either or both isn't a crime. There is an obvious correlation between poverty and incarceration that has to end. Experiencing poverty is one of the most significant predictors of encountering the criminal legal system, which makes the collateral damages created by involvement in the criminal legal system even more debilitating. Our country has a long-standing problem with the unnecessary and extensive confinement and detention of poor people. We can no longer just discuss and pontificate over this problem. We have to move towards solutions.

People who enter the criminal legal system are overwhelmingly poor. According to the Center for Community Change, two-thirds of people detained in jails report an income of less than \$12,000. It only takes one interaction with the legal system to create a lifetime of destabilization of someone's livelihood and housing. Just one interaction creates sanctions that are often compounded. For example, if you lose your housing due to incarceration, it will be harder to get housing after being incarcerated.

In this day and age, it isn't a secret that the criminal legal system was designed to impact Black and brown people and economically disadvantaged communities negatively. But there comes a time when we have to acknowledge that the system doesn't have to maintain the status quo and the onus of change is on all of us.

This is why we are asking legislators from the City of Cincinnati and Hamilton County to do more to dismantle the system that continues to be unfair to specific segments of our community. We are calling the city and the county to adopt this package of legislation that we've called Purge and Repeal. Specifically, we are asking for three things at this moment.

- 1. Unilaterally, automatically and annually purge and dismiss capiases and warrants that are seven years old for low-lying, non-violent misdemeanor crimes.
- 2. Repeal city laws that call for mandatory sentencing for crimes that the state doesn't command the same punishment.
- 3. Overturn the city's current policy of delaying employment for candidates for five years after their conviction.

There are a myriad of challenges people face when trying to reenter society. The government should not exacerbate those challenges with draconian and archaic policies and laws that do nothing to acknowledge the disparities created by the criminal legal system. We have to bring an end to governmental entities exploiting people with fines and fees to pad their budgets. No one, especially the government, should engage in profiteering off of people's misfortunes.

Purging old non-violent cases will save the city and county from paying law enforcement and court staff to show up for court cases that are inconsequential and not prosecutable. Detaining people

for old, low-level misdemeanor crimes could mean loss of employment, housing and even custody of their children. Then we expect them to carry the weight of legal employment discrimination.

٠

The City of Cincinnati has laws on its books that mirror state laws. However, some of the city's laws carry mandatory jail sentences whereas the same Ohio laws don't. Let's find those laws and repeal them.

Tough-on-crime policies have only fueled the correlation between poverty and incarceration. Reversing these laws that are mired in institutional racism and classism takes political courage. But it is the right thing to do. It's time.

No one is abdicating responsibility. However, being arrested and interacting with law enforcement does far more harm than the actual crime that was committed.

CAL - Public Safety Committee
J-MCK

Andrew Communication (Communication of the Communication of the Communic

City of Cincinnati



801 Plum Street, Suite 346A Cincinnati, Ohio 45202

Phone: (513) 352-3464

Email: mark.jeffreys@cincinnati-oh.gov Web: www.cincinnati-oh.gov

Mark Jeffreys
Councilmember

March 4, 2024

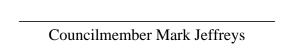
MOTION

Cincinnati Property Tax Relief

WE MOVE that a task force be created to make short, medium and long-term policy recommendations on how the City can provide relief to residents that are tax burdened by the recent spike in property taxes.

WE FURTHER MOVE that this task force include members from HOME, LISC, the Realtists, Legal Aid, the Urban League, the National Appraiser Bias Task Force, the Greater Cincinnati Northern Kentucky Apartment Association, Community Action Agency, the City of Cincinnati, and the Hamilton County Auditor & Treasurer as well as effected homeowners and other subject matter experts.

WE FURTHER MOVE that the Administration continue to hold the \$50 million in reserves that is being held in the event the Schaad v. Alder case is overturned. These funds should be held until this task force can make recommendations for property tax relief. If Schaad v Alder is overturned, then those reserves should be leveraged for their original intent.



STATEMENT

The City of Cincinnati has held \$50 million in reserves over the past few years in order to accommodate potential future income tax refund claims that could result from remote work that accelerated during COVID. These reserves have been held while legal challenges as to whether municipalities could still tax residents who work for a company in their jurisdiction but work remotely.

In mid-February 2024, the Ohio Supreme Court ruled 5-2 on Schaad v. Alder upholding a temporary state law allowing cities to collect income tax from non-resident individuals working remotely during the COVID-19 pandemic. The implication is that this could "free up" that \$50 million in reserve in the City of Cincinnati for other purposes. That decision could still be appealed so the decision of the Ohio Supreme Court may not be the final word.

While that final decision is pending, the City of Cincinnati has the opportunity to shape a plan for leveraging those dollars for one of the most pressing issues for residents in the city – significant increases in property taxes. In 2023, property taxes in Hamilton County rose 10.4% with some neighborhoods such as East Westwood, Price Hill and others are experiencing a significantly higher percentage increase. This is particularly problematic for seniors who are on fixed income as well as low-income residents many of whom are now at risk of losing their homes.

The property tax increase will also impact renters, who make up 60% of the city, given landlords will likely pass on some if not all of that increase to their tenants. Even though property taxes are set by the State of Ohio in partnership with County Auditors, the City of Cincinnati has the opportunity to provide much-needed relief on the impact of these increases should the Ohio Supreme Court decision be upheld.

The intent is that this is an ad hoc task force that will be formed for only 6 months or less. It will share recommendations back with City Council and the Mayor for further approval.

City of Cincinnati



801 Plum Street, Suite 354 Cincinnati, OH 45202

Phone

(513) 352-5243

Email Web reggie.harris@cincinnati-oh.gov www.cincinnati-oh.gov

Reggie Harris

Councilmember

2/22/2024

MOTION

To Utilize Parking Enforcement to Positively Impact Quality of Life and Accessibility

WE MOVE that the administration create and execute a plan for parking "blitzes" where resources are dedicated towards ticketing and informing offenders in high impact areas. This should focus on issues related to quality of life, including blocking the sidewalk or other public right-of-way, fire hydrants, bus stops or lanes, accessible ramps or other accessible infrastructure, bike lanes, fire lanes, and street cleaning dates. This should be accompanied by periodic updates on the effectiveness of the blitzes.

WE FURTHER MOVE that the administration focus on enforcing the street cleaning ticketing and towing in the CUF neighborhood to ensure that vehicles are removed from on-street parking spots so that the street cleaner can reach the curb on clearly signed dates.

Councilmember Reggie Harris

Councilmember Scotty Johnson

Vehicle parking is a privilege that must be balanced against the other quality of life concerns of our residents. Too often, especially after the COVID-19 pandemic, we have seen patterns of behavior with vehicles that

STATEMENT

End 3/6

have run counter to the positive and safe urban environment our neighborhoods desire. Improper car storage can interrupt city operations, public and bike transportation, the accessible pedestrian network, and more.

The purpose of these traffic "blitzes" is to balance revenue and manpower considerations against targeted areas where intervention is specifically needed. The goal is to help drive behavioral changes and make our communities safer and more accessible. By setting up this operational infrastructure, it allows the city to be nimbler to address future concerns of citizens as well as they may arise.

Specifically, in the CUF neighborhood, the Community Council has for years documented the impact of street cleaners not being able to reach the curb due to parked cars. This has resulted in clogged storm grates and excessive stormwater runoff that carries debris and litter down the hillside and into people's yards and properties. This also lengthens the amount of time that debris, glass, and dirt remain on the street and pose a public nuisance or danger to residents. The only way to give the cleaner adequate access to the debris built up on the curb is through continued ticketing and towing of vehicles blocking that operation. This practice is done in cities across the country, and Cincinnati should be no exception.



Date: 3/6/2024

To: Mayor and Members of City Council 202400664

From: Sheryl M. M. Long, City Manager

Subject: SPECIAL EVENT PERMIT APPLICATION: (Oakley Celebration of Community)

In accordance with Cincinnati Municipal Code, Chapter 765; (Oakley Community Council) has submitted a Special Event Permit Application Form to the Chief of Police. The Special Event Permit Application has been reviewed by the following department(s): (Cincinnati Police Department, Fire Department, Health Department, Parks Department, Department of Building and Inspections, Department of Community and Economic Development, Department of Finance, Department of Public Services, and Department of Transportation and Engineering). There are no objections to issuing the Special Events Permit.

The particulars of the requested event are as indicated:

EVENT NAME/TITLE: Oakley Celebration of Community

EVENT SPONSOR/PRODUCER: Oakley Community Council

CONTACT PERSON: Joe Groh

LOCATION: Geier Eplanade

DATE(S) AND TIME(S): 5/18/2024 5:00pm to 9:00pm

EVENT DESCRIPTION: Oakley Celebration of Community Party on the Square

ANTICIPATED ATTENDANCE: 300

ALCOHOL SALES: \square YES. \square NO.

TEMPORARY LIQUOR PERMIT HOLDER IS: (T.B.D.)

cc: Colonel Teresa A. Theetge, Police Chief



Date: March 6, 2024

To: Mayor and Members of City Council

202400666

From: Sheryl M. M. Long, City Manager

Subject: Liquor License - NEW

FINAL RECOMMENDATION REPORT

OBJECTIONS: None

This is a report on a communication from the State of Ohio, Division of Liquor Control, advising of a permit application for the following:

APPLICATION: 4103037 PERMIT TYPE: NEW CLASS: D1

NAME: I HMC CH LLC

DBA: I HEART MAC & CHEESE & MORE

1620 W NORTH BEND RD CINCINNATI OH 45224

As of today's date, the Department of Buildings & Inspections has declined comment with their investigation.

On February 6, 2024, the College Hill Forum was notified of this application and do not object.

Police Department Approval

David M. Laing, Assistant City Prosecutor

Law Department - Recommendation

☐ Objection ☐ No Objection

MUST BE RECEIVED BY OHIO DIVISION OF LIQUOR CONTROL BY: April 2, 2024



March 6, 2024

To: Mayor and Members of City Council 202400678

From: Sheryl M.M. Long, City Manager

Subject: Ordinance Accepting and Confirming the Grant of a Public Utility Easement at 20

Garden Place Watermain Easement E-1104

Attached is an Ordinance captioned:

ACCEPTING AND CONFIRMING the grant of a public utility easement in favor of the City of Cincinnati for water mains and related fixtures, equipment, and appurtenances through certain real property in the Hyde Park neighborhood of Cincinnati in accordance with the plat entitled CIN 334, 20 Garden Place Watermain Easement E-1104, as recorded in Plat Book 493, Page 73, Hamilton County, Ohio Recorder's Office.

The above easement is being granted to the City of Cincinnati by ASEMJE LLC, an Ohio limited liability company, for water mains and related fixtures, equipment, and appurtenances through certain real property in the Hyde Park neighborhood of Cincinnati, Hamilton County, Ohio. The easement has been examined and approved as to its technical features by the Greater Cincinnati Water Works Chief Engineer.

The Administration recommends passage of this Ordinance.

cc: Cathy B. Bailey, Executive Director, Greater Cincinnati Water Works

ACCEPTING AND CONFIRMING the grant of a public utility easement in favor of the City of Cincinnati for water mains and related fixtures, equipment, and appurtenances through certain real property in the Hyde Park neighborhood of Cincinnati in accordance with the plat entitled CIN 334, 20 Garden Place Watermain Easement E-1104, as recorded in Plat Book 493, Page 73, Hamilton County, Ohio Recorder's Office.

WHEREAS, ASEMJE LLC, an Ohio limited liability company, has granted a public utility easement in favor of the City of Cincinnati for water mains and related fixtures, equipment, and appurtenances through certain real property located in the Hyde Park neighborhood of Cincinnati, as more particularly depicted and described on the plat entitled CIN 334, 20 Garden Place Watermain Easement E-1104, as recorded in Plat Book 493, Page 73, Hamilton County, Ohio Recorder's Office ("Easement Plat"); and

WHEREAS, the Greater Cincinnati Water Works Chief Engineer has examined and approved the Easement Plat as to its technical features and found it to be correct; and

WHEREAS, based on the foregoing, the City Manager, upon consultation with the Greater Cincinnati Water Works, recommends that Council accept and confirm the acceptance of the aforementioned public utility easement; now, therefore,

BE IT ORDAINED by the Council of the City of Cincinnati, State of Ohio:

Section 1. That the public utility easement granted by ASEMJE LLC, an Ohio limited liability company, to the City of Cincinnati for the construction, installation, reconstruction, operation, maintenance, repair, replacement, modification, and removal of water mains and related fixtures, equipment, and appurtenances through certain real property in the Hyde Park neighborhood of Cincinnati, as more particularly depicted and described on the plat entitled CIN 334, 20 Garden Place Watermain Easement E-1104, as recorded in Plat Book 493, Page 73, Hamilton County, Ohio Recorder's Office, and incorporated herein by reference, is hereby accepted and confirmed. The real property encumbered by the public utility easement is more particularly described as follows:

All that lot of land in the City of Cincinnati, Hamilton County, Ohio, situated in Section 32 and 33, Town 4, Fractional Range 2, Miami Purchase and being part of Lots 52, 53, 54, 55, and 56 of C.B. Foote's Subdivision as recorded in Plat Book 4, Page 110, Hamilton County, Ohio Records; Beginning at the southwesterly comer of Lot 55 of said Foote's Subdivision; thence South 13° 35' West, 324.15 feet to a point 270 feet east of the northwest comer of said Section 32, measured at right angles to the west line of said Section; thence South 6° 20' West, 541.74 feet to the center of Lake Avenue and the most southerly corner of said Lot 52; thence North 43° 09' East along the center of Lake Avenue 665.29 feet; thence North 48° 81' West, 330.31 feet; thence North 10° 45' West, 190.68 feet; thence South 43° 29 West, 55.46 feet to the place of beginning. Subject to easements and restrictions of record, if any.

Also, the following described real estate:

All that lot of land in the City of Cincinnati, Hamilton County, Ohio, situated in Section 32, Town 4, Fractional Range 2, Miami Purchase, being a part of Lot 52 of C.B. Foote's Subdivision, as recorded in Plat Book 4, Page 110, Hamilton County, Ohio Records; Beginning at a point in the north line of said Lot52, 120 feet east of the northwest corner of said Section 32; thence South 1° 51' West, parallel with the west line of said Section, 40 feet; thence East parallel with the north line of said Lot 52, 20 feet; thence South 1° 51' West, parallel with the west line of Section 32.40 feet; thence East, parallel with the north line of said Lot 52, 123.73 feet; thence North 6° 20' East, 80.24 feet to the north line of Lot 52; thence West along said north line 150 feet to the place of beginning. Subject to easements and restrictions of record, if any.

Section 2. That the City Solicitor shall cause an authenticated copy of this ordinance to be recorded in the Hamilton County, Ohio Recorder's Office.

Section 3. That the proper City officers and officials are authorized to take all necessary and proper actions to carry out the provisions of this ordinance.

Section 4.	That this ordinance sha	ll take effect and	d be in force from and after the earliest
period allowed by	/ law.		
Passed:		, 2024	
			Aftab Pureval, Mayor
Attest:			
	Clerk		



March 6, 2024

To: Mayor and Members of City Council

202400679

From: Sheryl M.M. Long, City Manager

Subject: Ordinance Accepting and Confirming the Grant of a Public Utility Easement at

WSL 3689 Old Stone Ridge

Attached is an Ordinance captioned:

ACCEPTING AND CONFIRMING the grant of a public utility easement in favor of the City of Cincinnati for water mains and related fixtures, equipment, and appurtenances through certain real property in Green Township, Hamilton County, Ohio in accordance with the plat entitled Easement WSL 3689 Old Stone Ridge Easement No. E-1100, as recorded in Plat Book 493, Page 6, Hamilton County, Ohio Recorder's Office.

The above easement is being granted to the City of Cincinnati by Simmons Homes, Inc., an Ohio corporation, for water mains and related fixtures, equipment, and appurtenances through certain real property in Green Township, Hamilton County, Ohio. The easement has been examined and approved as to its technical features by the Greater Cincinnati Water Works Chief Engineer.

The Administration recommends passage of this Ordinance.

dy picos

cc: Cathy B. Bailey, Executive Director, Greater Cincinnati Water Works

ACCEPTING AND CONFIRMING the grant of a public utility easement in favor of the City of Cincinnati for water mains and related fixtures, equipment, and appurtenances through certain real property in Green Township, Hamilton County, Ohio in accordance with the plat entitled Easement Plat WSL 3689 Old Stone Ridge Easement No. E-1100, as recorded in Plat Book 493, Page 6, Hamilton County, Ohio Recorder's Office.

WHEREAS, Simmons Homes, Inc., an Ohio corporation, has granted a public utility easement in favor of the City of Cincinnati for water mains and related fixtures, equipment, and appurtenances through certain real property located in Green Township, Hamilton County, Ohio, as more particularly depicted and described on the plat entitled Easement Plat WSL 3689 Old Stone Ridge Easement No. E-1100, as recorded in Plat Book 493, Page 6, Hamilton County, Ohio Recorder's Office ("Easement Plat"); and

WHEREAS, the Greater Cincinnati Water Works Chief Engineer has examined and approved the Easement Plat as to its technical features and found it to be correct; and

WHEREAS, based on the foregoing, the City Manager, upon consultation with the Greater Cincinnati Water Works, recommends that Council accept and confirm the acceptance of the aforementioned public utility easement; now, therefore,

BE IT ORDAINED by the Council of the City of Cincinnati, State of Ohio:

Section 1. That the public utility easement granted by Simmons Homes, Inc., an Ohio corporation, to the City of Cincinnati for the construction, installation, reconstruction, operation, maintenance, repair, replacement, modification, and removal of water mains and related fixtures, equipment, and appurtenances through certain real property in Green Township, Hamilton County, Ohio, as more particularly depicted and described on the plat entitled Easement Plat WSL 3689 Old Stone Ridge Easement No. E-1100, as recorded in Plat Book 493, Page 6, Hamilton County, Ohio Recorder's Office, and incorporated herein by reference, is hereby accepted and confirmed. The real property encumbered by the public utility easement is more particularly described as follows:

Situated in Section 14, Town 4, Entire Range 1, Sycamore Township, City of Deer Park, Hamilton County, Ohio, and being more particularly described as follows:

Lying upon portions of dedicated but not yet accepted portions of South Road and Old Stone Ridge rights-of-way, and parts of Lots 1, 2, 3, 4, 5, 6, 7, 8, 9, 10, 11, and 13 of the Old Stone Ridge Subdivision, as recorded in Plat Book 495, Pages 74-75, Hamilton County, Ohio Records.

Section 2. That the City Solicitor shall cause an authenticated copy of this ordinance to be recorded in the Hamilton County, Ohio Recorder's Office.

Section 3. That the proper City officers and officials are authorized to take all necessary and proper actions to carry out the provisions of this ordinance.

Section 4. That this ordinance shall take effect and be in force from and after the earliest period allowed by law.

Passed:	, 2024	
		Aftab Pureval, Mayor
Attest:		
Clerk		



March 6, 2024

To: Mayor and Members of City Council 202400680

From: Sheryl M.M. Long, City Manager

Subject: Ordinance Accepting and Confirming the Grant of a Public Utility Easement at

Spencer Avenue Water Main Easement E-111 (WSL 3539)

Attached is an Ordinance captioned:

ACCEPTING AND CONFIRMING the grant of a public utility easement in favor of the City of Cincinnati for water mains and related fixtures, equipment, and appurtenances through certain real property in Sycamore Township, Hamilton County, Ohio in accordance with the plat entitled Spencer Avenue Water Main Easement E-1111 (WSL 3539), as recorded in Plat Book 498, Page 90, Hamilton County, Ohio Recorder's Office.

The above easement is being granted to the City of Cincinnati by David Andrew Schatzley and Kenwood Office Park, LLC, an Ohio limited liability company, for water mains and related fixtures, equipment, and appurtenances through certain real property in Sycamore Township, Hamilton County, Ohio. The easement has been examined and approved as to its technical features by the Greater Cincinnati Water Works Chief Engineer.

The Administration recommends passage of this Ordinance.

cc: Cathy B. Bailey, Executive Director, Greater Cincinnati Water Works

ACCEPTING AND CONFIRMING the grant of a public utility easement in favor of the City of Cincinnati for water mains and related fixtures, equipment, and appurtenances through certain real property in Sycamore Township, Hamilton County, Ohio in accordance with the plat entitled Spencer Avenue Water Main Easement E-1111 (WSL 3539), as recorded in Plat Book 498, Page 90, Hamilton County, Ohio Recorder's Office.

WHEREAS, David Andrew Schatzley and Kenwood Office Park, LLC, an Ohio limited liability company, have granted a public utility easement in favor of the City of Cincinnati for water mains and related fixtures, equipment, and appurtenances through certain real property located in Sycamore Township, Hamilton County, Ohio, as more particularly depicted and described on the plat entitled Spencer Avenue Water Main Easement E-1111 (WSL 3539), as recorded in Plat Book 498, Page 90, Hamilton County, Ohio Recorder's Office ("Easement Plat"); and

WHEREAS, the Greater Cincinnati Water Works Chief Engineer has examined and approved the Easement Plat as to its technical features and found it to be correct; and

WHEREAS, based on the foregoing, the City Manager, upon consultation with the Greater Cincinnati Water Works, recommends that Council accept and confirm the acceptance of the aforementioned public utility easement; now, therefore,

BE IT ORDAINED by the Council of the City of Cincinnati, State of Ohio:

Section 1. That the public utility easement granted by David Andrew Schatzley and Kenwood Office Park, LLC, an Ohio limited liability company, to the City of Cincinnati for the construction, installation, reconstruction, operation, maintenance, repair, replacement, modification, and removal of water mains and related fixtures, equipment, and appurtenances through certain real property in Sycamore Township, Hamilton County, Ohio, as more particularly depicted and described on the plat entitled Spencer Avenue Water Main Easement E-1111 (WSL 3539), as recorded in Plat Book 498, Page 90, Hamilton County, Ohio Recorder's Office, and incorporated herein by reference, is hereby accepted and confirmed. The real property encumbered by the public utility easement is more particularly described as follows:

Tract I

Situate in Section 14, Town 4, Entire Range 1, Miami Purchase, Sycamore Township, Hamilton County, Ohio, and being part of the former right of way of Spencer Avenue 50.00 feet in width, as vacated by the Board of County Commissioners of Hamilton County, Ohio by Resolution dated August 25, 2022, recorded on September 21, 2022, in Official Record 14756, Page 788, Hamilton County, Ohio Recorder's Office, and being more particularly described as follows:

Commencing at a set 5/8" iron pin in the west right of way of Pine Road (50.00 R/W) and the south line of said Spencer Avenue, Also being the Northeast corner of a 1.8537-acre tract, as conveyed to Lucke Land, LLC as recorded in O.R. 14614, Page 1935 of the Hamilton County Recorder's Office;

Thence with the west right of way line said Pine Road, North 02° 50' 00" East, 25.00 feet to a set 5/8" iron pin at the TRUE POINT of BEGINNING;

Thence through said Spencer Avenue, along the following two (2) courses and distances:

- 1) North 87° 10' 00" West, 190.00 feet to a set 5/8" iron pin;
- 2) North 02° 50' 00" East, 25.00 feet to a set 5/8" iron pin in the north right of way line of said Spencer Avenue, and the southwest corner of land as conveyed to David A. Schatzley by deed O.R. 14472, Page 3739 of the Hamilton County Recorder's Office;

Thence with the north right of way line of said Spencer Avenue, South 87° 10' 00" East, 190.00 feet to a set 5/8" iron pin in the west right of way line said Pine Road;

Thence with the west right of way of said Pine Road, South O2° 50' 00" West 25.00 feet to the TRUE POINT of BEGINNING.

The above description was prepared by McGill Smith Punshon, Inc., under the direction of Louis J. Hanser, Ohio Registration No. 7843. Bearings are based on Plat Book 419, Page 4 of the Plat Records, Hamilton County, Ohio Recorder's Office.

Tract II

Situate in Section 14, Town 4, Entire Range 1, Miami Purchase, Sycamore Township, Hamilton County, Ohio, and being part of the former right of way of Spencer Avenue 50.00 feet in width, as vacated by the Board of County Commissioners of Hamilton County, Ohio by Resolution dated August 25, 2022, recorded on September 21, 2022, in Official Record 14756, Page 788, Hamilton

County, Ohio Recorder's Office, and being more particularly described as follows:

BEGINNING at a set 5/8" iron pin in the west right of way of Pine Road (50.00 R/W) and the south line of said Spencer Avenue, Also being the Northeast corner of a 1.8537-acre tract, as conveyed to Lucke Land, LLC, as recorded in O.R. 14614, Page 1935 of the Hamilton County Recorder's Office;

Thence with the south right of way line of said Spencer Avenue, North 87° 10′ 00″ West, 190.00 feet to a set 5/8″ iron pin;

Thence through said Spencer Avenue the following two (2) courses and distances:

- 1) North 02° 50' 00" East, 25.00 feet to set 5/8" iron pin;
- 2) South 87° 10' 00" East, 190.00 feet to a set 5/8" iron pin in the west right of way line of said Pine Road;

Thence with the west right of way of said Pine Road, South 02° 50' 00" West 25.00 feet to the POINT of BEGINNING.

The above description was prepared by McGill Smith Punshon, Inc., under the direction of Louis J. Hanser, Ohio Registration No. 7843. Bearings are based on Plat Book 419, Page 4 of the Plat Records, Hamilton County, Ohio Recorder's Office.

Section 2. That the City Solicitor shall cause an authenticated copy of this ordinance to be recorded in the Hamilton County, Ohio Recorder's Office.

Section 3. That the proper City officers and officials are authorized to take all necessary and proper actions to carry out the provisions of this ordinance.

Section 4. That this ordinance shall take effect and be in force from and after the earliest period allowed by law.

Passed:	, 2024	
		Aftab Pureval, Mayor
Attest:Clerl		



Date: March 6, 2024

To: Mayor and Members of City Council

From: Sheryl M. M. Long, City Manager

202400696

Subject: Liquor License - NEW

FINAL RECOMMENDATION REPORT

OBJECTIONS: None

This is a report on a communication from the State of Ohio, Division of Liquor Control, advising of a permit application for the following:

APPLICATION: 2971333 PERMIT TYPE: NEW CLASS: D5J

NAME: FURTHER CONCEPTS

& INVESTORS LLC

DBA: NONE LISTED

1207 MAIN ST

CINCINNATI OH 45202

As of today's date, the Department of Buildings & Inspections has declined comment with their investigation.

On February 1, 2024, the Over-the-Rhine Community Council was notified of this application and do not object.

Police Department Approval

David M. Laing, Assistant City Prosecutor
Law Department - Recommendation

☐ Objection ☐ No Objection

MUST BE RECEIVED BY OHIO DIVISION OF LIQUOR CONTROL BY: March 26, 2024



March 6, 2024

To: Mayor and Members of City Council

202400698

From: Sheryl M.M. Long, City Manager

Subject: Emergency Ordinance - Tax Increment Financing Exemption

for 221 E. Fourth Street (Atrium II)

Attached is an Emergency Ordinance captioned:

DECLARING improvements to certain real property located at 221 E. Fourth Street in the Central Business District of Cincinnati, to be a public purpose and exempt from real property taxation for a period of thirty years pursuant to Ohio Revised Code Section 5709.41; and **AMENDING** Ordinance No. 412-2002, passed on December 18, 2002, as amended, to remove such real property from the operation of that ordinance.

BACKGROUND

Atrium II is an office building located at 221 E. 4th Street in the Central Business District. The building was constructed in 1984 and represents one half of the larger Atrium office complex. With its sister property, Atrium I, located at 201 E. 4th Street, the complex contains roughly 1.2 million square feet of office and retail space, making it the largest office space in the city.

In 1982, prior to the construction of Atrium II, the City of Cincinnati entered the property's chain of title for the purpose of urban redevelopment. Since 1987, Atrium II has been privately owned. The building's current owner, Acabay Atrium Two, LP, has been in possession of the property since 2018. Atrium II's sister property, Atrium I, is owned by Acabay Atrium One, LP, and has been in the company's possession since 2019. The Atrium I property has always been under private ownership. The two companies respectively are subsidiaries of Acabay Inc., ("Acabay") based out of Colchester, Vermont.

Like most cities across the country, Cincinnati has experienced an unprecedented shift in the office market. With many now working on hybrid or fully remote schedules, the demand for office space has decreased dramatically. The Atrium complex has not been immune to this market shift. As a result, the building's owner has been exploring the potential redevelopment of Atrium I. As proposed, the project would result in roughly \$47 million in investment and 205 new residential units.

The .41 TIF Ordinance being considered today initiates necessary legal review for this development project. Further City Council deliberation and approval will be required for this redevelopment project to proceed. In summary, this .41 TIF Ordinance does not obligate the developer to place in service the 205 new residential units or invest \$47 million. However, it does allow the project to proceed with predevelopment planning and other necessary due diligence that may lead to the redevelopment described above.

Ohio Revised Code 5709.41 TIF Exemption Acabay Atrium Two, LP – Atrium II Page 2 of 3

LEGAL CONTEXT

With interest rates and the cost of construction rising, developers and municipalities have been forced to get creative to finance projects. The potential redevelopment of Atrium I is one such project.

With the City of Cincinnati having entered the chain of title for Atrium II in 1982 for urban redevelopment purposes, a unique opportunity for financing redevelopment has presented itself. Under State law, a municipality may establish an Ohio Revised Code Section 5079.41 Project TIF (".41 TIF") on a property **only** if they have held title to the property prior to the passage of an ordinance establishing the .41 TIF.

Importantly, the property's base value for the purpose of the .41 TIF is established when the City enters the property's chain of title for urban redevelopment purposes.

With the City having entered the chain of title for Atrium II in 1982 for urban redevelopment purposes, prior to the construction of the existing Atrium II building, the property <u>may</u> be eligible for a significantly lower base .41 TIF value. This would allow for any .41 TIF placed on the property to generate a significantly higher "increment", which would return to the City of Cincinnati in the form of a service payment made by the property owner. This is because the .41 TIF increment would be capturing all improvements made to the property after 1982, including the Atrium II building itself, which was built in 1984. Thus, the entire value of the building would be considered an "improvement" to the property.

To allow for Atrium II's .41 TIF value to revert to the property's 1982 value, Acabay must pursue a base value determination from the State Department of Taxation. The City **must** establish a .41 TIF on the property before Acabay can pursue a base value determination. Should the State allow for the property's .41 TIF value to revert to 1982 value, this would unlock a significant amount of potential financing for any future redevelopment of the Atrium complex.

In the interim, Acabay has agreed to remit all .41 TIF service payments made on Atrium II back to the City of Cincinnati. The City Administration has executed a memorandum of understanding with Acabay that outlines this agreement.

POTENTIAL FUTURE APPLICATIONS

If the State makes a favorable base value determination for Atrium II, it will set a precedent that would allow for the City to establish .41 TIFs on other properties where it previously entered the chain of title for urban redevelopment purposes. This would unlock critical financing for future redevelopment projects city-wide, as there would be a basis for the State allowing higher incremental value to be generated by a .41 TIF.

Ohio Revised Code 5709.41 TIF Exemption Acabay Atrium Two, LP – Atrium II Page 3 of 3

Unlocking this tool also unlocks future redevelopment projects that otherwise would not be able to move forward.

DEVELOPER INFORMATION

Acabay, Inc. was founded in 1995 by Frank J. Motter. The company specializes in the construction, leasing, and management of office buildings in the greater Burlington, Vermont area. Recently, the company has expanded into Ohio and Michigan. Mr. Motter has over 40 years of experience as a real estate developer, owner, and manager in Quebec, Vermont, Michigan, and Ohio. He currently serves as the Chairman of the Board of Directors for Acabay. He is also the founder and President of Frank J. Motter Construction, based in Longueuil, Quebec. Frank J. Motter Construction specializes in the construction, leasing, and management of office and industrial buildings in the greater Montreal area. The majority of the company's industrial portfolio was sold to the Cominar REIT in 2013 for \$150 million.

RECOMMENDATION

The Administration recommends approval of this Emergency Ordinance.

Copy: Markiea L. Carter, Director, Department of Community & Economic Development

EMERGENCY

ZDS

- 2024

DECLARING improvements to certain real property located at 221 E. Fourth Street in the Central Business District of Cincinnati to be a public purpose and exempt from real property taxation for a period of thirty years pursuant to Ohio Revised Code Section 5709.41; and **AMENDING** Ordinance No. 412-2002 to remove such real property from the operation of that ordinance.

WHEREAS, the City entered into a Memorandum of Understanding dated February 12, 2024 (the "MOU") with Acabay Atrium One, L.P. and Acabay Atrium Two, L.P. (together, "Developer"), pertaining to the potential redevelopment of an office tower into dense multi-family housing (the "Project"), on certain real property owned by Developer and located at 201 E. Fourth Street in Cincinnati, commonly known as Atrium I; and

WHEREAS, Developer also owns a neighboring tower located at 221 E. Fourth Street in Cincinnati, commonly known as Atrium II, which property is more particularly described on Attachment A hereto (the "Exempt Property"); and

WHEREAS, the City is in the process of reviewing Developer's financial assistance application for the potential Project; and

WHEREAS, if the City determines to incentivize the Project, a potential source of financial assistance could be from service payments in lieu of taxes collected pursuant to a tax increment financing exemption on the Exempt Property, created by the City pursuant to Ohio Revised Code ("R.C.") Section 5709.41 (the "Exemption"); and

WHEREAS, in order to determine what level of financial assistance to the Project is even possible, the Administration through the Department of Community and Economic Development ("DCED") recommends creating the Exemption, with the understanding that the City is entitled to retain all service payments in lieu of taxes until such time as the City enters into a development agreement with Developer relating to the Project; and

WHEREAS, pursuant to the MOU, and subject to further approvals by Council and the Administration, the City intends to enter into a development agreement with Developer to (i) create and/or preserve jobs and improve the economic welfare of the people of the City, consistent with Section 13 of Article VIII of the Ohio Constitution, and (ii) increase the availability of quality housing, consistent with Section 16 of Article VIII of the Ohio Constitution; and

WHEREAS, pursuant to Ordinance No. 296-1982, passed on July 8, 1982, Council approved and adopted the Cincinnati 2000 Plan as an urban renewal plan for the Central Business District of Cincinnati, which plan has been amended from time to time (as amended, the "CBD Urban Renewal Plan"); and

WHEREAS, in furtherance of such urban redevelopment and pursuant to Article XVIII, Section 3 of the Ohio Constitution; the Charter and ordinances of the City; Plan Cincinnati; and the CBD Urban Renewal Plan, the City of Cincinnati acquired fee title to the Exempt Property and the City conveyed fee title of the Exempt Property to a third party in support of redevelopment activities; and

WHEREAS, the Exempt Property is located within the boundaries of the District 2 – Downtown South/Riverfront District Incentive District, which was created by Ordinance No. 412-2002, passed by Council on December 18, 2002, as subsequently amended (the "TIF District Ordinance"); and

WHEREAS, in order to effectuate the Exemption and in accordance with R.C. Section 5709.916(E), the City desires to amend the TIF District Ordinance to exclude the Exempt Property; and

WHEREAS, R.C. Sections 5709.41, 5709.42, and 5709.43 provide that Council may, in furtherance of its redevelopment activities: (i) declare by ordinance to be a public purpose any Improvement (as defined in R.C. Section 5709.41) to a parcel of real property and thereby authorize the exemption of such Improvement from real property taxation for a period of time if (a) the City held fee title to the parcel at any time prior to the adoption of the ordinance, and (b) the parcel is leased, or the fee of the parcel is conveyed, to any person either before or after the adoption of the ordinance; (ii) require the payment of service payments in lieu of taxes by the owner or owners of the parcel; and (iii) establish an urban redevelopment tax increment equivalent fund for the deposit of those service payments; and

WHEREAS, DCED estimates that the Exemption could provide an annual net benefit to Developer in an amount greater than \$100,000 in the event the City and Developer enter into a development agreement related to the Exemption provided for herein; and

WHEREAS, the City has determined that it is necessary and appropriate, in furtherance of the City's redevelopment activities, and in the best interests of the City, to provide for exemption of the Improvement to the Exempt Property from real property taxation, and for the payment of semiannual service payments in lieu of taxes with respect to the Exempt Property, pursuant to R.C. Sections 5709.41 through 5709.43; now, therefore,

BE IT ORDAINED by the Council of the City of Cincinnati, State of Ohio:

Section 1. That, pursuant to and in accordance with the provisions of Ohio Revised Code ("R.C.") Section 5709.41, Council hereby declares that 100 percent of the increase in the assessed value of the Improvement (as defined in R.C. Section 5709.41) on the real property located at 221 E. Fourth Street in Cincinnati, which property is more particularly described on Attachment A to this ordinance (the "Exempt Property"), is a public purpose and exempt from real property

taxation, commencing on the effective date of this ordinance and ending after the Improvement has been exempted from real property taxation for thirty years, or on the date on which the City can no longer require service payments to be paid on the Improvement, all in accordance with the requirements of R.C. Sections 5709.41 through 5709.43 (the "Exemption").

Section 2. That Council hereby confirms, pursuant to and in accordance with the provisions of R.C. Section 5709.42, that the owners from time to time of all or any portion of the Exempt Property shall be required to pay service payments in lieu of taxes ("Service Payments"), with respect to the Improvement to the Exempt Property.

Section 3. That any and all Service Payments received by the City shall be deposited into Fund No. 763, Urban Redevelopment Tax Increment Equivalent Fund II, established by Ordinance No. 217-2015 (the "Fund Ordinance").

Section 4. That Council hereby confirms, pursuant to and in accordance with the provisions of R.C. Section 5709.43, that the Service Payments shall be applied in accordance with the Fund Ordinance.

Section 5. That, to facilitate the redevelopment project, Council hereby authorizes the City Manager, upon request of and in consultation with the property owner, to prepare (or cooperate in the preparation of) and file an application for the Exemption.

Section 6. That Council hereby confirms that the obligation of the owner or owners of the Exempt Property to pay Service Payments is a covenant running with the land and is subject to that certain Tax Incentive Agreement between the Board of Education of the Cincinnati City School District and the City, effective as of April 28, 2020.

Section 7. That Ordinance No. 412-2002, passed on December 18, 2002, as subsequently amended (the "TIF District Ordinance"), is hereby amended to remove the Exempt Property from the property tax exemption area created thereby.

Section 8. That the TIF District Ordinance, except as amended herein, shall remain in full force and effect.

Section 9. That the proper City officials are hereby authorized to take all necessary and appropriate actions to fulfill the terms of this ordinance, including, without limitation, executing any and all ancillary agreements and other documents.

Section 10. That, pursuant to R.C. Section 5709.41(E), the Clerk of Council is hereby directed to deliver a copy of this ordinance to the Director of the State of Ohio Department of Development ("ODOD"), 77 South High Street, 29th Floor, Columbus, Ohio 43215, within fifteen days after its passage, and that, on or before March 31 of each year that the Exemption remains in effect, the City Manager is authorized to prepare and submit to the Director of ODOD the status report required under R.C. Section 5709.41(E).

Section 11. That it is hereby found and determined that all formal actions of Council concerning and relating to the passage of this ordinance were taken in an open meeting of this Council, and that all deliberations of Council and of any of its committees that resulted in such formal action were taken in meetings open to the public, in compliance with all legal requirements, including R.C. Section 121.22.

Section 12. That this ordinance shall be an emergency measure necessary for the preservation of the public peace, health, safety, and general welfare and shall, subject to the terms of Article II, Section 6 of the Charter, be effective immediately. The reason for the emergency is

Attest:	
	Aftab Pureval, Mayor
Passed:	
possible time, for the economic welfare of the peo	ople of the City of Cincinnati.
to enable the redevelopment activities related to t	the Exempt Property to commence at the earlies

Legal Description

Address: 221 East Fourth Street

Parcel No.: 083-0003-0036-00

PARCEL 1 (Fee):

Situated in the City of Cincinnati, County of Hamilton and State of Ohio:

And known as including part of Inlots 61 and 63, as recorded in Deed Book E-2, Pages 62 through 66, of the Hamilton County, Ohio Records;

Lots 223, 224, 225, 226, and 227 of Hugh Moore's Subdivision of Inlot 62;

Lots 1, 2, 3 and 4 of D. K. Estes Estate, as recorded in Plat Book 18, Page 602 of the Common Pleas Court Records;

And part of vacated Hammond Street;

And more particularly described pursuant to a boundary survey recorded in Plat Book 243, Page 37 of the Hamilton County, Ohio Records as follows:

Beginning at the Intersection of the Southerly line of Fourth Street (66 feet wide) with the Westerly line of Sycamore Street (66 feet wide);

Thence South 15 deg. 26' East, along the Westerly line of Sycamore Street a distance of 260.34 feet;

Thence Southwestwardly on a curved line deflecting to the right with a radius of 32 feet, a distance of 28.93 feet (Chord of said curve bears South 49 deg. 05' 15" West, a distance of 27.95 feet);

Thence South 74 deg. 59' West, a distance of 104.36 feet;

Thence Southwestwardly on a curved line deflecting to the left with a radius of 46 feet, a distance of 24.49 feet (chord of said curve bears South 59 deg. 44' West, a distance of 24.20 feet);

Thence North 88 deg. 36' 51" West, a distance of 9.50 feet;

Thence Northwestwardly on a curved line deflecting to the left with a radius of 56 feet, a distance of 18.86 feet (Chord of said curve bears North 47 deg. 11' 28" West, a distance of 18.77 feet);

Thence Northwestwardly on a curved line deflecting to the left with a radius of 112 feet, a distance of 60.72 feet (Chord of said curve bears North 72 deg. 21' 56" West, a distance of 59.98 feet);

Thence North 15 deg. 32' West, a distance of 50.37 feet;

DESCRIPTION ACCEPTABLE HAMILTON COUNTY ENGINEER

Thence North 74 deg. 40' East, a distance of 33.68 feet;

Thence North 15 deg. 31' 45" West, a distance of 177.39 feet to the Southerly line of Fourth Street;

Thence along the Southerly line of Fourth Street, North 75 deg. 31' East, a distance of 6.00 feet and North 74 deg. 57' East, a distance of 182.92 feet to the place of beginning.

PARCEL 2 (easement):

TOGETHER WITH the easement estates and rights under a certain Deed of Easement recorded in Deed Book 4241, Page 1391, of the Hamilton County, Ohio Records.

PARCEL 3 (easement):

TOGETHER WITH the easement estates and rights under a certain Easement and Maintenance Agreement recorded in Deed Book 4327, Page 1915 of the Hamilton County Records.

PARCEL 4 (easement):

TOGETHER WITH the easement estates and rights under a certain Fourth Street Walkway Agreement and Right of Entry recorded in OR Book 6917, Page 424 of the Hamilton County Records.

PARCEL 5 (easement):

TOGETHER WITH the easement estates and rights under a certain Grant of Easement recorded in OR Book 8398, Page 1533, of the Hamilton County Records.



March 6, 2024

To: Mayor and Members of City Council 202400699

From: Sheryl M. M. Long, City Manager

Subject: Ordinance - Police: FY 2023 Ohio Drug Law Enforcement Grant

Attached is an Ordinance captioned:

AUTHORIZING the City Manager to apply for, accept, and appropriate a grant of up to \$135,030.86 from the FY 2023 Ohio Drug Law Enforcement Fund through the Ohio Department of Public Safety, Office of Criminal Justice Services to provide resources for personnel costs related to investigations conducted pursuant to Title III of the Federal Omnibus Crime Control and Safe Streets Act of 1968; and **AUTHORIZING** the Director of Finance to deposit the grant funds into Law Enforcement Grant Fund 368, Project Account No. 24ODLE.

This Ordinance authorizes the City Manager to apply for, accept, and appropriate a grant of up to \$135,030.86 from the FY 2023 Ohio Drug Law Enforcement Fund through the Ohio Department of Public Safety (ODPS), Office of Criminal Justice Services (OCJS) to provide resources for personnel costs related to investigations pursuant to Title III of the Federal Omnibus Crime Control and Safe Streets Act of 1968, which establishes procedures for lawful electronic surveillance. This Ordinance also authorizes the Director of Finance to deposit the grant funds into Law Enforcement Grant Fund 368, Project Account No. 24ODLE.

Electronic surveillance is cost-intensive, progressive, and requires tremendous amounts of manpower. These grant resources will supplement Cincinnati Police Department (CPD) resources to aid in the disruption and dismantling of drug trafficking organizations operating in Cincinnati, thereby reducing illicit drug distribution, decreasing overdoses and overdose fatalities, and reducing drug-related violence and crime.

The City has already applied for the grant, but no grant funds will be accepted without approval by Council.

The grant requires matching resources of \$44,976.68. This match will be provided from CPD investigators' on-duty time. There are no new FTEs/full time equivalents associated with this grant.

Acceptance of this grant is in accordance with the "Live" goal to "[c]reate a more livable community" as described on pages 156-163 of Plan Cincinnati (2012).

The Administration recommends passage of this Ordinance.

cc: Andrew Dudas, Budget Director Karen Alder, Finance Director THE CINCIND AND ADDRESS OF THE PERSON OF THE

Attachment

AUTHORIZING the City Manager to apply for, accept, and appropriate a grant of up to \$135,030.86 from the FY 2023 Ohio Drug Law Enforcement Fund through the Ohio Department of Public Safety, Office of Criminal Justice Services to provide resources for personnel costs related to investigations conducted pursuant to Title III of the Federal Omnibus Crime Control and Safe Streets Act of 1968; and **AUTHORIZING** the Director of Finance to deposit the grant funds into Law Enforcement Grant Fund 368, Project Account No. 24ODLE.

WHEREAS, there is a grant of up to \$135,030.86 available from the Ohio Department of Public Safety, Office of Criminal Justice Services to fund personnel costs related to investigations conducted pursuant to Title III of the Federal Omnibus Crime Control and Safe Streets Act of 1968, which establishes procedures for lawful electronic surveillance; and

WHEREAS, electronic surveillance is cost-intensive, progressive, and requires a tremendous amount of employee time; and

WHEREAS, this grant will supplement Cincinnati Police Department ("CPD") resources to aid in the disruption and dismantling of drug trafficking organizations operating in Cincinnati, thereby reducing illicit drug distribution, decreasing overdoses and overdose fatalities, and reducing drug-related violence and crime; and

WHEREAS, the City has already applied for the grant, but no grant funds will be accepted without approval by Council; and

WHEREAS, this grant requires an in-kind match of up to \$44,976.68 in value, which will be provided from CPD investigators' on-duty time; and

WHEREAS, there are no new FTEs/full time equivalents associated with this grant; and

WHEREAS, acceptance of this grant is in accordance with the "Live" goal to "[c]reate a more livable community" as described on pages 156-163 of Plan Cincinnati (2012); now, therefore,

BE IT ORDAINED by the Council of the City of Cincinnati, State of Ohio:

Section 1. That the City Manager is authorized to apply for, accept, and appropriate a grant of up to \$135,030.86 from the FY 2023 Ohio Drug Law Enforcement Fund through the Ohio Department of Public Safety, Office of Criminal Justice Services to provide resources for

personnel costs related to investigations conducted pursuant to Title III of the Federal Omnibus Crime Control and Safe Streets Act of 1968.

Section 2. That the Director of Finance is authorized to deposit the grant resources into Law Enforcement Grant Fund 368, Project Account No. 24ODLE.

Section 3. That the proper City officials are authorized to do all things necessary and proper to carry out the terms of the grant and Sections 1 and 2.

Section 4. That this ordinance shall take effect and be in force from and after the earliest period allowed by law.

Passed:		, 2024		
			Aftab Pureval, Mayor	
Attest:	Clerk			



March 6, 2024

To: Mayor and Members of City Council

202400729

From: Sheryl M.M. Long, City Manager

Subject: Emergency Ordinance - Amended and Restated Lease for real

property at 21 East Fifth Street (Westin Hotel)

Attached is an Emergency Ordinance captioned:

AUTHORIZING the City Manager to execute an Amended and Restated Lease Agreement with Host Cincinnati Hotel LLC, the lessee under an existing lease concerning property commonly known as the Westin Hotel Cincinnati located at the southeast corner of Vine and Fifth Streets in the Central Business District, to extend the lease term, reallocate real property tax liabilities, modify certain rent obligations, and to grant the lessee a right of first offer to purchase the City's interest in the real property.

STATEMENT

The continuous operation of Westin Hotel in downtown Cincinnati is essential to maintain a healthy hotel room supply and support the city's many entertainment assets. Additionally, a high-quality hotel in the heart of our business district benefits residents by increasing tourist's spending within city-limits instead of regional alternatives.

BACKGROUND/CURRENT CONDITIONS

The property located at 21 E. Fifth Street has operated as the Westin Hotel Cincinnati since 1981. The City of Cincinnati (the "City") has an existing lease dated May 19, 1978, by and between the City of Cincinnati and Fountain Square Hotel Corporation, for the real property, building improvements and appurtenances. The agreement has since been amended, modified, supplemented, and restated. The purpose of the new Amended and Restated Lease is to extend the term and update various terms of the existing lease.

The existing lease between the City and Fountain Square Hotel Corporation had an initial lease term of 65-years with three 10-year renewal options. As of 2024 the lease had 19 years remaining in the initial lease, or 49 years overall with the three extensions. The lease was also structured as a gross lease, with the City paying the annual tax liability for the property.

The Amended and Restated Lease was approved by the Cincinnati Planning Commission during their regularly scheduled meeting on March 21, 2023.

LEASE UPDATES

There is no project associated with this item. The purpose of this item is to update the terms of the existing lease.

Under the proposed Amended and Restated Lease, the City of Cincinnati and Fountain Square Hotel Corporation will enter an initial term of 70 years and three 10-year renewal options — potential expiration date is 2124. This new term creates an effective 50-year extension. This updated lease allows for cost savings to be realized by the City by reallocating the real property tax liabilities and ensures the continuous operation of an industry-rated upper-upscale hotel during the extended term.

The lease will change to a Net lease, with the tenant paying their portion of the real estate taxes. The City will also collect a base rent starting at \$0.00 for the first fiscal year after the effective date, \$25,000 annually for the second and third years, \$50,000 annually for the third and fourth years, and \$100,000 annually thereafter. Commencing the seventh fiscal year, base rent will be increased annually as it is indexed to the Consumer Price Index commencing. In addition to the base rent, the lease also includes Additional Rent that is equal to ten percent (10%) of the Adjusted Net Operating Profit in excess of the Adjusted Net Operating Profit Hurdle of \$9,000,000.

DEVELOPER INFORMATION

Host Cincinnati Hotel, LLC, formerly Starwood Cincinnati, CMBS I, LLC, is the current lessee and operator of the Westin Hotel Cincinnati. Host Cincinnati Hotel, LLC is a subsidiary of Host Hotels & Resorts, Inc. Host Hotels & Resorts, Inc. is the largest lodging real estate investment trust (REIT) and one of the largest owners of luxury and upper-upscale hotels. Host was incorporated as a Maryland corporation in 1998 and operates as a self-managed and self-administered REIT.

RECOMMENDATION

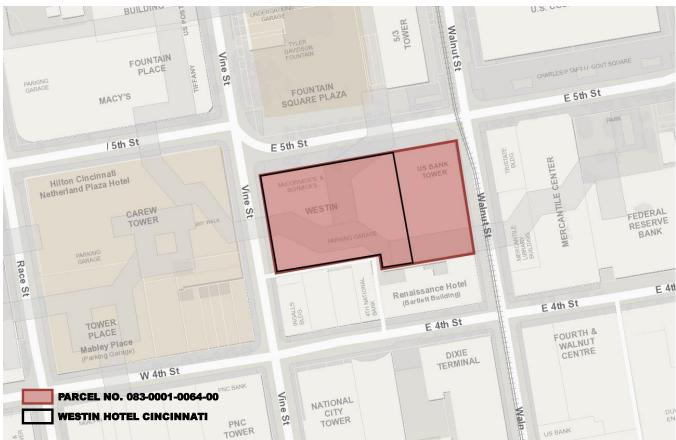
The Administration recommends approval of this Emergency Ordinance.

Attachment: Project Image and Site Map

Copy: Markiea L. Carter, Director, Department of Community & Economic Development

Project Image and Site Map





EMERGENCY

CHM

- 2024

AUTHORIZING the City Manager to execute an Amended and Restated Lease Agreement with Host Cincinnati Hotel LLC, the lessee under an existing lease concerning property commonly known as the Westin Hotel Cincinnati located at the southeast corner of Vine and Fifth Streets in the Central Business District, to extend the lease term, reallocate real property tax liabilities, modify certain rent obligations, and to grant the lessee a right of first offer to purchase the City's interest in the real property.

WHEREAS, the City of Cincinnati owns the land and other interests in certain real property located at the southeast corner of Vine and Fifth Streets in the Central Business District of Cincinnati ("Property"), which Property is under the management of the Department of Community and Economic Development ("DCED"); and

WHEREAS, the City and Host Cincinnati Hotel LLC, a Delaware limited liability company ("Lessee"), are parties to a Lease Agreement dated May 19, 1978, authorized by Ordinance No. 03-1978 ("Existing Lease"), according to which the City has granted a leasehold interest and other appurtenant rights in and to airspace above an approximately 54,473 square-foot portion of the Property ("Leased Premises") for an initial 65-year term, with three successive 10-year renewal options; and

WHEREAS, the City and Lessee desire to amend and restate the terms of the Existing Lease as more particularly described in the Amended and Restated Lease Agreement attached as Attachment A to this ordinance and incorporated herein by reference ("Amended and Restated Lease"), including (i) modifications to the lease term, resulting in an extension of Lessee's leasehold interest for up to an additional 50 years, (ii) the transfer of liability for the payment of real property taxes levied against the land under the Leased Premises from the City to Lessee, (iii) modify rent obligations, as more particularly described in the Amended and Restated Lease, and, (iv) a grant to Lessee of a right of first offer to purchase the City's interest in the Leased Premises; and

WHEREAS, the City Manager, in consultation with DCED, has determined that (i) the Leased Premises is not needed for any municipal purpose for the duration of the Amended and Restated Lease, and (ii) leasing the Leased Premises to Lessee is not adverse to the City's retained interest in the Leased Premises or the Property; and

WHEREAS, the City's Real Estate Services Division has determined by an appraisal by a professional appraisal that the fair market rental value of the Leased Premises is approximately \$400,000 per year; however, following an arms-length negotiation between the City and Lessee, the City is agreeable to lease the Leased Premises to Lessee for less than the estimated fair market rental value for the base rent and additional rent provisions, subject to annual escalation, as more particularly detailed in Amended and Restated Lease, because the City will receive benefits that equal or exceed the estimated fair market value of the Leased Premises through the cost savings to be realized by the City by shifting liability for the payment of real property taxes

levied against the land under the Leased Premises from the City to Lessee, and the inclusion of an operating covenant ensuring the continuous operation of an industry-rated upper-upscale hotel at the Leased Premises for the duration of the Amended and Restated Lease, securing employment opportunities and economic activity in the vicinity of the Leased Premises for the term of the Amended and Restated Lease; and

WHEREAS, pursuant to Section 331-5 of the Cincinnati Municipal Code, Council may authorize the lease of City-owned property without competitive bidding in those cases in which it determines that it is in the best interest of the City, and leasing the Leased Premises to Lessee without competitive bidding is in the best interest of the City because (i) Lessee is the current tenant of the Leased Premises under the Existing Lease, (ii) Lessee owns the hotel building constructed thereon for the duration of the Existing Lease, and (iii) the City desires to retain Lessee as a tenant because Lessee has committed to the continuous operation of an industry-rated upper-upscale hotel at the Leased Premises for the term of the Amended and Restated Lease; and

WHEREAS, the City Planning Commission, having the authority to approve the change in the use of City-owned property, approved the lease of the Leased Premises at its meeting on April 21, 2023; now, therefore,

BE IT ORDAINED by the Council of the City of Cincinnati, State of Ohio:

Section 1. That the City Manager is hereby authorized to execute an Amended and Restated Lease Agreement ("Amended and Restated Lease") with Host Cincinnati Hotel LLC, a Delaware limited liability company ("Lessee"), in substantially the form attached as Attachment A to this ordinance and incorporated herein by reference, pursuant to which the City of Cincinnati and Lessee will amend and restate the terms and provisions of that certain Lease Agreement dated May 19, 1978, authorized by Ordinance No. 03-1978, concerning the lease of City-owned real property located at the southeast corner of Vine and Fifth Streets in the Central Business District of Cincinnati containing the hotel building commonly known as the Westin Hotel Cincinnati ("Leased Premises"), as more particularly described in the Amended and Restated Lease.

Section 2. That (i) the Leased Premises is not needed for any municipal purpose for the duration of the Amended and Restated Lease, and (ii) leasing the Leased Premises to Lessee is not adverse to the City's retained interest in the Leased Premises or the City-owned real property.

Section 3. That eliminating competitive bidding in connection with the City's lease of the Leased Premises is in the best interest of the City because (i) Lessee is the City's current tenant under the existing lease, (ii) Lessee owns the hotel building for the duration of the existing lease, and (iii) the City desires to retain Lessee as a tenant because Lessee has committed to the continuous operation of an industry-rated upper-upscale hotel at the Leased Premises for the term of the Amended and Restated Lease.

Section 4. That the fair market value of the lease, as determined by an appraisal by a professional appraisal that the fair market rental value of the Leased Premises is approximately \$400,000 per year; however, following an arms-length negotiation between the City and Lessee, the City is agreeable to lease the Leased Premises to Lessee for less than the estimated fair market rental value for the base rent and additional rent provisions, subject to annual escalation, as more particularly detailed in Amended and Restated Lease, because the City will receive benefits that equal or exceed the estimated fair market value of the Leased Premises through the cost savings to be realized by the City by shifting liability for the payment of real property taxes levied against the land under the Leased Premises from the City to Lessee, and the inclusion of an operating covenant ensuring the continuous operation of an industry-rated upper-upscale hotel at the Leased Premises for the duration of the Amended and Restated Lease, securing employment opportunities and economic activity in the vicinity of the Leased Premises for the term of the Amended and Restated Lease.

Section 5. That the proper City officials are hereby authorized to take all necessary and proper actions to carry out the provisions of this ordinance and to fulfill the terms of the Amended and Restated Lease, including executing any and all ancillary documents associated with the lease, such as amendments or supplements to the Amended and Restated Lease deemed by the City Manager to be in the vital and best interests of the City.

Section 6. That this ordinance shall be an emergency measure necessary for the preservation of the public peace, health, safety, and general welfare and shall, subject to the terms of Article II, Section 6 of the Charter, be effective immediately. The reason for the emergency is the immediate need to allow the City Manager and other proper City officials to take all necessary and proper actions to carry out the provisions of this ordinance to amend and restate the terms and conditions of the existing lease without delay to allow the City to realize the corresponding cost savings and economic and non-economic benefits of the Amended and Restated Lease at the earliest possible time.

Passed:		24
		Aftab Pureval, Mayor
Attest:	Clerk	

Property: 21 E. Fifth Street (Westin Hotel)

AMENDED AND RESTATED LEASE AGREEMENT

This Amended and Restated Lease Agreement ("Lease") is made and entered into on the Effective Date (as defined on the signature page hereof) by and between the CITY OF CINCINNATI, an Ohio municipal corporation, the address of which is 801 Plum Street, Cincinnati, OH 45202 (the "City") and HOST CINCINNATI HOTEL LLC, a Delaware limited liability company, formerly known as Starwood Cincinnati CMBS I LLC, the address of which is 21 East Fifth Street, Cincinnati, Ohio 45202 ("Lessee").

Recitals:

- A. The City owns certain real property located in the Central Business District of Cincinnati, Ohio, generally bounded by East Fifth Street to the north, Walnut Street to the east, Honing Alley to the south, and Vine Street to the west, being more particularly described on Exhibit A (Legal Description-the Property) hereto (the "Property"). The Property is under the management of the City's Department of Community and Economic Development ("DCED").
- B. The City and Lessee are parties to that certain *Lease Agreement* dated May 19, 1978, by and between the City and Fountain Square Hotel Corporation, an Ohio corporation (the "**Original Lessee**"), as amended by a certain *First Amendment of Lease* dated January 24, 1979, as assigned to Cincinnati Plaza Company, an Ohio general partnership, pursuant to a certain *Assignment of Lease* dated January 26, 1979, and a *Corrected Assignment of Lease* dated February 28, 1979, further assigned to Cincinnati Plaza Company, a Delaware corporation, pursuant to a certain *Assignment of Lease* dated May 12, 1995, and further assigned to Starwood Cincinnati CMBS I LLC, a Delaware limited liability company, now known as Host Cincinnati Hotel LLC, a Delaware limited liability company, pursuant to a certain Assignment and Assumption of Lessee's Interest in Ground Lease dated January 27, 1999, and further amended by a *Second Amendment of Lease* dated June 21, 2001 (as amended, the "**Existing Ground Lease**").
- C. Pursuant to the terms of the Existing Ground Lease, the City leased to the Original Lessee an approximately 54,473 square-foot portion of the Property at and above an elevation of 541.67 feet above sea level, as more particularly described on Exhibit B (Legal Description—Leased Premises) hereto, together with all easements, covenants and rights appurtenant thereto (the "Leased Premises") to construct a hotel currently commonly known as the Westin Hotel Cincinnati (the "Leasehold Improvements") abutting and integrated with an office tower constructed by others upon approximately 29,367 square feet of the Property (the "Office Tower Improvements"), along with retail space and a public atrium above City-owned and constructed subsurface improvements, including without limitation, a concrete surface slab above a public subsurface parking garage (the "Fountain Square South Public Parking Garage").
- D. Lessee has petitioned to amend and restate the Existing Ground Lease, which the City is agreeable to on the terms and conditions set forth herein.
- E. The City has determined that the Leased Premises are not needed for any municipal purpose during the term of this Lease.
- F. The fair market rental value of the Leased Premises, as determined by a professional appraisal by the City's Real Estate Services Division, is approximately \$400,000 per year; however, following an arms-length negotiation between the City and Lessee, the City is agreeable to lease the Leased Premises to Lessee for less than the estimated fair market rental value as set forth herein because the City will receive economic and non-economic benefits that equal or exceed the estimated fair market rental value of this Lease through the reallocation of real property tax payment obligations and through the stimulation of economic activity and growth in the vicinity of the Leased Premises.

- G. The City has determined that competitive bidding in connection with the lease of the Leased Premises is impractical and that eliminating competitive bidding is in the best interest of the City because Lessee owns the Leasehold Improvements constructed upon the Leased Premises and Lessee has committed to the continued operation of an upper-upscale hotel (as described in, and subject to the terms of, Section 4(A) hereof) at the Leased Premises, subject to the terms and conditions contained herein.
- H. City Planning Commission, having the authority to approve the change in the use of Cityowned property, approved the City's lease of the Leased Premises to Lessee at its meeting on April 21, 2023.
- I. Cincinnati City Council approved the execution of this Lease by Ordinance No. [___], passed on [___], 2024.

NOW THEREFORE, the City and the Lessee hereby agree as follows:

Grant.

- (A) <u>Grant</u>. On the terms and conditions set forth in this Lease, the City does hereby lease the Leased Premises to Lessee, and Lessee does hereby lease the Leased Premises from the City for the Term established under Section 2 below.
- (B) As-Is Condition. The City makes no representations or warranties to Lessee concerning the physical condition of the Leased Premises or the suitability or fitness of the Leased Premises for the Permitted Use, as defined below. Lessee acknowledges and agrees that it is not relying upon any such representations or warranties from the City. On the Effective Date, Lessee shall accept the Leased Premises in "as is" condition.
- <u>Title Matters</u>. The City is leasing the Leased Premises to Lessee subject to and together with (as the case may be) any and all easements, covenants, restrictions, and other matters of record affecting the Leased Premises, and subject to the rights of all utility companies (e.g., Metropolitan Sewer District, Greater Cincinnati Water Works, Cincinnati Bell, and Duke Energy) to enter upon the Leased Premises to maintain and repair their existing utility lines and facilities. During the Term, Lessee shall not take any actions that would violate any such easements, covenants, restrictions, or rights. Lessee shall not grant any additional easements or otherwise further encumber the City's title to the Leased Premises without the City's prior written consent (not to be unreasonably withheld). However, Lessee shall have the right to grant Permitted Mortgages (defined below) and otherwise encumber Lessee's leasehold interest in the Leased Premises, including granting easements to third parties that automatically terminate upon the expiration or termination of this Lease, without the City's consent, provided such encumbrances do not encumber the City's fee title or reversionary interest. The City shall have the right to grant easements to third parties and to take whatever other actions affecting the Leased Premises as may be deemed reasonably necessary by the City so long as such actions do not materially interfere with Lessee's use of its improvements for the Permitted Uses or otherwise materially impair the rights granted to Lessee under this Lease. The City makes no representations, warranties, or covenants to Lessee concerning the City's title to the Leased Premises, it being the understanding and agreement of the parties that Lessee may, at its expense, obtain title insurance to insure against any title defects.
- (D) <u>City's Right to Enter</u>. The City's employees, agents, and contractors shall have the right to enter upon the Leased Premises, at reasonable times and from time to time, to examine the condition of the Leased Premises, determine Lessee's compliance with the provisions of this Lease, accessing any public utility installations, and for any other proper purpose. The City shall provide 24-hour advance written notice to Lessee before entering the Leased Premises, except that no notice shall be required in the event of an emergency. The City shall use reasonable efforts to avoid disrupting Lessee's business operations and promptly repair any damage to the Leased Premises caused by the City's entry.
- (E) <u>Additional Easements</u>. During the Term (as defined below), the City hereby agrees not to permanently restrict public access to or within the Property, including without limitation to the Fountain

Square South Public Parking Garage without first executing and delivering to Lessee appropriate deeds conveying to Lessee such easements over, under and across the Property as Lessee may reasonably require for access for persons and vehicles to the Leased Premises; *provided*, however, in the case of an emergency, the City may temporarily barricade, close, or otherwise eliminate public access within the Property without granting easement rights to Lessee in advance. In case of an emergency, the City shall use best efforts to provide alternative access rights as soon as possible following the emergency event.

2. Term.

- (A) <u>Initial Term</u>. The initial term of this Lease (the "**Initial Term**") shall commence on the Effective Date and, unless extended or sooner terminated as herein provided, shall continue through December 31, 2094 (the "**Expiration Date**"). All obligations of Lessee under this Lease that have accrued but have not been fully performed as of the end of the Term, including without limitation indemnity obligations, shall survive the expiration or termination of the Term until fully performed.
- (B) Renewal Options (three 10-year options, up to 30 years). Provided Lessee is not in default under this Lease beyond any applicable cure period, at the time it exercises each renewal option, Lessee shall have the option to extend the Term of this Lease for three renewal periods of 10 years each (each such 10-year period being referred to herein a "Renewal Period," and collectively, the "Renewal Periods"), exercisable by giving written notice thereof to the City at least 90 days (but no earlier than 180 days) before the expiration of the initial Term or the then-current Renewal Period. Each renewal shall be on the same terms and conditions as set forth herein (except that, after the third Renewal Period, there shall be no additional renewal options unless agreed to by the parties in a written amendment to this Lease). As used herein, the "Term" of this Lease means the Initial Term and, if applicable, any Renewal Periods.
- 3. Ownership of the Leasehold Improvements. The parties acknowledge and agree that title to the Leasehold Improvements vested in Lessee's predecessors-in-interest upon construction of the Leasehold Improvements and shall remain in Lessee, its successors, and assigns, until the termination of this Lease, by expiration of the Term or otherwise. Upon the termination of this Lease, title to the Leasehold Improvements shall automatically vest in the City free and clear of all liens and encumbrances except [x] those existing before the Effective Date of the Existing Ground Lease, [y] those arising before the Effective Date as to which the City has consented (excluding, however, Permitted Mortgages, as defined below), and [z] those created after the execution of this Lease as to which the City has consented (excluding, however, Permitted Mortgages, as defined below). Upon request of the City, Lessee shall execute and deliver to the City any instrument reasonably required to evidence the vesting of such title in the City.

4. Permitted Use; Alterations; No Liens; Nondiscrimination.

Permitted Use. Throughout the Term, Lessee shall use, operate, manage, and maintain the Leasehold Improvements or shall cause the Leasehold Improvements to be used, operated, managed, and maintained perpetually during the term of this Lease as a hotel, including appropriate ancillary services provided by a hotel, in accordance with the Quality Standards (the "Permitted Use"). As used herein, "Quality Standards" shall mean performance benchmarks and hospitality industry standards equal to or exceeding those of a hotel rated in the "upper upscale" class segment, as determined by STR, Inc., a division of CoStar Group, Inc. If STR, Inc. ceases to exist, ceases to publish hotel class segment ratings, or the parties otherwise no longer deem STR Inc., suitable for the purpose identified herein, then the parties shall mutually agree upon a reputable replacement hospitality industry research and benchmarking organization to replace STR Inc. Lessee shall maintain, or cause to be maintained, at its sole cost and expense, all necessary certifications, licenses, and permits to operate the Leased Premises in accordance with the Permitted Use. Lessee shall not deviate from the Permitted Use without the City's prior written approval. Failure by Lessee during the term of this Lease to perpetually operate, manage, maintain, or otherwise cause the Leasehold Improvements, during the term of this Lease, to be perpetually used, operated, managed, and maintained as a hotel in accordance with the Permitted Use shall constitute an event of default and shall entitle the City to exercise its rights and remedies in accordance with Section 13(A)(ii) hereof, subject to the notice and cure rights therein. Notwithstanding the foregoing, failure by Lessee during the term of this Lease to perpetually (i.e., continuously) operate, manage, maintain, or

otherwise cause the Leasehold Improvements, during the term of this Lease, to be perpetually (i.e., continuously) used, operated, managed, and maintained as a hotel in accordance with the Permitted Use due to activities related to the construction, reconstruction (whether as a result of condemnation, casualty or otherwise), remodeling, or renovation of the Leasehold Improvements for a period not to exceed 36 months (or such longer period as may be agreed upon by the parties in writing) shall not constitute an Event of Default (as defined in Section 13 hereof) or any other default hereunder.

- (B) <u>Legal Requirements</u>. Lessee shall obtain and maintain all necessary licenses and permits and shall operate and maintain the Leased Premises in compliance with all applicable federal, state, and local laws, codes, ordinances, and other governmental requirements (collectively, "**Legal Requirements**").
- (C) <u>Alterations</u>. Lessee shall not make any material alterations to the Leased Premises without the prior written consent of the City, which would alter the (i) structural footers or foundation of the Leasehold Improvements, (ii) the footprint of the Leasehold Improvements, or (iii) permanent alterations to areas comprising easements for public access to, from, and through the Leased Premises in a manner that impairs or unreasonably interferes with the rights of the City or the general public to the full use and enjoyment of such access rights. Lessee shall have the right to make all other alterations to the Leased Premises (including interior alterations) without having to obtain the City's prior consent. All alterations made by Lessee shall be made in a good and workmanlike manner, and in compliance with all Legal Requirements.
- (D) <u>No Liens</u>. If any mechanics' lien or other similar lien is filed against the Leased Premises because of labor or material furnished at Lessee's request, Lessee shall cause the lien to be released or bonded off within thirty (30) days after receiving notification of the filing of such lien.
- (E) <u>Non-Discrimination</u>. Throughout the Term, Lessee, covenants on behalf of itself and its successors and assigns not to discriminate upon the basis of race, color, religion, sex, or national origin in the use or occupancy of the Leased Premises.

5. Rent.

(A) <u>Base Rent</u>. Beginning on the Rent Commencement Date, as defined below, Lessee shall pay the City base rent ("Base Rent") in the amounts calculated in this paragraph. Lessee shall pay Base Rent, payable in equal quarterly installments, prorated monthly for any partial Lease Year, as defined below, at the end of the initial Term, or on a per diem basis for any partial calendar month at the beginning or end of the Term. Quarterly rent installments shall be due and payable, in advance, on the first day of each calendar month of the applicable quarter-year without demand, notice, or set off. Rent shall be payable to the "City of Cincinnati-Treasurer" and mailed to: City of Cincinnati, Department of Community and Economic Development, 805 Central Avenue, Suite 700, Cincinnati, OH 45202, or as otherwise directed by the City in writing. As used herein, the "Rent Commencement Date" is the first day of the calendar year of the first Lease Year of the Initial Term. As used herein, a "Lease Year" shall mean each successive 12-month period following the Rent Commencement Date. As used herein, the "Stub Year" is the partial calendar year during which the Effective Date occurs. (For clarity, the Stub Year shall be included in the Initial Term but shall not be included in the first Lease Year. The first Lease Year shall be January 1, 2025, to and including December 31, 2025). Base Rent for the Stub Year shall be \$0.

(i) <u>Lease Years 1-6</u>. For Lease Years 1-6, annual Base Rent shall be equal to the following amount:

Lease Year	Annual Base Rent	Quarterly Installment
Year 1	\$0	\$0
Year 2	\$25,000	\$6,250
Year 3	\$25,000	\$6,250
Year 4	\$50,000	\$12,500
Year 5	\$50,000	\$12,500
Year 6	\$100,000	\$25,000

- (ii) <u>Lease Year 7 and Subsequent Lease Years</u>. Effective as of the first day of Lease Year 7 and each Lease Year, or portion of a Lease Year, thereafter, the annual Base Rent shall be adjusted to an amount that is equal to the product of multiplying the then-current annual Base Rent of the Lease Year then just ended by a fraction, the numerator of which is the CPI most recently published 60 days prior to the rent adjustment date, and the denominator of which is the CPI most recently published 60 days prior to the commencement of the Lease Year then just ended. "CPI" means the Consumer Price Index, All Urban Consumers, U. S. City Average (1982-1984=100) for the All-Items expenditure published from time to time by the United States Bureau of Labor Statistics. Lessee shall make all CPI rent adjustment computations under this section 4(A)(ii) and shall send written notice of each CPI-based rent adjustment, together with Lessee's computations ("Lessee's Rent Adjustment Notice"), mailed to: City of Cincinnati, Department of Community and Economic Development, 805 Central Avenue, Suite 700, Cincinnati, OH 45202, or as otherwise directed by the City in writing. Notwithstanding the rent adjustments provided for herein, in no event shall the annual Base Rent decrease during the Term.
- (B) <u>Additional Rent</u>. In addition to the Base Rent payable under this Lease, Lessee shall pay to the City, within 120 days after the end of any Lease Year, or portion thereof, during the term of this Lease, the Additional Rent. As used herein, the following terms shall have the following meanings:
 - (i) "Additional Rent" shall mean ten percent (10%) of the excess of the Net Operating Profit over the Net Operating Profit Hurdle.
 - (ii) "Net Operating Profit Hurdle" shall mean \$9,000,000.00.
 - (iii) "Net Operating Profit" shall mean Gross Operating Revenues less Expenses.
 - (iv) "Gross Operating Revenues" shall mean all revenues received by Lessee in connection with the operation of the Leased Premises for the Lease Year, or portion thereof, with respect to which Additional Rent is being calculated, including without limitation room rates, food and beverage, other operating departments, rent and other sources of income. For clarity, Gross Operating Revenues shall expressly exclude the following:
 - [a] gratuities to hotel employees;
 - [b] applicable excise, sales, occupancy, and use taxes and similar taxes, assessments, duties, levies, or charges imposed by a governmental authority and collected directly from patrons or guests or as a part of the sales price of any goods, services, or displays, including without limitation gross receipts, admission, cabaret, and similar taxes:
 - [c] receipts from the financing, sale, or other disposition of the hotel or capital assets and other items not in the ordinary course of the operation of a hotel on the Leased Premises and income derived from securities and other property acquired and held for investment;
 - [d] receipts from awards or sales in connection with any condemnation, from other transfers in lieu of and under the threat of any condemnation, and other receipts in connection with any condemnation;
 - [e] proceeds of any insurance, including without limitation the proceeds of any business interruption insurance;
 - [f] any credits or refunds made to customers, guests, or patrons in the form of allowances or adjustments to previously recorded revenues; and
 - [g] rebates of property taxes or assessments or interest income.

To the extent that any portion of the Leased Premises is subleased or licensed to a third party, revenues associated with any such space and/or operations shall be included in Gross Operating Revenue only on a 'net' basis (only the amount actually paid by such person to Lessee after payment of any and all expenses payable or allocable with respect to such space and/or operations and not including any pass throughs to the tenant for maintenance charges, real estate taxes, utilities or the like).

- (v) "Expenses" shall mean all expenses incurred by Lessee in connection with the operation of the Leased Premises for the calendar year, or portion thereof, with respect to which the Additional Rent is being calculated, including without limitation Base Rent, reimbursements to the City for real estate taxes and assessments, and other payments to City under the Lease (other than Additional Rent), room costs, food and beverage costs, costs of other operating departments, advertising and business promotion costs, common area expenses, administrative and general costs, property maintenance and energy costs, utilities, management fees, audit expenses, real estate and property taxes, insurance, equipment rental and leases, furniture, fixtures, and equipment, equipment reserves, salaries and wages, and any other reserves and other costs relating to the ownership of the Leasehold Improvements or the operation of the Leased Premises.
- (vi) Notwithstanding anything herein to the contrary, in no event shall the Base Rent and the Additional Rent for any calendar year, or portion thereof at the end of the term of this Lease, exceed the Cap for the Lease Year, or such portion thereof, for which the Additional Rent is calculated. As used herein, "Cap" shall mean one percent (1%) of the Gross Operating Revenues received by Lessee in connection with the operation of the Leased Premises for the Lease Year, or portion thereof, with respect to which it is being determined.
- (C) Reporting Requirements. Lessee shall maintain complete and accurate records of its Gross Operating Revenues and Expenses during each Lease Year, including all pertinent financial statements and records, and within 90 days of the end of each Lease Year during the Term of this Lease, Lessee shall furnish to the City a statement detailing Gross Operating Revenues, Expenses, and Net Operating Profit made during such Lease Year, certified by Lessee's Chief Financial Officer or their designee. Upon request by the City based on reasonable concerns, the City may request, and Lessee shall provide such statement prepared and certified by an independent certified public accountant licensed in the State of Ohio. Lessee's annual statement shall be accompanied by Lessee's payment of Additional Rent owed. Notwithstanding the foregoing or anything herein to the contrary, if any of the information required by the City under this Agreement is confidential for Lessee, Lessee shall make such information available to the City for review at a convenient location provided that the City shall not make copies of the confidential information.
- (D) Inspection and Audit. From time to time upon the City's request, and in addition to Lessee's Gross Operating Revenues, Expenses, and Net Operating Profit statements referred to above, Lessee shall make available to the City such other documentation pertaining to Net Operating Profit as the City may reasonably request. In addition, Lessee shall keep its books and records pertaining to Net Operating Profit open for inspection by the City or its duly authorized representatives at reasonable intervals during regular business hours for a period of five years after each annual statement of Gross Operating Revenues, Expenses, and Net Operating Profit is submitted. At any time within such five-year period, the City, at its sole expense except as set forth herein, may have an audit made of Lessee's records. If any audit discloses an inaccuracy in Lessee's records or in the statement of Gross Operating Revenues, Expenses, and Net Operating Profit for a Lease Year, Lessee shall pay the amount of any deficiency, or the City shall remit any over-payment, within 30 days after written notice thereof. If any audit discloses that the amount paid by Lessee was more than three percent (3%) less than what Lessee should have paid, Lessee shall pay the reasonable cost of the audit within 30 days after written notice thereof.
- (E) <u>Late Payment</u>. If any payment owed by Lessee hereunder is not received by the City within five (5) days after the due date, Lessee shall pay the City a late charge equal to five percent (5%) of the amount past due, together with interest on the past due amount if unpaid for more than thirty (30) days after it is due, until paid, at an annual rate of 12 percent.

6. **Operating Expenses**.

- (A) <u>Triple Net</u>. This is a "triple net" lease, and, throughout the Term and, except as otherwise specifically set forth herein, Lessee shall pay for all expenses associated with the ownership and operation of the Leased Premises, including without limitation (i) any and all utility expenses for utilities directly serving the Leased Premises and (ii) any and all other expenses of every kind, whether foreseen or unforeseen. During the Term, the City shall have no obligation or liability whatsoever under this Lease to pay for any expenses associated with the Leased Premises.
- Maintenance and Repair of Fountain Square South Public Parking Garage. Throughout the Term and, except as otherwise specifically set forth herein or in the Deed of Easements Fountain Square South Hotel Building Project dated May 19, 1978, recorded in Deed Book 4118, Page 433, Hamilton County, Ohio records (the "Hotel Easements"), the City, at its sole expense, shall maintain or cause to be maintained the Fountain Square South Public Parking Garage (excepting portions occupied exclusively by Lessee) and all fixtures, machinery, and equipment of any kind or nature, provided, purchased or installed by the City or by any party under contract with the City, in good, clean, and safe condition. Additionally, the City shall maintain or cause to be maintained the "Stairwell," "Stairs," Passageway," and "Garage Means of Access," as defined and set forth in that certain Agreement Clarifying and Correcting Grant of Easement, as recorded in Official Record 11749, Page 1735, Hamilton County, Ohio Recorder's Office. Notwithstanding anything contained herein or in the Hotel Easements to the contrary, pursuant to that certain Agreement recorded in Lease Book 347, Page 757, Hamilton County, Ohio Recorder's Office (the "Walkway and Loading Dock Agreement"), Lessee shall, at its sole expense, maintain or cause to be maintained the loading dock area servicing the Leased Premises in the service level of the Fountain Square South Public Parking Garage (the "Service Level Loading Dock Area") in good, clean, and safe condition and repair, including, without limitation to, ordinary and customary maintenance, repair, and cleaning of floor and wall surfaces and light bulb replacement. The City shall have the right to inspect the Service Level Loading Dock Area and request that necessary repairs and/or replacements be performed or caused to be performed by Lessee. Lessee shall ensure that all such repairs are made in a good and workmanlike manner, and in compliance with all Legal Requirements. (For clarity, this paragraph shall not be construed to amend, modify, or otherwise diminish, enlarge or expand the maintenance and repair obligations of the parties as established under the Hotel Easements, Walkway and Loading Dock Agreement, or the Agreement Clarifying and Correcting Grant of Easement).
- (C) Changes to Fountain Square South Public Parking Garage. Throughout the Term, the City shall not make or cause to be made any material alterations to the Fountain Square South Public Parking Garage without the consent of Lessee that would alter the (i) structural footers, foundation, foundation walls, support columns, or any other structure thereof providing necessary foundation support for the Leasehold Improvements or (ii) permanent alterations to areas comprising easements for ingress and egress to, from, or through the Fountain Square South Public Parking Garage in a manner that impairs or unreasonably interferes with the rights of Lessee and its licensees and invitees. The City shall have the right to make all other alterations to the Fountain Square South Public Parking Garage (including non-structural interior alterations) without having to obtain Lessee's prior consent. The City shall ensure that all alterations shall be made in a good and workmanlike manner, and in compliance with all Legal Requirements.
- (D) <u>Parking Facilities</u>. Throughout the Term, the City shall provide Lessee with the following parking services in the Fountain Square South Public Parking Garage at parking rates no greater than those generally charged in the City's Fountain Square North Public Parking Garage:
 - (i) 150 parking spaces for the general public, including Lessee's guests, patrons, and invitees for hourly or daily rental.
 - (ii) 60 designated parking spaces for valet services for Lessee's guests, patrons, and invitees.
 - (iii) Notwithstanding the foregoing, any additional parking spaces over the parking space allocations outlined in subparagraphs (i) and (ii) above shall be accorded to Lessee's guests,

patrons, and invitees upon prior reservation of such spaces from time to time upon not less than 24 hours' notice and no more than one week's notice to the City or its parking operator.

Lessee acknowledges that the City leases the Fountain Square South Public Parking Garage to the Port of Greater Cincinnati Development Authority (the "Port Authority") pursuant to that certain Long-term Lease Agreement for the Fountain Square South Garage dated January 8, 2015 (the "Garage Lease"). Lessee agrees that the City may assign or otherwise transfer the City's duties and obligations arising under the terms of this paragraph to the Port Authority without Lessee's consent; provided, however, the City shall automatically assume such duties and obligations upon the expiration or early termination of the Garage Lease. If, during the Term, the Council of the City of Cincinnati enacts a zoning ordinance that would require Lessee to provide additional off-street parking spaces than those parking space allocations outlined in this Section 6(D), then, upon receipt of a written request by Lessee, the City agrees to negotiate in good faith to provide additional off-street parking spaces to Lessee as may be appropriate under the circumstances.

7. Real Estate Taxes.

- (A) <u>Property Taxes</u>. As of the Effective Date, the Hamilton County, Ohio Auditor divides the real estate taxes and assessments associated with the land and the improvements erected on the Property under the following Tax Parcel Identification Numbers ("**HCAP**"), which HCAPs the Hamilton County, Ohio Auditor may amend from time to time:
 - (i) <u>HCAP 083-0001-0064-00—The Property</u>. The Hamilton County, Ohio Auditor attributes the tax liability associated with the Property's land value to HCAP 083-0001-0064-00.
 - [x] As of the Effective Date, the parties acknowledge and agree that the Leased Premises comprises approximately 54,473 square feet of the Property's land area.
 - [y] The City leases approximately 29,367 square feet of the Property's land area to a third party under a separate lease for the Office Tower improvements.
 - (ii) <u>HCAP 083-0001-0A64-00</u>. The Hamilton County, Ohio Auditor attributes the tax liability associated with the improvement value of the Fountain Square South Public Parking Garage to HCAP 083-0001-0A64-00. As of the Effective Date, the Fountain Square South Public Parking Garage is exempt from real property taxes.
 - (iii) <u>HCAP 083-0001-0B64-00</u>. The Hamilton County, Ohio Auditor attributes the tax liability associated with the improvement value of the Leasehold Improvements to HCAP 083-0001-0B64-00.
 - (iv) <u>HCAP 083-0001-0C64-00</u>. The Hamilton County, Ohio Auditor attributes the tax liability associated with the improvement value of the Office Tower Improvements to HCAP 083-0001-0C64-00.
- (B) Lessee's and the City's Real Estate Tax Liability. Lessee shall be solely responsible to pay any and all real estate taxes, installments of assessments, penalties, interest, and charges levied against the land, buildings, and improvements associated with paragraphs 7(A)(i)[x] and 7(A)(iii) above that become due and payable during the Term, including the two semi-annual tax bills that become a lien during the Term issued by the Hamilton County Treasurer following the expiration or termination of the Term, payable in arrears (prorated on a per diem basis for a partial tax year at the beginning or end of the Term). The City shall be responsible for paying, or cause to be paid, the real estate taxes, installments of assessments, penalties, interest, and charges levied against the land, buildings and improvements associated with paragraphs 7(A)(i)(y), 7(ii) and 7(iv). Lessee's liability under Section 7(A)(x) shall be determined by multiplying the real estate taxes and assessments, penalties, interest and charges levied on the Property by a fraction, the numerator of which is equal to the square footage of the Property under the Leased Premises and the denominator of which is the square footage of the entire Property, provided that Lessee shall not be responsible for penalties or interest arising from late payment or other actions by the City.

- (C) <u>Place of Payment</u>. Lessee shall pay, when due, all real estate taxes and installments of assessments allocable under paragraph 7(A)(iii) above that become due and payable to the Hamilton County, Ohio Treasurer. Upon each such payment, Lessee shall furnish the City with appropriate evidence of payment. Lessee shall pay all real estate taxes and installments of assessments allocable under paragraph 7(A)(i)[x] above to the City, payable within thirty (30) days after Lessee's receipt of an invoice from the City but no earlier than 45 days prior to the actual due date.
- (D) Real Estate Tax Contests. Lessee shall have the right to contest the amount or validity of real estate taxes and assessments by appropriate legal proceedings in its own name. The City shall have the right to participate in such legal proceedings at the City's election. Lessee shall pay all costs and expenses arising from such legal proceedings. If Lessee institutes proceedings to contest the validity or amount of such taxes, the City, at no cost to the City, shall cooperate with Lessee to the extent that the participation of the owner of the lessor's interest under this Lease is required or appropriate, but Lessee may not defer payment of such taxes during such contest. Lessee shall be entitled to any and all amounts recovered which relate to tax payments previously made by Lessee. Notwithstanding the foregoing, the City reserves the right to consent to Lessee's contest of the amount or validity of real estate taxes and assessments by appropriate legal proceedings in the name of the City, which consent shall not be unreasonably withheld. The City shall have the right to participate in such legal proceedings at the City's election.
- **8.** <u>Maintenance and Repairs</u>. Lessee shall, at its sole expense, keep and maintain the Leased Premises in a good, clean, and safe condition and repair in accordance with the Quality Standards as applicable, shall not permit any waste or nuisance on the Leased Premises, shall not permit any debris or rubbish to accumulate in open space, and shall keep the Leased Premises free from unreasonable accumulations of snow and ice and other obstructions. The City shall not have any maintenance or repair obligations or any obligation to provide services for the benefit of the Leased Premises under this Lease. As set forth in paragraph 6(B) above, Lessee shall, at its sole expense, maintain or cause to be maintained the Service Level Loading Dock Area servicing the Leased Premises in a good, clean, and safe condition and repair.

9. <u>Insurance; Indemnity</u>.

- (A) <u>Insurance</u>. Throughout the Term, Lessee shall maintain, or cause to be maintained, the following insurance:
 - (i) special peril (formerly known as "all-risk") full replacement cost insurance on the building and other improvements at the Leased Premises (or in such other amount as may be approved from time to time by the City's Risk Manager), naming the City, Lessee, and any Permitted Mortgagee, as their interests may appear;
 - (ii) property insurance on any and all personal property of Lessee from time to time located at the Leased Premises, in such amount as Lessee determines from time to time to be commercially reasonable;
 - (iii) commercial general liability insurance covering claims for bodily injury, personal injury or death, and Leased Premises damage occurring at the Leased Premises in an amount not less than Two Million Dollars (\$2,000,000) per accident, combined single limit, or such additional amounts as the City or its insurance or risk advisors may determine from time to time to be customary for similar facilities in the Cincinnati area, naming the City as an additional insured:
 - (iv) before commencing any construction, restoration, renovation, or alteration of the improvements within the Leased Premises, Lessee shall obtain a policy of builder's risk insurance, or equivalent coverage included within its property insurance program in an amount covering one hundred percent (100%) of the value of such construction,

restoration, renovation, or alterations. Lessee shall maintain such policy in effect until the applicable construction, restoration, renovation, or alteration activity is completed;

- (v) worker's compensation insurance as required by law; and
- (vi) such other or additional amounts of insurance as may be required under any and all Permitted Mortgages.
- (B) <u>Policy Requirements</u>. Lessee's insurance policies shall (i) be written in standard form by insurance companies authorized to do business in Ohio and having an A.M. Best rating of A VII or better, (ii) provide that they may not be canceled or modified without at least thirty (30) days prior written notice to the City, and (iii) be primary and non-contributory with respect to insurance maintained by the City. Prior to the Commencement Date and annually thereafter, Lessee shall provide the City with a certificate of insurance evidencing the insurance required to be maintained by Lessee hereunder.
- (C) <u>Waiver of Subrogation</u>. Notwithstanding anything in the Lease to the contrary, Lessee hereby waives all claims and rights of recovery, and on behalf of Lessee's insurers, rights of subrogation, against the City, its employees, agents, contractors and subcontractors with respect to any and all damage to or loss of property that is covered or that would ordinarily be covered by the insurance required under this Lease to be maintained by Lessee, even if such loss or damage arises from their negligence; it being the agreement of the parties that Lessee shall at all times protect itself against such loss or damage by maintaining adequate insurance. Lessee shall cause its property insurance policies to include a waiver of subrogation provision consistent with the foregoing waiver.
- (D) Indemnity. The City assumes no responsibility for any acts, errors or omissions of Lessee or any employee, agent, representative, or any other person acting or purporting to act for or on behalf of Lessee. Lessee shall defend, indemnify and hold the City, its elected and unelected officials, employees, agents, contractors, and subcontractors ("Indemnified Parties") harmless from and against all costs (including without limitation legal costs), losses, claims, demands, actions, suits, judgments, claims for relief, damages, and liability suffered or incurred by or asserted against the Indemnified Parties or any one or more of them as a result of or arising from the acts of Lessee, its agents, employees, licensees, invitees, contractors, subcontractors or anyone else acting at the request of Lessee in connection with Lessee's activities at or with respect to the Leased Premises or in connection with any breach by Lessee under this Lease.

10. Permitted Leasehold Mortgages.

- (A) Permitted Mortgages. The parties acknowledge and agree that (i) Lessee has obtained or will obtain one or more loans in connection with the Leased Premises, and (ii) following the parties' execution of this Lease, Lessee may grant, execute and deliver to its lenders a leasehold mortgage and other security instruments concerning the Lessee's leasehold interest in the Leased Premises and the Leasehold Improvements as security for the repayment of such loans (herein, individually each a "Permitted Mortgage" and collectively "Permitted Mortgages", with the holder of each such Permitted Mortgagees being referred to herein individually as a "Permitted Mortgagee" and collectively "Permitted Mortgagees"). At the end of the Term, Lessee shall surrender the Leased Premises and the Leasehold Improvements to the City free and clear of all Permitted Mortgages.
- (B) Notice of Default to Permitted Mortgagees; Opportunity to Cure Lessee's Default. If the City sends a notice of default to Lessee under this Lease, then the City shall send a copy of such notice of default to all Permitted Mortgagees who have previously provided the City with an address to which such notices to the Permitted Mortgagees shall be sent. The City shall send notices to the Permitted Mortgagees hereunder in the same manner in which the City sends notices to the Lessee under this Lease. Notwithstanding anything in this Lease to the contrary, the City shall permit each Permitted Mortgagee a reasonable opportunity to cure the Lessee's default; *provided, however*, that if the Permitted Mortgagee has not notified the City in writing, within thirty (30) days after receiving a copy of the notice of default, that the Permitted Mortgagee has commenced to cure the default, but the Permitted Mortgagee fails to cure the default to the City's reasonable satisfaction within one hundred twenty (120) days after receiving a copy of

the notice of default (or within such longer period of time as may be reasonably necessary to cure the default if the default is not susceptible of being cured within such 120-day period, and provided the Permitted Mortgagee has commenced the cure within such 30-day period and thereafter diligently pursues the same), the City shall be free to exercise its right to terminate this Lease. Nothing in this Lease shall be construed as requiring any Permitted Mortgagee to cure defaults of the Lessee under this Lease.

- Notice of Termination to Permitted Mortgagees; Cure of Lessee's Default. If the City provides notice to Lessee of the termination of this Lease by reason of Lessee's default, the City shall provide each Permitted Mortgagee with a copy of such notice. Notwithstanding the City's termination rights under Section 13 hereof, the City agrees that it shall not exercise its right to terminate this Lease upon Lessee's default until the City has given the Permitted Mortgagee at least sixty (60) days (following the City's delivery of the Default Notice to the Permitted Mortgagee) to cure such default, provided, however, that if the Permitted Mortgagee has not notified the City in writing, within sixty (60) days after receiving a copy of the notice of default, that the Permitted Mortgagee has commenced to cure the default (by way of instituting foreclosure proceedings or otherwise), or if the Permitted Mortgagee notifies the City in writing, within sixty (60) days after receiving a copy of the notice of default, that the Permitted Mortgagee has commenced to cure the default, but the Permitted Mortgagee fails to completely cure the default to the City's reasonable satisfaction within one hundred twenty (120) days after receiving a copy of the notice of default (or within such longer period of time as may be reasonably necessary to cure the default if the default is not susceptible of being cured within such 120-day period, and provided the Permitted Mortgagee has commenced the cure within such 60-day period and thereafter diligently pursues the same), then the City shall be free to exercise its right to terminate this Lease and thereby extinguish the Permitted Mortgage (whereupon Lessee shall take all steps necessary to ensure that the Leasehold Improvements are transferred to the City free and clear of all monetary liens and encumbrances as required under this Lease).
- (D) <u>Notice of Lessee's Default under Permitted Mortgages</u>. Lessee shall cause the financing documents with any Permitted Mortgagee to require any Permitted Mortgagee to send any notice of default to the City in the same manner in which the Permitted Mortgagee sends notices to Lessee under the Permitted Mortgagee's financing documents.
- Lessee's Default under Permitted Mortgages. If Lessee receives a notice of default from any Permitted Mortgagee, Lessee shall promptly send a copy of each such notice to the City. If, as a result of Lessee's default under a Permitted Mortgage, the Permitted Mortgagee exercises any right that it may have under the Permitted Mortgage to institute foreclosure proceedings, the acquisition of Lessee's leasehold estate by the Permitted Mortgagee, Permitted Mortgagee's nominee, or other purchaser at foreclosure shall not be effective unless and until: (i) if Lessee is then in default under this Lease, all rent and other amounts then owed by Lessee under this Lease shall have been paid and all nonmonetary defaults under this Lease that are capable of being cured shall have been cured; (ii) the City shall have received financial and business information that establishes to the City's satisfaction that such Permitted Mortgagee, Permitted Mortgagee's nominee, or other purchaser at foreclosure has the financial strength and business experience to satisfactorily perform Lessee's obligations under this Lease; and (iii) the City shall have received a copy of the fully executed instrument evidencing such acquisition containing an express assumption by the Permitted Mortgagee, Permitted Mortgagee's nominee, or purchaser at foreclosure of all of Lessee's obligations and liability under this Lease. The City may waive any or all of the requirements in the preceding sentence at its sole discretion. Lessee shall reimburse the City for any and all out-of-pocket costs incurred by the City in connection with any such mortgage foreclosure.
- (F) <u>Subordination of the City's Rights of Distraint with Respect to Lessee's Personal Property.</u> Notwithstanding any existing or future statute, law, or rule of law to the contrary, the City hereby agrees that any rights of distraint arising in favor of the City under this Lease to machinery, equipment, apparatus, appliances, goods, chattels, and any other personal property located at the Leased Premises and belonging to Lessee shall be subject and subordinate to the rights of any holder of a Permitted Mortgage. The foregoing subordination shall be self-operative without the necessity for any further instrument or document to furnish written confirmation thereof to the Lessee or any vendor, supplier, holder of a security interest in Lessee's property, or any other third party designated by the Lessee.
- (G) <u>The City's Transfer of its Interest in the Leased Premises</u>. If during the Term of this Lease the City sells or otherwise transfers its interest in the Leased Premises and the Leasehold Improvements,

or any portion thereof, to a third party, such sale or transfer shall be subject to this Lease and to the rights of the Lessee and each Permitted Mortgagee hereunder.

Right of First Offer. The City hereby grants to Lessee a right of first offer ("ROFO") to purchase the City's fee simple interest in the Leased Premises upon which the Leasehold Improvements are situated (the "Fee Interest") during the Term, on the following terms and conditions: If, during the Term, the City decides to sell the City's Fee Interest in the Leased Premises, the City shall determine the then fair market value thereof and the terms and conditions upon which the City is willing to sell the Fee Interest and, provided that this Lease is in full force and effect and that Lessee is not in default beyond the applicable notice and cure period, the City shall notify Lessee in writing of Lessee's right to exercise its ROFO (the "City Notice") (which notice from the City shall set forth the City's determination of the fair market value and include any conditions imposed by the City departments associated with the sale in the City's Coordinated Report ("CR"). The City and Lessee shall negotiate in good faith following the City Notice for a period not to exceed 12 months, (or such longer period as may be agreed upon by the parties in writing) (the "Negotiation Period"). If the City and Lessee cannot mutually agree upon all terms and conditions of the sale within the Negotiation Period, then the City may sell the City's Fee Interest to a third party at any price as may be agreed upon by the City. If the City fails to close on the sale of the City's Fee Interest to a third party within 18 months following the expiration of Lessee's Negotiation Period, then the terms of the ROFO shall apply again and the City shall be required to provide the City Notice again if the City desires to sell its Fee Interest. Lessee acknowledges that the rights herein granted to Lessee constitute a "right of first offer" and do not constitute a "right of first refusal"; accordingly, and by way of clarification, if, following the expiration of Lessee's Negotiation Period, the City engages in and thereafter concludes negotiations with a third party for the sale of the City's Fee Interest, the City shall not be required to re-offer the Fee Interest to Lessee even if the sale price that is agreed to by the City and such third party is less than the price last offered to Lessee. Lessee further acknowledges that the City shall have no obligation to grant sell real property owned by the City until and unless such sale of real property interests has been approved by formal action of the Cincinnati City Council. The City makes no representations or other assurances to Lessee that Cincinnati City Council will sell such real property interests to Lessee. If the City and Lessee mutually agree upon all terms and conditions of the sale, and City Planning Commission and City Council approve the sale, then parties shall close on the sale, with the City delivering a guit claim deed to Lessee.

12. <u>Casualty; Eminent Domain</u>.

Casualty. If the Leased Premises is damaged or destroyed by fire or other casualty, Lessee shall repair and restore the Leased Premises, as expeditiously as possible, and to the extent practicable, to substantially the same condition in which the Leased Premises was in immediately prior to such occurrence. The City and Lessee shall jointly participate in filing claims and taking such other actions pertaining to the payment of insurance proceeds resulting from such occurrence. All insurance proceeds shall be deposited with an insurance trustee appointed by both the City and Lessee, and such insurance proceeds shall be disbursed to Lessee for purposes of paying costs associated with restoration, repair, stabilization, or demolition, as necessary to meet the provisions set forth herein. If the insurance proceeds are insufficient to fully repair and restore the Leasehold Improvements. Lessee shall make up for the deficiency. Lessee shall not be relieved of any obligations, financial or otherwise, under this Lease during any period in which the Leased Premises are being repaired or restored (it being the agreement of the parties that Lessee shall purchase business interruption insurance, if it so choses, to alleviate such financial burden). Lessee shall oversee all construction in accordance with the applicable requirements set forth herein. Notwithstanding anything herein to the contrary, Lessee shall have the right, but not the obligation to repair and restore the Leased Premises and Leasehold Improvements, provided, however, in the event that Lessee elects not to restore or repair the Leasehold Improvements, Lessee shall provide written notice to the City within thirty days after such damage or casualty event to terminate this Lease. If notice of termination is timely provided, this Lease shall terminate on the date specified in the notice. Upon termination of this Lease following a casualty event, the insurance proceeds shall be allocated as follows: (i) first to Lessee to perform any and all work necessary for the Leased Premises to be surrendered to the City in a safe and proper condition (i.e., to cause any and all remaining improvements to comply with all applicable laws, including the City's building code or to otherwise demolish the Leasehold Improvements); and (ii) second to any Permitted Mortgagee to satisfy any outstanding principal, interest or any other

amounts owed to such Permitted Mortgagee. Upon such termination, Lessee shall satisfy and cause to be released any mortgages, liens, or other encumbrances placed upon or permitted to be placed upon the Leased Premises.

Eminent Domain. If the entire Leased Premises are taken by the exercise of eminent domain, or if a substantial portion of the Leased Premises is taken by eminent domain such that the continued operation of the remainder of the Leased Premises is economically unfeasible, as reasonably determined by Lessee, then Lessee shall have the right to terminate this Lease by giving written notice thereof to the City on or before the date on which Lessee is required to surrender possession of such portion. Upon such termination of this Lease, the condemnation proceeds shall be allocated as follows: (i) first, in the case of a taking by the state or federal government, to the City, to compensate the City for the value of the land taken; (ii) second, to any Permitted Mortgagee to satisfy any outstanding principal, interest or any other amounts owed to such Permitted Mortgagee; and (iii) third, to Lessee to compensate Lessee for the value of the Leasehold Improvements. If the parties are unable to agree upon such values, the values shall be determined by the Hamilton County Court of Common Pleas. If Lessee does not exercise its option to terminate this Lease, then Lessee shall repair and restore the Leased Premises, as expeditiously as possible, and to the extent practicable, to substantially the same condition in which the Leased Premises was in immediately prior to such occurrence. The City shall provide to Lessee such portion of the condemnation proceeds that are allocable to the portion of the Leased Premises being restored but only to the extent necessary to complete such restoration. Lessee shall not be relieved of any obligations, financial or otherwise, under this Lease during any period in which the Leased Premises are being repaired or restored (it being the agreement of the parties that Lessee shall purchase business interruption insurance, if it so choses, to alleviate such financial burden). Lessee shall oversee all construction in accordance with the applicable requirements set forth herein.

13. Default; Remedies.

- (A) <u>Default</u>. Each of the following shall constitute an "Event of Default" by Lessee under this Lease:
 - (i) Permitted Use (Section 4): If (i) Lessee violates the Permitted Use, or (ii) discontinues the use of the Leasehold Improvements as a hotel being operated in accordance with the Quality Standards, in violation of the requirements and provisions of Section 4 above, and fails to correct such violation within thirty (30) days after Lessee receives written notice thereof from the City; or
 - (ii) Other: If Lessee fails to perform or observe any of the other covenants, terms or conditions contained in this Lease and such failure continues for longer than thirty (30) days after Lessee receives written notice thereof from the City; provided, however, that if such failure is not reasonably susceptible of being cured within such 30-day period, an Event of Default shall not be deemed to have occurred if Lessee commences to cure such failure within such 30-day period and thereafter diligently pursues such cure to and, in fact, cures such failure within one hundred eighty (180) days (or such longer period as may be agreed upon by the parties) after Lessee receives written notice of the default from the City. The foregoing notwithstanding, if the failure creates a dangerous condition or otherwise constitutes an emergency as determined by the City, the City shall give written notice to Lessee of such emergency and an event of default shall be deemed to have occurred if Lessee fails to take corrective action immediately upon receipt of such written notice from the City notifying Lessee of the dangerous condition or emergency; and
 - (iii) <u>Bankruptcy</u>, <u>etc.</u>: The commencement of levy, execution or attachment proceedings against Lessee, any principal (which shall be defined as any individual or entity having an ownership interest in Lessee of more than 25%) or partner of Lessee, or any of the assets of Lessee, or the application for or appointment of a liquidator, receiver, custodian, sequester, conservator, trustee, or other similar judicial officer; or the assignment for the benefit of creditors, or the admission in writing of an inability to pay debts generally as they

become due, or the ordering of the winding-up or liquidation of the affairs of Lessee or any principal or partner of Lessee; or the commencement of a case by or against Lessee or any principal or partner of Lessee under any insolvency, bankruptcy, creditor adjustment, debtor rehabilitation or similar laws, state or federal, or the determination by any of them to request relief under any insolvency, bankruptcy, creditor adjustment, debtor rehabilitation or similar proceeding, state or federal, including, without limitation, the consent by any of them to the appointment of or taking possession by a receiver, liquidator, assignee, trustee, custodian, sequester or similar official for it or for any of its respective property or assets (unless, in the case of involuntary proceedings, the same shall be dismissed within ninety (90) days after institution).

- Remedies. Upon the occurrence of an event of default that continues (i.e., remains (B) uncured) beyond the applicable notice and cure period (if any) provided for under paragraph (A) above, the City shall be entitled to (i) terminate this Lease by giving Lessee written notice thereof (by way of clarification, the City shall not exercise such termination right if the City shall have previously received written evidence that the default has been cured), (ii) take such actions in the way of "self-help" as the City determines to be reasonably necessary or appropriate to cure or lessen the impact of such default, all at the expense of Lessee, and (iii) exercise any and all other rights and remedies under this Lease or available at law or in equity, including without limitation pursuing an action for specific performance; all such rights and remedies being cumulative. Lessee shall be liable for all costs and damages, including without limitation legal fees, suffered, or incurred by the City as a result of a default of Lessee under this Lease or the City's enforcement or termination of this Lease. Lessee shall pay all such costs and damages within thirty (30) days of receiving documentation from the City of the amount due. The failure of the City to insist upon the strict performance of any covenant or duty or to pursue any remedy under this Lease shall not constitute a waiver of the breach of such covenant or of such remedy. Nothing contained in this Lease shall limit or prejudice the right of a party to prove for and obtain as damages incident to a termination of this Lease in any bankruptcy, reorganization or other court proceedings, the maximum amount allowed by any statute or rule of law in effect when such damages are to be proved.
- (C) <u>Rights of Permitted Mortgagees</u>. Notwithstanding the City's termination rights provided for in paragraph (B) above, prior to exercising such termination rights the City shall provide each Permitted Mortgagee with notice and an opportunity to cure as described in Section 10 above.

14. Assignment; Subletting.

- (A) <u>Assignment</u>. Lessee, its successors, and assigns may assign this Lease without the prior written consent of the City. Notwithstanding the foregoing, in the event of any assignment of Lessee's interest in this Lease, and upon compliance with the conditions below, Lessee shall be released and relieved of all further liability under this Lease from and after the effective date of such assignment. Upon making a further assignment in compliance with the following conditions, each subsequent assignee shall be released and relieved of all further liability under this Lease from and after the effective date of such further assignment, which release shall be self-operative upon compliance with the conditions below.
 - (i) At the time of such assignment, this Lease shall be in full force and effect. The City shall be given notice of such assignment and the effective date thereof within ten (10) days after the execution and delivery of such assignment;
 - (ii) Such assignment shall be in writing, shall be in proper form for recording, and shall be recorded within ten (10) days after execution and delivery thereof. A duplicate original or certified copy of such assignment shall be given to the City;
 - (iii) Such assignment shall include the then unexpired balance of the Term and all renewal rights. The assignee shall have expressly assumed therein the obligations and liabilities of the Lessee of this Lease; and

- (iv) The holder of any mortgage on the leasehold estate of whose interest the City has been notified shall have approved such assignment.
- (C) <u>Subletting</u>. Lessee may freely sublease any portion of the Leased Premises without the consent of the City, and any mortgage holder or corporation established by such mortgage holder shall have the same right. Lessee shall require that its subtenant comply with all of Lessee's obligations to the City under this Lease to the extent they apply to the subleased premises (and excluding the payment of Rent or Additional Rent), including, but not limited to, maintaining insurance at the same levels as required of Lessee and naming the City as an additional insured under the subtenant's insurance policy. The subtenant's obligations shall be in addition to those of Lessee and shall not relieve Lessee of any of its obligations to the City under this Lease.
- **15.** <u>Notices</u>. All notices required to be given to any party under this Lease shall be in writing and (i) personally delivered, (ii) deposited in the United States mail, first class, postage prepaid, or (iii) delivered by a nationally recognized overnight courier service, to the parties at the following addresses or such other address as either party may specify from time to time by notice to the other. Notices shall be deemed given upon receipt.

To Lessee:
Host Cincinnati Hotel, LLC
c/o Host Hotels & Resorts
4747 Bethesda Avenue,
Suite 1300
Bethesda, Maryland 20814

Attn: Asset Manager, Westin Cincinnati

With a copy to:

Host Hotels & Resorts 4747 Bethesda Avenue, Suite 1300 Bethesda, Maryland 20814 Attn: General Counsel To the City:
City of Cincinnati
805 Central Avenue, Suite 700
Cincinnati, Ohio 45202
Attn: DCED Director

If Lessee sends a notice to the City alleging that the City is in breach of this Lease, Lessee shall simultaneously send a copy of such notice by U.S. certified mail to: City Solicitor, City of Cincinnati, 801 Plum Street, Room 214, Cincinnati, OH 45202. If the City sends a notice to Lessee alleging that Lessee is in breach of this Lease (and unless Lessee shall have previously notified the City in writing to send copies of notices to a different law firm), the City shall simultaneously send a copy of such notice by U.S. certified mail to: Thompson Hine, 312 Walnut Street, Suite 2000, Cincinnati, Ohio 45202, Attn: Stephen M. King.

16. Estoppel Certificates. After written request from either the City or Lessee, within such period of time as may be reasonably needed in order to obtain all required governmental authorizations and signatures the City or Lessee shall execute and deliver to the requesting party an estoppel certificate: (i) certifying that this Lease is unmodified and in full force and effect (or if there have been modifications, that the same is in full force and effect as modified and stating the modifications), (ii) stating, to the best of such party's knowledge, whether or not the requesting party is in default under this Lease, and, if so, specifying the nature of such default, and (iii) covering such other matters pertaining to this Lease as the requesting party may reasonably request.

17. Surrender; Holdover.

(A) <u>Surrender; Holdover</u>. At the end of the Term, Lessee shall surrender the Leased Premises to the City, including the Leasehold Improvements, free and clear of all leasehold mortgages and other liens (except those, if any, created by the City), in the condition in which Lessee is required to maintain the Leased Premises under the terms of this Lease, reasonable wear and tear excepted. If Lessee remains in possession of the Leased Premises after the termination date, then, at the City's option, such holdover shall

create a tenancy at will on the same terms and conditions as set forth in this Lease except that rent payable during such holdover shall be equal to the then fair market rental value of the Leased Premises as determined by appraisal by the City's Real Estate Services Division and the term shall be month to month, terminable upon 30 days' notice from either Lessee or the City. Lessee shall pay all costs incurred by the City in connection with Lessee's holdover, including without limitation attorneys' fees and court costs.

(B) Removal of Personal Property. At the end of the Term, Lessee and all persons holding or claiming under Lessee shall have the right to remove from the Leased Premises all personal property, tools, machinery, and trade fixtures and equipment installed by Lessee or any of said persons at its or their own expense, irrespective of how any such property may be attached to the Leased Premises; provided, however, that Lessee shall repair any damage to the Leased Premises caused by the removal of such personal property, tools, machinery, trade fixtures and equipment. If Lessee fails to timely remove said items within 10 days, they shall be deemed abandoned by Lessee, whereupon the City may remove, store, keep, sell, discard, or otherwise dispose of the same, and Lessee shall pay all costs incurred by the City in so doing within 30 days after the City's written demand.

18. General Provisions.

- (A) <u>Entire Agreement</u>. This Lease (including the exhibits hereto and the other agreements referred to herein, if any) contains the entire agreement between the parties with respect to the subject matter hereof and supersedes any and all prior discussions, negotiations, representations, or agreements, written or oral, between them respecting the subject matter hereof.
- (B) <u>Amendments</u>. This Lease may be amended only by a written amendment signed by both parties.
- (C) <u>Governing Law.</u> This Lease shall be governed by and construed in accordance with the laws of the City of Cincinnati and the State of Ohio. All actions regarding this Lease shall be brought in the Hamilton County Court of Common Pleas, and Lessee agrees that venue in such court is proper. The parties hereby waive trial by jury with respect to any and all disputes arising under this Lease.
- (D) <u>Binding Effect</u>. This Lease shall be binding upon and shall inure to the benefit of and be enforceable by and against the parties and their respective successors and permitted assigns.
- (E) <u>Captions</u>. The captions of the various sections and paragraphs of this Lease are not part of the context hereof and are only guides to assist in locating such sections and paragraphs and shall be ignored in construing this Lease.
- (F) <u>Severability</u>. If any part of this Lease is held to be void, illegal or unenforceable by a court of law, such part shall be deemed severed from this Lease, and the balance of this Lease shall remain in full force and effect.
- (G) <u>No Recording</u>. This Lease shall not be recorded in the Hamilton County Recorder's office. At the request of either party, the parties shall execute a memorandum of lease for recording purposes.
- (H) <u>Time</u>. Time is of the essence with respect to the performance by the parties of their respective obligations under this Lease.
- (I) <u>No Third-Party Beneficiaries</u>. The parties hereby agree that, except for the rights of Permitted Mortgagees, no third-party beneficiary rights are intended to be created by this Lease.
- (J) <u>No Brokers</u>. The City and Lessee represent to each other that they have not dealt with a real estate broker, salesperson or other person who might claim entitlement to a fee or other compensation as a result of the parties' execution of this Lease.

- (K) Official Capacity. All representations, warranties, covenants, agreements and obligations of the City and Lessee under this Lease shall be effective to the extent authorized and permitted by applicable law. None of those representations, warranties, covenants, agreements, or obligations shall be deemed to be a representation, warranty, covenant, agreement, or obligation of any present or future member, officer, agent or employee of the City or Lessee in other than his or her official capacity. No official executing or approving the City's or Lessee's participation in this Lease shall be personally liable under this Lease.
- (L) Representation as to Authority. The City and Lessee each represents to the other that it has the power and authority to enter into and perform its obligations under this Lease without the consent of anyone who is not a party to this Lease and that the execution and performance of this Lease have been duly authorized by all necessary actions on the part of the performing party, including the authorizations and approvals described in the Recitals to this Lease.
- **19.** Amendment and Restatement. Lessee and the City each hereby acknowledge and agree that this Lease amends and restates the Existing Ground Lease and the Existing Ground Lease is terminated as of the Effective Date, except for any obligations that have accrued but are not yet performed under the Existing Ground Lease, including any indemnity obligations of Lessee.
- **20.** Coordinated Report Conditions (CR #25-2022). Lessee acknowledges that it has received a copy of and must satisfy any and all conditions set forth in, the City Coordinated Report #25-2022, including without limitation the following:
- (A) <u>Greater Cincinnati Water Works ("**GCWW**")</u>. GCWW's approval of this Coordinated Report does not relieve Lessee of their responsibility to potentially upgrade the water system to meet their future fire and domestic water demands. If in the future, Lessee or their agents determine the existing water system does not meet their fire and/or domestic water demands, then Lessee may need to upgrade the water mains in their area to meet their future water demands. Lessee shall perform all work at their expense and not at the expense of GCWW. All conditions of water service to the Leased Premises, including the location of attachment to the public water system and abandonment of any existing water service branches that presently serve the Leased Premises, will be determined upon submission of final plans and service application. Water service to this property is subject to all rules, regulations, and current practices and policies of GCWW.
- (B) <u>Altafiber</u>: The existing underground telephone facilities at the Leased Premises must remain in place, in service, and able to be accessed. Any damage to such facilities or any work done to relocate such facilities as a result of the construction of the Improvements or this Lease will be done at Lessee's sole cost and expense.
- (C) <u>Department of Transportation and Engineering ("DOTE")</u>. Any changes to the following shall require DOTE Review and approval: (i) Adjacent sidewalks located within the public right-of-way; (ii) Adjacent Honing Alley and Postal Alley; and (iii) Adjacent Skywalk Bridge infrastructure.
 - **21. Exhibits.** The following exhibits are attached hereto and made a part hereof:

Exhibit A-Legal Description—the Property

Exhibit B -Legal Description—Leased Premises

Exhibit C- Rent Example

Exhibit D- Additional Requirements

This Lease is executed by the parties on the dates of acknowledgment indicated below, effective as of the later of such dates (the "**Effective Date**").

HOST CINCINNATI HOTEL LLC,

a Delaware limited liability company

By:	
Printed name:	
Title:	
STATE OF MARYLAND)	
STATE OF MARYLAND)) ss: COUNTY OF)	
	said county, on, 2024, personally appeared factorily proven) to me to be the
of HOST CINCINNATI HOTEL LLC, a D	ware limited liability company, and that he/ she/ they, as such egoing instrument for the purposes therein contained, as such
	Notary Public My commission expires:

[City Signature Page Follows]

CITY OF CINCINNATI

Ву:	
Printed name:	
Title:	
STATE OF OHIO COUNTY OF HAMILTON)) SS:)
The foregoing instrumen	at was acknowledged before me this day of, 2024 by
corporation, on behalf of the mun	of the CITY OF CINCINNATI, an Ohio municipal icipal corporation.
	Notary Public My commission expires:
Recommended By:	
Markiea L. Carter, Director Department of Community and E	conomic Development
Approved as to Form:	
Assistant City Solicitor	
Certified Date:	
Fund/Code:	
Amount:	
By:Karen Alder, City Finance Dir	

EXHIBIT A

tο

Amended and Restated Lease Agreement

Legal Description—the Property

Tract I

Auditor's Parcel ID Nos.: 083-0001-0064 & -0065

Prior Instrument Ref.: Deed Book 4072, Page 894, Hamilton County, Ohio Recorder's Office

Situate in the City of Cincinnati, County of Hamilton, and State of Ohio, on the south side of Fifth Street as now widened and located, between Vine and Walnut Streets, being part of In Lots 191 and 192 on the original plan of said City, more particularly described as follows, to-wit:

Beginning at the southeast corner of Fifth and Vine Streets, and running thence eastwardly with the south line of Fifth Street, ninety (90) feet more or less, to the northwest corner of the lot conveyed by Laura Wiggins, Adeline Breese, Louisa Skinner and Julia Worthington, heirs at law of Samuel Wiggins, deceased, to James W. O'Connor, by four separate deeds each conveying an undivided one-fourth (1/4) interest therein, recorded in Deed Book 442, Pages 535, 537, 539 and 541, of the records in the office of the county recorder of said County of Hamilton; thence southwardly at right angles to Fifth Street seventy-five (75) feet to the north line of the lot conveyed by George W. Jones to Ethan Stone by deed recorded in Deed Book 70, Page 370, of said records; thence westwardly with said last named north line ninety (90) feet more or less to the east side of Vine Street, and thence northwardly with the east line of Vine Street seventy-five (75) feet, more or less to the place of beginning.

Tract II

Auditor's Parcel ID No.: 083-0001-0066

Prior Instrument Ref.: Deed Book 4068, Page 173, Hamilton County, Ohio Recorder's Office

Situate in the City of Cincinnati, Hamilton County, Ohio, and being more particularly described as follows:

Beginning at a point in the south line of Fifth Street between Vine and Walnut Streets; ninety (90) feet east from Vine Street, at the center of a twelve-inch partition wall which extends along the west side of the premises hereby conveyed, thence running east along the south line of Fifth Street twenty (20) feet and six (6) inches to the center of the partition wall which extends along the east side of said premises thence south at right angles to Fifth Street and along the center of said last mentioned wall, seventy-five (75) feet; thence west twenty (20) feet and six (6) inches to the center of the twelve-inch partition wall aforesaid; and thence running north along the center of said last mentioned wall seventy-five (75) feet to the place of beginning.

Tract III

Auditor's Parcel ID No.: 083-0001-0067

<u>Prior Instrument Ref.</u>: Deed Book 4068, Page 176, Hamilton County, Ohio Recorder's Office

Situated in the City of Cincinnati, County of Hamilton, State of Ohio, and being part of In Lots No. 191 and 192, on the original plan of the City of Cincinnati, and being more particularly bounded and described as follows:

Beginning at a point in the south line of Fifth Street, between Walnut and Vine Streets, one hundred and ten feet (110) six inches (6) east from vine Street; thence running East along the south line of Fifth Street twenty-six (26) feet; thence South at right angles on Fifth Street seventy-five (75) feet to Ethan Stone's line; thence West along said Stone's line twenty-six (26) feet; thence North Seventy-five (75) feet to Fifth Street, to the place of beginning; the same being twenty-six (26) feet in front on the south side of Fifth Street, by seventy-five (75) feet in depth to Stone's line aforesaid; with the buildings thereon.

Tract IV

<u>Auditor's Parcel ID Nos.</u>: 083-0001-0068 & -0069

Prior Instrument Ref.: Deed Book 4077, Page 664, Hamilton County, Ohio Recorder's Office

Situate in the City of Cincinnati, County of Hamilton, State of Ohio, and being more particularly described as follows, namely:

Beginning at a point on the south side of Fifth Street at the northeast corner of lot conveyed by Samuel Wiggins to Henry Closterman by deed recorded in Deed Book 284, page 476, one hundred and thirty-six and forty hundredths (136.40) feet, more or less, eastwardly from the southeast corner of Fifth and Vine Streets; thence running eastwardly with the south line of Fifth Street fifty-six and twenty-six hundredths (56.26) feet to the southwest corner of Fifth Street and Postal Place; thence running southwardly with the west line of Postal Place seventy-five and seven hundredths (75.07) feet to a point; thence running westwardly and parallel with Fifth Street fifty-six and twenty-six hundredths (56.26) feet to a point; thence running northwardly parallel to Postal Place seventy-five and seven hundredths (75.07) feet to the south line of Fifth Street, and the place of beginning, as per survey recorded in Book 29, Page 301, Surveyor's Records, Hamilton County, Ohio.

Tract V

Auditor's Parcel ID Nos.: 083-0001-0070 & -0071

Prior Instrument Ref.: Deed Book 4068, Page 167, Hamilton County, Ohio Recorder's Office

All that certain lot or parcel of land situated in the City of Cincinnati, County of Hamilton and State of Ohio, commencing at a point on the east side of Vine Street seventy-five (75) feet south from the southeast corner of Fifth and Vine Streets, at the southwest corner of the lot once owned by the heirs of Samual Wiggins; thence south on the east side of Vine Street 90 feet, and from these two points extending back eastwardly between lines parallel with Fifth Street and with each other 191 feet, more or less, to Stone Alley.

Tract VI

Auditor's Parcel ID No.: 083-0001-0072

Prior Instrument Ref.: Deed Book 4068, Page 170, Hamilton County, Ohio Recorder's Office

Situate in Cincinnati, Hamilton County, Ohio, and being the premises described as follows:

Lot 2 of the plat of subdivision made by the Sheriff of Hamilton County, Ohio, for George W. Jones, recorded in Book 101, Page 304 of the Recorder's Office of said county, said lot being 30 feet front on the east side of Vine Street between Fourth and Fifth Streets and running back east on parallel lines the same width at right angles to Vine Street 190 feet, more or less, to Stone Alley, being bounded on the north by Lot 1 of this subdivision and on the south by a 10-foot alley.

Tract VII

Auditor's Parcel ID Nos.: 083-0001-0080 through -0089

Prior Instrument Ref.: Deed Book 4078, Page 757, Hamilton County, Ohio Recorder's Office

Situate in the City of Cincinnati, County of Hamilton, and the State of Ohio,

Beginning at the southeast corner of Fifth Street and Postal Place (formerly Stone Alley); thence South along the easterly line of Postal Place two hundred twenty-four and ninety-six hundredths (224.96) feet to the south line of In Lot No. 165 on the original plan of the City of Cincinnati; thence east along said south line of said In Lot No. 165 one hundred twenty-one and fifty-one hundredths (121.51) feet to the northeast corner of a lot conveyed by Ann Gibson, et al. to the Union Savings Bank & Trust Company by deed

recorded in Deed Book 959, Page 64 of the Hamilton County, Ohio Records; thence south with the east line of said lot, two and fifty-four hundredths (2.54) feet; thence east sixty nine (69) feet to a point in the west line of Walnut Street ninety-seven and twenty-seven hundredths (97.27) feet, measured along the west line of Walnut Street, from the Northwest corner of Fourth & Walnut Streets (said point being in the north line of the north wall of The Fifth Third Union Trust Company building, and in the south line, extended eastwardly, of the south wall of the Sheraton Gibson Corporation Building); thence north along the west line of Walnut Street two hundred twenty-seven and thirty-five hundredths (227.35) feet to the Southwest corner of Fifth & Walnut Streets; thence west along the south side of Fifth Street one hundred ninety and sixty-five hundredths (190.65) feet to the place of beginning.

Tract VIII

Auditor's Parcel ID Nos.: 083-0001-0261

Prior Instrument Ref.: Deed Book 4107, Page 766, Hamilton County, Ohio Recorder's Office

Situate In Section 18, Town 4, Fractional Range 1, Cincinnati Township, Hamilton County, Ohio, being part of Postal Place and more particularly described as follows:

Beginning at the point of intersection of the south line of Fifth Street and the west line of Postal Place; thence South 8° 48' 30" East along the West line of Postal Place, 195.42 feet to its point of intersection with the north line of Honing Alley, thence North 81° 10' 30" East, along the north line of Honing Alley produced, 17.02 feet to the east line of Postal Place; thence North 9° 06' 30" West, along the east line of Postal Place, 195.42 feet to its point of intersection with the south line of Fifth Street; thence South 81° 10' 30" West, along the south line of Fifth Street produced, 16.00 feet to the point of beginning, containing 3,226 square feet. The description of this parcel is based on a survey made by the City of Cincinnati Under the direction of Thomas J. Howard.

RESERVING to the City of Cincinnati a permanent easement for a vehicular turnaround for public use situated at the intersection of Postal Place and Honing Alley to accommodate truck and other vehicular traffic movement from Honing Alley south to that portion of Postal Place not herein vacated; said easement being described as follows:

Situated in the City of Cincinnati, County of Hamilton, State of Ohio, anti being more particularly described as follows: Beginning at the intersection of the north line of Honing Alley and the east line of Postal Place; thence, west along said north line of Honing Alley 38.0 feet to an exterior building wall; thence, north along a building wall 22.5 feet to a point; thence, east along a building wall 15.5 feet to a point; thence, southeast along a building wall 32.0 feet, more or less, to the place of beginning; thence, east along a building wall 30.0 feet to a point; thence, south alone: a building wall 16.0 feet, more or less, to a point; thence, west along curb 30.0 feet to a point; thence, north along the east line of Postal Place a distance of 16.0 feet, more or less, to the place of beginning. The northern portion of the above-described easement is over an area of 602 square feet, more or less. The western portion of the above-described easement is over an area of 480 square feet, more or less, to a height of fifteen feet above the street elevation at elevation 563 mean sea level datum.

EXHIBIT B

tο

Amended and Restated Lease Agreement

Legal Description—Leased Premises

PARCEL I

Situate in the City of Cincinnati, County of Hamilton, and State of Ohio, and being all that part of the following described tract located above 541.67 feet above sea level as ascertained by the City of Cincinnati datum plane:

Situate in Section 18, Town 4, Fractional Range 1, Cincinnati Township, Hamilton County, Ohio, and being all of In Lot 191 and part of In Lots 165, 166, 167, 190, and 192 as recorded in Deed Book "E-2", Pages 62-66, Hamilton County, Recorder's Office, and also being all of Lots 1 and 2 and part of Postal Place as vacated by Ordinance No. 326-1977, of G. W. Jones' Subdivision as recorded in Deed Book 101, Page 304, Hamilton County, Ohio Recorder's Office, and more particularly described as follows:

Beginning at the point of intersection of the south line of Fifth Street and the east line of Vine Street; thence South 9° 10' 30" East along the east line of Vine Street 195.42 feet to its point of intersection with the north line of Honing Alley;

THENCE North 81° 10′ 30″ East along the north line of Honing Alley and said north line produced 208.61 feet to a point on the east line of Postal Place;

THENCE South 9° 06' 30" East along the east line of Postal Place 29.67 feet to a point in the north line of R. A. Skilken's property as recorded in Certificate No. 68857 of the Hamilton County, Ohio Registered Land Records:

THENCE North 81° 05' 45" East along the north line of said registered land 60.27 feet to a point;

THENCE North 8° 49' 30" West 225.00 feet to a point in the south line of Fifth Street;

THENCE South 81° 10′ 30″ West along the south line of Fifth Street 270.22 feet to the Point of Beginning, containing 54,473 square feet.

PARCEL II

Easements for the benefit of Parcel I as created by Deed of Easements - Fountain Square South Hotel Building Project, dated May 19, 1978, filed for record May 19, 1978, and recorded in Deed Book 4118, Page 432 of the Hamilton County, Ohio Records for the purposes described in that instrument over, under and across the land described therein. Subject to the terms, provisions, and conditions set forth in said instrument.

PARCEL III

Aerial Easements for the benefit of Parcel I as created by Grant of Easements for Air Space, dated May 20, 1981, filed for record June 9, 1981, and recorded in Deed Book 4212, Page 1245 of the Hamilton County, Ohio Records for encroachments of various widths and lengths of overhangs from existing building over the land described therein. Subject to the terms, provisions, and conditions set forth in said instrument.

Exhibit C

to

Amended and Restated Lease Agreement

Rent Example

Westin Cincinnati Additional Rent Calcuation Example (2019)			_
Gross Operating Revenues			Notes
Rooms		21,671,683	TOTES
Food and Beverage	\$ \$	5,449,245	
Other Operating Departments	Š	129,029	
Rent and Other	\$	1,619,520	
Total Gross Operating Revenues	\$	28,869,477	-
Expenses			
Rooms	\$	3,893,608	
Food and beverage	\$	3,306,669	
Other Operating Departments	\$	31,193	
Administrative and General	\$	2,716,158	
Advertising and Business Promotion	\$	3,514,710	
Property Maintenance and Energy	\$	1,924,608	
Management Fees	\$	786,942	
Real Estate and Property Taxes	\$	1,372,226	
Insurance	\$	94,863	
Equipment Rental and Leases	\$	173,069	
Other Costs*	\$	(48)	Example amount includes non-recurring owner expense and interest income
FF&E Reserve	\$	1,424,658	_
Total Expenses	\$	19,238,657	
Additional Expenses			
Basic Rent	\$	100,000	
Reimbursement to City for Property Taxes on Land	\$	315,304	-
Net Operating Profit	\$	9,215,516	A
Net Operating Profit Hurdle	\$	9,000,000	В
Amount Eligible for Additional Rent	\$	215,516	Equals A less B above
Additional Rent (10% of Amount Eligible)	\$	21,552	
Total Basic and Additional Rent Cap	_		
Basic Rent	s	100,000	
Adddtional Rent	\$	21,552	-
Total Basic and Additional Rent	\$	121,552	c
Rent Cap: 1.0% of Total Gross Operating Revenues	\$	288,695	D
Rent Payable	\$	121,552	Minimum of C or D above
Footnotes	_		

Basic Rent of \$100,000 used for illustrative purposes
 City Reimbursement or the additional tax required for the NNN lease structure using 64.3478% of the 2019 land tax bill for illustrative puposes.

^{*}Other costs include audit expenses, one time non-recurring or recurring owner expense, antenna income (contra-expense), prior year adjustments etc)

Exhibit D

to Amended and Restated Lease Agreement Additional Requirements

As used in this exhibit, the term "Developer" shall mean Lessee.

Developer and Developer's general contractor shall comply with all applicable statutes, ordinances, regulations, and rules of the government of the United States, State of Ohio, County of Hamilton, and City of Cincinnati (collectively, "Government Requirements"), including the Government Requirements listed below, to the extent that they are applicable. Developer hereby acknowledges and agrees that (i) the below listing of Government Requirements is not intended to be an exhaustive list of Government Requirements applicable to the Project, Developer, or Developer's contractors or employees, either on the City's part or with respect to any other governmental entity, and (ii) neither the City nor its Law Department is providing legal counsel to or creating an attorney-client relationship with Developer by attaching this Exhibit to the Lease.

This Exhibit identifies certain Government Requirements that may be applicable to the Project, Developer, or its general contractor, and, in certain instances, expands upon the obligations imposed by such Government Requirements by including contractual provisions in furtherance of the objectives thereof or, in some instances, required to be included in this Lease thereby. Additionally, in some instances the contractual provisions included in this Exhibit which impose obligations over and above any Government Requirements are a result of the formal adoption of policy objectives by City Council via the passage of Resolutions. City administration (including the City's Department of Community and Economic Development) is responsible for implementing the policy directives contained in such Resolutions, including, in certain circumstances, by adding specific contractual provisions in City contracts such as this Lease.

- (A) <u>City Building Code</u>. All construction work must be performed in compliance with City building code requirements.
- (B) <u>Lead Paint Regulations</u>. All work must be performed in compliance with Chapter 3742 of the Ohio Revised Code, Chapter 3701-32 of the Ohio Administrative Code, and must comply with OSHA's Lead in Construction Regulations and the OEPA's hazardous waste rules. All lead hazard abatement work must be supervised by an Ohio Licensed Lead Abatement Contractor/Supervisor.

(C) Small Business Enterprise Program.

- (i) Applicability. The applicability of Municipal Code Chapter 323 (Small Business Enterprise Program) is limited to construction contracts in excess of \$5,000. Municipal Code Chapter 323 defines "contract" as "a contract in excess of \$5,000.00, except types of contracts listed by the City purchasing agent as exempt and approved by the City Manager, for (a) construction, (b) supplies, (c) services, or (d) professional services." It defines "construction" as "any construction, reconstruction, improvement, enlargement, alteration, repair, painting, decorating, wrecking or demolition, of any public improvement the total overall project cost of which is fairly estimated by Federal or Ohio statutes to be more than \$4,000 and performed by other than full-time employees who have completed their probationary periods in the classified service of a public authority." To the extent Municipal Code Chapter 323 does not apply to this Lease, Developer is not subject to the various reporting requirements described in this Section (C).
- (ii) Requirement. The City has an aspirational goal that 30% of its total dollars spent for construction and 15% of its total dollars spent for supplies/services and professional services be spent with Small Business Enterprises ("SBE"s), which include SBEs owned by minorities and women. Accordingly, subject to clause (i) above, Developer and its general contractor shall use its best efforts and take affirmative steps to assure that SBEs are utilized as sources of supplies, equipment, construction, and services, with the goal of meeting 30% SBE participation for construction contracts

and 15% participation for supplies/services and professional services contracts. An SBE means a consultant, supplier, contractor, or subcontractor who is certified as an SBE by the City in accordance with Cincinnati Municipal Code ("CMC") Chapter 323. (A list of SBEs may be obtained from the Department of Economic Inclusion or from the City's web page, http://cincinnati.diversitycompliance.com.) Developer and its general contractor may refer interested firms to the Department of Economic Inclusion for review and possible certification as an SBE, and applications may also be obtained from such web page. If the SBE program is applicable to this Lease, as described in clause (i) above, Developer agrees to take (or cause its general contractor to take) at least the following affirmative steps:

- (1) Including qualified SBEs on solicitation lists.
- (2) Assuring that SBEs are solicited whenever they are potential sources. Contractor must advertise, on at least two separate occasions, both in local minority publications and in other local newspapers of general circulation, invitations to SBEs to provide services, to supply materials or to bid on construction contracts for the Project. Contractor is encouraged to use the internet and similar types of advertising to reach a broader audience, but these additional types of advertising cannot be used as substitutes for the above.
- (3) When economically feasible, dividing total requirements into small tasks or quantities so as to permit maximum SBE participation.
- (4) When needs permit, establishing delivery schedules that will encourage participation by SBEs.
- (iii) Subject to clause (i) above, if any subcontracts are to be let, Developer shall require the prime contractor to take the above affirmative steps.
- (iv) Subject to clause (i) above, Developer shall provide to the City, prior to commencement of the Project, a report listing all of the contractors and subcontractors for the Project, including information as to the owners, dollar amount of the contract or subcontract, and other information that may be deemed necessary by the City Manager. Developer or its general contractor shall update the report monthly by the 15th. Developer or its general contractor shall enter all reports required in this subsection via the City's web page referred to in clause (i) above or any successor site or system the City uses for this purpose. Upon execution of this Lease, Developer and its general contractor shall contact the Department of Economic Inclusion to obtain instructions, the proper internet link, login information, and password to access the site and set up the necessary reports.
- (v) Subject to clause (i) above, Developer and its general contractor shall periodically document its best efforts and affirmative steps to meet the above SBE participation goals by notarized affidavits executed in a form acceptable to the City, submitted upon the written request of the City. The City shall have the right to review records and documentation relevant to the affidavits. If affidavits are found to contain false statements, the City may prosecute the affiant pursuant to Section 2921.12, Ohio Revised Code.
- (vi) Subject to clause (i) above, failure of Developer or its general contractor to take the affirmative steps specified above, to provide fair and equal opportunity to SBEs, or to provide technical assistance to SBEs as may be necessary to reach the minimum percentage goals for SBE participation as set forth in Cincinnati Municipal Code Chapter 323, may be construed by the City as failure of Developer to use best efforts, and, in addition to other remedies under this Lease, may be a cause for the City to file suit in Common Pleas Court to enforce specific performance of the terms of this section.

(D) Equal Employment Opportunity.

(i) Applicability. Chapter 325 of the Cincinnati Municipal Code (Equal Employment Opportunity) applies (a) where the City expends more than \$5,000 under a non-construction contract, or (b) where the City spends or receives over \$5,000 to (1) employ another party to

construct public improvements, (2) purchase services, or (3) lease any real or personal property to or from another party. Chapter 325 of the Municipal Code does not apply where the contract is (a) for the purchase of real or personal property to or from another party, (b) for the provision by the City of services to another party, (c) between the City and another governmental agency, or (d) for commodities such as utilities.

- (ii) <u>Requirement.</u> If this Lease is subject to the provisions of Chapter 325 of the Cincinnati Municipal Code (the City of Cincinnati's Equal Employment Opportunity Program), the provisions thereof are hereby incorporated by reference into this Lease.
- (E) <u>Compliance with the Immigration and Nationality Act</u>. In the performance of its construction obligations under this Lease, Developer shall comply with the following provisions of the federal Immigration and Nationality Act: 8 U.S.C.A. 1324a(a)(1)(A) and 8 U.S.C.A. 1324a(a)(2). Compliance or noncompliance with those provisions shall be solely determined by final determinations resulting from the actions by the federal agencies authorized to enforce the Immigration and Nationality Act, or by determinations of the U.S.
- (F) <u>Prompt Payment</u>. The provisions of Chapter 319 of the Cincinnati Municipal Code, which provides for a "Prompt Payment System", apply to this Lease. Municipal Code Chapter 319 also (i) provides certain requirements for invoices from contractors with respect to the Prompt Payment System, and (ii) obligates contractors to pay subcontractors for satisfactory work in a timely fashion as provided therein.
- (G) <u>Conflict of Interest</u>. Pursuant to Ohio Revised Code 102.03, no officer, employee, or agent of the City who exercises any functions or responsibilities in connection with the planning or conducting of the Project may have any personal financial interest, direct or indirect, in Developer or in the Project, and Developer shall take appropriate steps to assure compliance.



Date: March 6, 2024

To: Mayor and Members of City Council 202400741

From: Sheryl M. M. Long, City Manager

Subject: 2023 STREET REHABILITATION PROGRAM REPORT WITH ADDENDUM

Reference Document #202301889

The Council at its session on September 13, 2023, referred the following item for review and report.

MOTION, dated 8/1/23, submitted by Councilmember Owens, WE HEREBY MOVE for the City Administration to provide an updated Street Rehabilitation Program Report, which was last conducted in 2012. The report should, at a minimum: Outline how many city dollars have been allocated and grant funds have been secured in each of the last five years; List the streets that have been entirely rehabilitated in each of the last five years, organized by neighborhood, and include the funding and its source (grant, City budget, etc.); List the Pavement Condition Index (PCI) average for each neighborhood in each of the last five years, as well as the 5-year average for each neighborhood; Assess the success or failure of the city's 100-lane mile per year goal and determine whether or not the goal is sustainable given current capacity, allocated funding, and construction, if determined not to be sustainable, the report should additionally recommend strategies the city can not only continue maintenance but improve its street PCI, including but not limited to reducing the number of lane miles used for road through conversions to parking spaces, bike lanes, and greenspaces; Identify a strategy for ensuring that, moving forward the cycle of repairs and rehabilitation will be aligned with the Justice 40 policy adopted by City Council on December 12, 2022 (item #2022-02260) and that underserved communities and census tracts are seeing forty percent (40%) of the projects in each cycle. Where possible, neighborhoods should be grouped by their current year in the 3-year cycle for rehabilitation assignments. WE FURTHER MOVE that this report should be updated yearly to better assist Council and residents in being aware of road quality.

Overview

The following report by the Department of Transportation and Engineering (DOTE) provides a comprehensive update on the City's Street Rehabilitation Program over the past five years. The updates include (1) funding, (2) list of rehabilitated streets, (3) the average Pavement Condition Index (PCI) per neighborhood, (4) 100-lane mile goal, and (5) Justice 40.

I. FUNDING

Over the last five years, a total of \$141,291,111 has been spent on street rehabilitation efforts. The dollars spent on street rehabilitation are a combination of city funds and leveraged grant funds. DOTE successfully captured a total of \$37,461,311 in grants that leveraged the city allocated funds over this period (\$103,829,800). External funding partners include the Southwest Ohio Regional Transit Authority (SORTA), the Ohio Department of Transportation (ODOT), and the Ohio, Kentucky, Indiana Regional Council of Governments (OKI). A detailed funding breakdown for Street Rehabilitation projects over the last five years can be found in Attachment #1.

II. BY NEIGHBORHOOD PCI AND STREET LIST

Over the past five years, the average weighted PCI in each neighborhood has decreased due to the lack of funding versus the rising construction costs. The list of Streets Rehabilitated in the last 5 years by neighborhood is summarized in Attachment #2. The list of neighborhoods with their average weighted Pavement Condition Index (PCI) and the average of the last 5 years is summarized in Attachment #3.

III. <u>100-LANE MILE GOAL</u>

DOTE's assessment of the City's 100-lane mile per year goal is simply that it is not a good measurement of the of the health of the street network. The goal is arbitrary and is not sustainable given the rising construction costs, allocated funding, and current contractor capacity. The weighted average PCI of the network is a better measure of the health of the streets. DOTE's goal is to maintain a weighted network average at or above 65.

IV. JUSTICE40

DOTE and the Street Rehabilitation Program are focused on transportation equity by identifying projects and submitting grant applications that meet the IIJA and IRA Justice 40 initiative. These project goals include connecting and reconnecting communities by improving multimodal connectivity; maximizing climate mitigation by reducing pavement widths; and improving the livability of our neighborhoods by using green infrastructure. Moving forward, the streets rehabilitated will align with the individual street's PCI rating and underserved communities per census tracts to meet the 40% objective.

Addendum

Question 1. How do other jurisdictions within Hamilton County rate the pavement conditions? What are the best practices to rate pavement conditions across the infrastructure/engineering environment?

Answer 1. These answers will take time to research. DOTE will follow up once the research is completed.

Question 2. Do we know the amount of lane miles we can feasibly pave per year; since 100 is aspirational.

Answer 2. Paving 60 lane miles per year is feasible within the scope of the current City budget projections.

Question 3. For neighborhoods with higher averages what has attributed to that? Those with lower averages?

Answer 3. Typically, the lower averages in pavement conditions are in neighborhoods with a high number of major streets e.g. Madison Avenue, Glenway Avenue, Reading Road which include many underground utilities/utility cuts. The higher averages in pavement conditions are in neighborhoods with a low number of major streets and have more asphalt pavement surfaces which is better for preventative maintenance than concrete pavement surfaces.

Question 4. Is 65 PCI the annual average we want to maintain, or is it over a certain amount of years?

Answer 4. The PCI of 65 is the network average that DOTE wants to maintain.

Question 5. What neighborhoods are considered disadvantaged?

Answer 5. Villages of Roll Hill, Millvale, English Woods, Lower Price Hill, Queensgate, Winton Hills, South Fairmount, West End, East Westwood, Avondale, Roselawn, Corryville, Mt. Airy. East Price Hill, Walnut Hills, South Cumminsville, CUF, North Fairmount, Paddock Hills, Westwood, Spring Grove Village, Carthage, North Avondale, Bond Hill, Mt. Auburn, Evanston, West Price Hill, Sedamsville, Riverside, College Hill

Question 6. If 65 is the goal per neighborhood, will this mean looking at a new cycle?

Answer 6. The 65 PCI goal is not per neighborhood. It is the goal for the entire City.

Question 7. How will we leverage outside funding using J40, based on the partners listed?

Answer 7. If the external funding partners have scoring criteria that uses J40, the City should get points in this category.

Question 8. Regarding Attachment 2 of the Street Rehab Report and "Lane Miles counted from 1/1/2018 to 12/31/2023 are approximately 628.2." Is 628.2 the total number of lane

miles rehabbed in the past six years? If so, does that mean on average we are hitting the "100 lane-mile" goal every year (628/6 = 104.6)?

Answer 8. Yes, 628.2 lane miles have been rehabbed over the past six years. Please see the breakdown below. After 2020, the cost of construction increased considerably and for the years of 2021, 2022, and 2023 DOTE has only averaged 64.4 lane miles across the City.

Year	Lane Miles
2018	203
2019	108
2020	117
2021	42
2022	94
2023	58

Attachments: #1 - Street Rehabilitation Funding Chart

#2 - List of Streets Paved since 2018

#3 - Pavement Condition Summary by Community

cc: John S. Brazina, Director, Transportation and Engineering

Attachment #2 2023 Street Rehabilitation Report Street Rehabilitation Funding Chart 2017 to 2023

Project	2017	2018	2019	2020	2021	2022	2023
Street Rehabilitation City Funding	\$15,636,400	\$16,832,800	\$17,552,800	\$14,793,000	\$17,109,000	\$16,175,000	\$17,100,000
Street Rehabilitation CAP Funding	\$14,400,000	\$11,400,000	\$9,100,000	\$10,000,000	\$2,000,000		
Outside Grants:							
Westwood Avenue Safety Improvements (OPWC)	\$1,128,987						
Riverside Dr and Vine St (Urban Paving)		\$1,852,293					
Montgomery Road Safety Improvements (OKI)		\$2,000,000					
Montgomery Road Safety Improvements (OPWC)		\$500,000					
Galbraith Rd Rehabilitation (OPWC)			\$700,000				
Red Bank Expressway (OPWC)			\$1,150,000				
Columbia Parkway Rehab Delta to Taft/Torrence (Urban Paving)				\$1,031,232			
Fairbanks & Delhi Safety Improvments (OPWC)				\$1,680,000			
Glenway Avenue Rehabilitation (OPWC)					\$1,400,000		
Juergens Avenue Reconstruction (OPWC)					\$900,000		
Ridge Avenue Rehabilitation (OPWC)					\$1,400,000		
Beekman St Pedestrian Safety Improvements (SORTA)					\$1,460,000		
Paxton Avenue Improvements (SORTA)					\$900,000		
River Road Rehabilitation (Urban Paving) Fairbanks to Anderson Ferry					\$1,591,336		
River Road Rehabilitation (SORTA) Fairbanks to Anderson Ferry					\$2,725,000		
Warsaw Avenue Improvements (SORTA)					\$2,125,000		
Erie & Rosslyn Improvements						\$2,160,000	
Fairbanks & Delhi Safety Improvments (SORTA)						\$1,680,000	
Jefferson Avenue Rehabilitation						\$2,400,000	
River Road Rehabilitation (Urban Paving) Anderson Ferry to Dart						\$2,139,262	
River Road Rehabilitation (SORTA) Anderson Ferry to Dart						\$2,400,000	
Harrison Avenue Safety Improvements							\$1,856,136
Gilbert Avenue Improvements							\$4,900,000
Edwards and Observatory (Urban Paving)							\$605,000
Warsaw Avenue Improvements (OPWC)							\$2,258,345
Subtotal Grants:	\$1,128,987				\$12,501,336		
Total:	\$31,165,387	\$32,585,093	\$28,502,800	\$27,504,232	\$31,610,336	\$26,954,262	\$26,719,481



City of Cincinnati Department of Transportation and Engineering Division of Engineering Sheryl M. M. Long, City Manager John S. Brazina, PE, Director Gregory D. Long, P.E., Deputy Director/ City Eng

Street Rehabilitation Program Final Pave Date Report by Community

Lane Miles counted from 1/1/2018 to 12/31/2023 are approximately 628.2.

Avondale

Lane Miles in this community that have been final paved are approximately 23.3.

Street	Limits	Year	Area (sy)	Length	Class	Final Pave Date
Alaska Av	Forest Av to Forest Park Dr	2018	3,675	1,133	5	07/12/2018
	Forest Park Dr to Glenwood Av	2018	1,331	438	5	07/12/2018
	Totals: 5,006 s y 1,571 ft					
Alter Pl	Term Sw Of S Fred Shuttlesworth Cir to Fred Sh	2020	1,123	411	5	10/31/2020
	Totals: 1,123 s y 411 ft					
Baxter Av	Norwich Ln to Bonfield Dr	2018	621	242	5	07/11/2018
	Norwich Av to Norwich Ln	2018	1,046	390	5	07/11/2018
	Totals: 1,667 s y 632 ft					
Baxter Av & Bonfield	to	2018	458	0	5	07/11/2018
	Totals: 458 s y ft					
Beldare Av	Vine St to Tower St	2022	1,154	358	5	09/20/2022
	Tower St to West St	2022	1,826	550	5	09/20/2022
	Totals: 2,980 s y 908 ft					
Blair Av	Term W Of Reading Rd to Reading Rd	2018	2,776	916	5	07/12/2018
	Totals: 2,776 s y 916 ft					
Bogart Av	Term S Of Glenwood Av to Glenwood Av	2022	1,651	494	5	10/03/2022
	Totals: 1,651 s y 494 ft					
Bonnieview Ln	Term Nw Of Dunkirk St to Dunkirk St	2018	451	115	5	07/11/2018
	Totals: 451 s y 115 ft					
Camden Av	Term Nw Of Washington Av to Washington Av	2018	2,116	818	5	07/02/2018
·	Totals: 2,116 s y 818 ft		·			

Note: Year shown is Program Year.

Street Rehabilitation Program - Final Pave Date Report by Neighborhood

Class Legend: 0: Residential; 1: Expressways/Freeways; 2: Arterial State & Federal Highways; 3: Principal Arterials; 4: Minor Arterials; 5: Collectors

Sunday, January 21, 2024

Page 1 of 179

Avondale

Lane Miles in this community that have been final paved are approximately 23.3.

Street	Limits	Year	Area (sy)	_		Final Pave Date
			, , ,	Ü		
Cleveland Av	Cleveland Ct to Term E Of Cleveland Ct	2022	586	148	5	10/04/2022
	Ridgeway Av to Cleveland Ct	2022	648	254	5	10/04/2022
	Hartford Pl to Ridgeway Av	2022	3,566	838	5	10/04/2022
	Reading Rd to Hartford Pl	2022	2,852	660	5	10/04/2022
	Totals: 7,652 s y 1,900 ft	_				
Cleveland Ct	Term S Of Cleveland Av to Cleveland Av	2022	533	194	5	10/03/2022
	Totals: 533 s y 194 ft	_				
Dakota Av	Dana Av to Marion Av	2018	1,988	510	5	07/02/2018
	Totals: 1,988 s y 510 ft	_				
Dakota Av & Marion	to	2018	367	0	5	07/02/2018
	Totals: 367 s y ft	_				
Dick St	Forest Av to Tallant Av	2020	891	418	5	10/24/2021
	Tallant Av to Term N Of Tallant Av	2020	724	344	5	10/24/2021
	Totals: 1,615 s y 762 ft					
Dunkirk St	Term S Of Bonnieview Ln to Bonnieview Ln	2018	400	79	5	07/11/2018
	Bonnieview Ln to Norwich Ln	2018	524	223	5	07/11/2018
	Norwich Ln to Term N Of Norwich Ln	2018	402	124	5	07/11/2018
	Totals: 1,325 s y 426 ft					
Dunkirk St & Bonniev	to	2018	275	0	5	07/11/2018
	Totals: 275 s y ft	_				
Eden Av	Forest Av to Irwin Pl	2018	1,853	555	5	07/12/2018
	Irwin Pl to Term N Of Irwin Pl	2018	659	199	5	07/12/2018
	Totals: 2,512 s y 754 ft	_				

Note: Year shown is Program Year.

Street Rehabilitation Program - Final Pave Date Report by Neighborhood

Class Legend: 0: Residential; 1: Expressways/Freeways; 2: Arterial State & Federal Highways; 3: Principal Arterials; 4: Minor Arterials; 5: Collectors

Sunday, January 21, 2024 Page 2 of 179

Avondale

Lane Miles in this community that have been final paved are approximately 23.3.

P II T L	Dick St to Dury Average St to Dick St rving St to Purdue St acoma Av to Irving Lossing St to Tacoma Randolph St to Lossin St to Randolph St t	St Av ng St		2020 2020 2020 2020 2020 2020	733 744 1,370 1,216	202 203 375	3 3 3	10/05/2021 10/05/2021 10/05/2021
<u>II</u> T L	rving St to Purdue S Cacoma Av to Irving Lossing St to Tacoma Randolph St to Lossi	St Av ng St		2020 2020	1,370	375	3	
T L	Cacoma Av to Irving Lossing St to Tacoma Randolph St to Lossin	St Av ng St		2020				10/05/2021
L	Lossing St to Tacoma Randolph St to Lossin	Av ng St			1,216	210		
	Randolph St to Lossi	ng St		2020	,	319	3	10/21/2021
n				2020	782	215	3	10/05/2021
<u> </u>	ine St to Randolph S	~ .		2020	809	188	3	10/05/2021
V		St		2020	925	205	3	10/05/2021
	Totals:	6,579 s y	1,707 ft	_				
Forest Av & Dick St t	to			2020	207	0	4	10/05/2021
	Totals:	207 s y	ft	<u></u>				
Forest Av & Duluth A t	to			2020	97	0	4	10/05/2021
	Totals:	97 s y	ft	<u></u>				
Forest Av & Irving St t	to			2020	317	0	4	10/05/2021
	Totals:	317 s y	ft					
Forest Av & Lossing S t	to	•		2020	220	0	4	10/05/2021
	Totals:	220 s y	ft					
Forest Av & Purdue S t	to			2020	218	0	4	10/05/2021
	Totals:	218 s y	ft					
Forest Av & Tacoma t	to	-		2020	506	0	4	10/05/2021
•	Totals:	506 s y	ft					
Forest Park Dr & Ala t	to	•		2018	262	0	5	07/12/2018
	Totals:	262 s y	ft					
Fred Shuttlesworth Ci A	Alter Pl to Reading R			2020	1,908	504	5	10/31/2020
_	Eaton Ln to Alter Pl			2020	2,281	590	5	10/31/2020
G	Greenwood Av to Eat	ton Ln		2020	1,909	491	5	10/31/2020
	Totals:	6,097 s y	1,585 ft			"		
Fredonia Av V	Whittier St to Melbor			2022	1,004	301	5	10/03/2022
	Aelbourne St to Ridg			2022	1,305	397	5	10/03/2022
	Totals:	2,309 s y	698 ft	•		"		

Note: Year shown is Program Year.

Street Rehabilitation Program - Final Pave Date Report by Neighborhood

Class Legend: 0: Residential; 1: Expressways/Freeways; 2: Arterial State & Federal Highways; 3: Principal Arterials; 4: Minor Arterials; 5: Collectors

Sunday, January 21, 2024 Page 3 of 179

Avondale

Lane Miles in this community that have been final paved are approximately 23.3.

	Dane W	1105 111 01115	community	tiiut iiu i C	Decii iiiiai	pu / cu ui	cappi	Ommutery 2010
Street	Limits			Year	Area (sy)	Length	Class	Final Pave Date
Gholson Av	Washington Av to Re	eading Rd		2018	5,662	1,732	5	06/30/2018
	Totals:	5,662 s y	1,732 ft					
Glen Este Pl	Walls St to Term E (Of Walls St		2018	1,247	463	5	07/11/2018
	Vine St to Walls St			2018	504	191	5	07/11/2018
	Totals:	1,751 s y	654 ft					
Glen Este Pl & Walls	to			2018	184	0	5	07/11/2018
	Totals:	184 s y	ft					
Greenwood Av	Fred Shuttlesworth	Cir to Burton	ı Av	2020	7,039	1,794	5	10/31/2020
	Washington Av to Fi	ed Shuttlesw	orth Cir	2020	2,460	637	5	10/31/2020
	Totals:	9,499 s y	2,431 ft					
Hartford Pl	Drexel Pl to Clevelar	nd Av		2022	1,194	381	5	09/20/2022
	Totals:	1,194 s y	381 ft					
Irwin Pl & Eden Av	to			2018	272	0	5	07/12/2018
	Totals:	272 s y	ft					
Larona Av	Northern Av to Rock	dale Av		2020	1,682	520	5	10/04/2021
	Totals:	1,682 s y	520 ft					
Larona Av & Rockdal	to	•		2018	209	0	5	10/02/2018
	Totals:	209 s y	ft					
Lexington Av	Magill Av to Glenwo	od Av		2022	1,479	482	5	10/04/2022
	Reading Rd to Magil	ll Av		2022	5,261	1,615	5	10/04/2022
	Totals:	6,740 s y	2,097 ft					
Lossing St	Forest Av to Ehrman	ı Av		2020	1,764	854	5	10/05/2021
	Totals:	1,764 s y	854 ft					
Magill Av	Hutchins Av to Lexi	ngton Av		2022	970	295	5	10/03/2022
	Totals:	970 s y	295 ft					
Merzen Ct	Vine St to Term Ne (Of Vine St		2018	1,294	463	5	06/30/2018
	Totals:	1,294 s y	463 ft			,		
Norwich Ln & Baxter	to			2018	203	0	5	07/11/2018
	Totals:	203 s y	ft					
-								

Note: Year shown is Program Year.

Street Rehabilitation Program - Final Pave Date Report by Neighborhood

Class Legend: 0: Residential; 1: Expressways/Freeways; 2: Arterial State & Federal Highways; 3: Principal Arterials; 4: Minor Arterials; 5: Collectors

Sunday, January 21, 2024 Page 4 of 179

Avondale

Lane Miles in this community that have been final paved are approximately 23.3.

Street	Limits	Year	Area (sy)	Length	Class	Final Pave Date
Norwich Ln & Dunkir	to	2018	366	0	5	07/11/2018
	Totals: 366 s y ft					
Perkins Av	Ridgeway Av to Blair Av	2022	1,430	445	5	09/21/2022
	Totals: 1,430 s y 445 ft					
Purdue St	Forest Av to Term N Of Forest Av	2020	1,583	809	5	10/05/2021
	Totals: 1,583 s y 809 ft					
Rockdale Av	Knott St to Term E Of Knott St	2018	3,480	740	5	10/02/2018
	Washington Av to Knott St	2018	981	227	5	10/02/2018
	Harvey Av to Washington Av	2018	2,864	638	5	10/02/2018
	Burnet Av to Harvey Av	2018	2,299	527	5	10/02/2018
	Wilson Av to Burnet Av	2018	2,947	763	5	10/02/2018
	Larona Av to Wilson Av	2018	1,014	316	5	10/02/2018
	Dury Av to Larona Av	2018	946	295	5	10/02/2018
	Totals: 14,530 s y 3,506 ft					
Rockdale Av & Knott	to	2018	242	0	5	10/02/2018
	Totals: 242 s y ft					
Shirley Dr	Walls St to Term E Of Walls St	2018	646	300	5	07/12/2018
	Totals: 646 s y 300 ft					
Spring House Ln	Term S Of Clinton Springs Av to Clinton Springs	2018	4,328	1,470	5	06/30/2018
	Totals: 4,328 s y 1,470 ft					
Tallant Av	Dick St to Haven St	2021	528	195	5	06/15/2021
	Totals: 528 s y 195 ft					
Tallant Av & Dick St	to	2020	170	0	5	10/24/2021
	Totals: 170 s y ft					
Tower St	Vine St to Beldare Av	2022	1,344	389	5	10/03/2022
	Totals: 1,344 s y 389 ft					
University Av	Vernon Pl to Reading Rd	2018	2,851	658	3	09/29/2018
-	Burnet Av to Vernon Pl	2018	1,685	354	3	09/29/2018
	Totals: 4,536 s y 1,012 ft					

Note: Year shown is Program Year.

Street Rehabilitation Program - Final Pave Date Report by Neighborhood

Class Legend: 0: Residential; 1: Expressways/Freeways; 2: Arterial State & Federal Highways; 3: Principal Arterials; 4: Minor Arterials; 5: Collectors

Sunday, January 21, 2024 Page 5 of 179

Avondale

Lane Miles in this community that have been final paved are approximately 23.3.

	Buile	TVIIICS III CIIIS	community	tiidt iid (C				ommutery 2010
Street	Limits			Year	Area (sy)	Length	Class	Final Pave Date
Washington Av	Rockdale Av to Fo	orest Av		2018	1,097	350	5	10/02/2018
	Forest Av to Glen	wood Av		2018	2,788	920	5	10/02/2018
	Totals:	3,885 s y	1,270 ft	<u></u>				
Washington Av & Roc	to			2018	296	0	5	10/02/2018
	Totals:	296 s y	ft					
Wehrman Av	Whittier St to Ter	m S Of Whittie	r St	2022	795	229	5	10/04/2022
	Totals:	795 s y	229 ft					
West St	Vine St to Beldare	Av		2020	637	195	5	10/05/2021
	Totals:	637 s y	195 ft					
West St & Beldare Av	to	•		2020	147	0	5	10/05/2021
	Totals:	147 s y	ft					
Whittier St	Van Buren Av to	Wehrman Av		2022	1,473	366	5	09/20/2022
	Reading Rd to Va	n Buren Av		2022	1,923	607	5	09/20/2022
	Totals:	3,396 s y	973 ft					
Wilson Av	Hearne Av to Nor	thern Av		2020	1,072	273	5	10/06/2021
	Northern Av to Ro	ockdale Av		2020	1,800	462	5	10/06/2021
	Rockdale Av to Fo	orest Av		2020	939	266	5	10/06/2021
	Forest Av to Ehrn	nan Av		2020	3,179	983	5	10/06/2021
	Ehrman Av to Bax	xter Av		2020	1,290	325	5	10/06/2021
	Totals:	8,280 s y	2,309 ft					
Wilson Av & Ehrman	to			2020	204	0	5	10/06/2021
	Totals:	204 s y	ft					
Wilson Av & Hearne	to			2020	415	0	5	10/06/2021
	Totals:	415 s y	ft					
Wilson Av & Norther	to	-		2020	307	0	5	10/06/2021
	Totals:	307 s y	ft					
Wilson Av & Rockdal	to	Ţ.		2020	521	0	5	10/06/2021
	Totals:	521 s y	ft	•	-			
Windham Av	Reading Rd to Ro			2022	5,472	1,724	5	10/03/2022
	Totals:	5,472 s y	1,724 ft			,		
-		/		_				

Note: Year shown is Program Year.

Street Rehabilitation Program - Final Pave Date Report by Neighborhood

Class Legend: 0: Residential; 1: Expressways/Freeways; 2: Arterial State & Federal Highways; 3: Principal Arterials; 4: Minor Arterials; 5: Collectors

Sunday, January 21, 2024 Page 6 of 179

Bond Hill

Lane Miles in this community that have been final paved are approximately 12.3.

Street	Limits			Year	Area (sy)	Length	Class	Final Pave Date
Andina Av & Rhode I	to			2018	301	0	5	10/12/2018
	Totals:	301 s y	ft					
Avonlea Av & Rhode	to			2018	339	0	5	10/12/2018
_	Totals:	339 s y	ft					
Berkley Av & Rhode I	to			2018	431	0	5	10/12/2018
	Totals:	431 s y	ft	_				
Catalina Av & Phanto	to			2019	199	0	5	09/20/2019
	Totals:	199 s y	ft	_				
Catalina Av & Rhode	to			2018	252	0	5	10/12/2018
	Totals:	252 s y	ft					
Dale Rd & Rhode Isla	to			2018	326	0	5	10/12/2018
	Totals:	326 s y	ft					
Dalewood Pl	Hermit Av to Rho	de Island Av		2019	1,850	833	5	09/20/2019
	Phantom Av to H	ermit Av		2019	1,585	723	5	09/20/2019
	Term W Of Phan	tom Av to Phantom	Av	2019	232	100	5	09/20/2019
	Totals:	3,667 s y 1	,656 ft	_				
Dalewood Pl & Hermi	to			2019	121	0	5	09/20/2019
	Totals:	121 s y	ft					
Dalewood Pl & Phant	to			2019	184	0	5	09/20/2019
	Totals:	184 s y	ft					
Dalewood Pl & Rhode	to			2018	208	0	5	10/12/2018
	Totals:	208 s y	ft					
Enclave Ln & Rhode I	to			2018	182	0	5	10/12/2018
	Totals:	182 s y	ft					
Faith St & Rhode Isla	to			2018	465	0	5	10/12/2018
	Totals:	465 s y	ft					
Garden Ln	Hermit Av to Rho	de Island Av		2021	1,810	818	5	08/30/2022
	Phantom Av to H	ermit Av		2021	1,600	726	5	08/30/2022
	Term W Of Phan	tom Av to Phantom	Av	2021	276	127	5	08/30/2022
<u> </u>	Totals:	3,686 s y 1	,671 ft					

Note: Year shown is Program Year.

Street Rehabilitation Program - Final Pave Date Report by Neighborhood

Class Legend: 0: Residential; 1: Expressways/Freeways; 2: Arterial State & Federal Highways; 3: Principal Arterials; 4: Minor Arterials; 5: Collectors

Sunday, January 21, 2024 Page 7 of 179

Bond Hill

Lane Miles in this community that have been final paved are approximately 12.3.

Street	Limits	Year	Area (sy)	_		Final Pave Date
				U		
Garden Ln & Rhode I		2018	248	0	5	10/12/2018
G 8: 1	Totals: 248 s y ft	2010	4 ==0	- 00		00/00/00/0
Grafton Av	Dale Rd to Portman Av	2019	1,578	598	5	09/20/2019
	Portman Av to Langdon Farm Rd	2019	4,045	1,361	5	09/20/2019
	Totals: 5,623 s y 1,959 ft					
Grafton Av & Portma	·	2019	214	0	5	09/20/2019
	Totals: 214 s y ft	T				
Joseph St	Yarmouth Pl to Reading Rd	2018	851	404	5	08/30/2018
	Matlock Av to Yarmouth Pl	2018	1,646	791	5	08/30/2018
	Oberlin Av to Matlock Av	2018	1,014	494	5	08/30/2018
	Term W Of Oberlin Av to Oberlin Av	2018	769	296	5	08/30/2018
	Totals: 4,279 s y 1,985 ft					
Joseph St & Matlock	to	2018	132	0	5	08/30/2018
	Totals: 132 s y ft					
Joseph St & Oberlin	to	2018	173	0	5	08/30/2018
	Totals: 173 s y ft					
Joseph St & Yarmout	to	2018	162	0	5	08/30/2018
•	Totals: 162 s y ft					
Lawn Av	Hermit Av to Rhode Island Av	2019	1,671	753	5	09/20/2019
	Phantom Av to Hermit Av	2019	1,636	748	5	09/20/2019
	Term W Of Phantom Av to Phantom Av	2019	912	421	5	09/20/2019
	Totals: 4,219 s y 1,922 ft					
Lawn Av & Phantom	to	2019	159	0	5	09/20/2019
	Totals: 159 s y ft					
Lawn Av & Rhode Isl	to	2018	292	0	5	10/12/2018
	Totals: 292 s y ft					
Matlock Av & Regent	Ţ	2018	156	0	5	10/18/2018
	Totals: 156 s v ft				-	
Matlock Av & Yarmo	,	2018	204	0	5	08/31/2018
	Totals: 204 s y ft			· ·		00,01,2010
	200000 2010 1					

Note: Year shown is Program Year.

Street Rehabilitation Program - Final Pave Date Report by Neighborhood

Class Legend: 0: Residential; 1: Expressways/Freeways; 2: Arterial State & Federal Highways; 3: Principal Arterials; 4: Minor Arterials; 5: Collectors

Sunday, January 21, 2024 Page 8 of 179

Bond Hill

Lane Miles in this community that have been final paved are approximately 12.3.

			J			1	· · · I I	
Street	Limits			Year	Area (sy)	Length	Class	Final Pave Date
Northampton Dr	Reading Rd to T	erm E Of Reading	Rd	2018	1,513	559	5	10/18/2018
	Totals:	1,513 s y	559 ft					
Northcutt Av & Rhod	to			2018	506	0	5	10/12/2018
	Totals:	506 s y	ft					
Oakdale Av & Regent	to			2018	327	0	5	10/18/2018
	Totals:	327 s y	ft	<u> </u>				
Oakdale Av & Yarmo	to	-		2018	255	0	5	08/31/2018
	Totals:	255 s y	ft	<u> </u>				
Oberlin Av & Yarmou	to	<u> </u>		2018	222	0	5	08/31/2018
	Totals:	222 s y	ft	<u> </u>				
Phantom Av	Lawn Av to Cata			2019	476	234	5	09/20/2019
	Catalina Av to B	erkley Av		2019	545	291	5	09/20/2019
	Totals:	1,021 s y	525 ft					
Portman Av & Rhode	to			2018	272	0	5	10/12/2018
	Totals:	272 s y	ft					
Reflection Ln & Rhod	to	-		2018	272	0	5	10/12/2018
	Totals:	272 s y	ft					
Regent Av	Oberlin Av to M	atlock Av		2018	1,625	473	5	10/18/2018
	Oakdale Av to O	berlin Av		2018	1,658	472	5	10/18/2018
	Paddock Rd to O	akdale Av		2018	1,720	497	5	10/18/2018
	Corinth Av to Pa	ddock Rd		2018	955	338	5	10/18/2018
	Term W Of Cori	nth Av to Corinth	Av	2018	857	326	5	10/18/2018
	Totals:	6,815 s y	2,106 ft					

Note: Year shown is Program Year.

Street Rehabilitation Program - Final Pave Date Report by Neighborhood

Class Legend: 0: Residential; 1: Expressways/Freeways; 2: Arterial State & Federal Highways; 3: Principal Arterials; 4: Minor Arterials; 5: Collectors

Sunday, January 21, 2024 Page 9 of 179

Bond Hill

Lane Miles in this community that have been final paved are approximately 12.3.

Street	Limits	Year	Area (sy)	Length	Class	Final Pave Da
Rhode Island Av	Ross Av to Lawn Av	2018	1,119	548	4	10/12/2018
	Lawn Av to Catalina Av	2018	904	431	4	10/12/2018
	Catalina Av to Berkley Av	2018	528	257	4	10/12/2018
	Berkley Av to Avonlea Av	2018	566	288	4	10/12/2018
	Avonlea Av to Northcutt Av	2018	532	276	4	10/12/2018
	Northcutt Av to Andina Av	2018	415	227	4	10/12/2018
	Andina Av to Garden Ln	2018	396	214	4	10/12/2013
	Garden Ln to Dalewood Pl	2018	363	191	4	10/12/2013
	Dalewood Pl to Dale Rd	2018	393	208	4	10/12/2013
	Dale Rd to Truitt Av	2018	489	267	4	10/12/2013
	Truitt Av to Cinc Nor Corpline	2018	267	144	4	10/12/2013
	Portman Av to Faith St	2018	871	223	4	10/12/2013
	Faith St to Enclave Ln	2018	1,231	315	4	10/12/201
	Enclave Ln to Rockingham Av	2018	326	83	4	10/12/201
	Rockingham Av to Reflection Ln	2018	1,109	283	4	10/12/201
	Reflection Ln to Langdon Farm Rd	2018	316	80	4	10/12/201
	Langdon Farm Rd to Yorktown Rd	2018	2,072	512	4	10/12/201
	Yorktown Rd to Sunwalk Dr	2018	670	165	4	10/12/201
	Sunwalk Dr to Seymour Av	2018	576	145	4	10/12/201
	Cinc Nor Corpline to Portman Av	2018	321	83	4	10/12/201
	Totals: 13,465 s y 4,940 ft					
Rhode Island Av & I	R to	2018	392	0	5	10/12/2013
	Totals: 392 s y ft					
Rhode Island Av & S	Su to	2018	361	0	5	10/12/201
	Totals: 361 s y ft					
Rhode Island Av & T	Fr to	2018	309	0	5	10/12/2018
	Totals: 309 s y ft					
Rhode Island Av & Y	Y to	2018	307	0	5	10/12/201
	Totals: 307 s y ft					

Note: Year shown is Program Year.

Street Rehabilitation Program - Final Pave Date Report by Neighborhood

Class Legend: 0: Residential; 1: Expressways/Freeways; 2: Arterial State & Federal Highways; 3: Principal Arterials; 4: Minor Arterials; 5: Collectors

Sunday, January 21, 2024 Page 10 of 179

Bond Hill

Lane Miles in this community that have been final paved are approximately 12.3.

Street	Limits	Year	Area (sy)	Length	Class	Final Pave Date
Rossmore Av	Coad Dr to Paddock Rd	0	1,281	581	5	06/01/2022
	Term W Of Coad Dr to Coad Dr	0	190	75	5	06/01/2022
	Totals: 1,471 s y 656 ft					
Towne St	Fishwick Dr to Paddock Rd	2018	5,375	1,121	3	10/18/2018
	Towne St To I-75 Nb Exwy Ramp to Fishwick Dr	2018	2,429	443	3	10/18/2018
	Township Av to Towne St To I-75 Nb Exwy Ram	2018	1,529	170	3	10/18/2018
	Totals: 9,333 s y 1,734 ft					
Towne St & Fishwick	to	2018	478	0	4	10/18/2018
	Totals: 478 s y ft					
Yarmouth Av	Yarmouth Pl to Reading Rd	2018	1,408	533	5	10/19/2018
	Matlock Av to Yarmouth Pl	2018	2,032	739	5	10/19/2018
	Oberlin Av to Matlock Av	2018	1,383	490	5	10/19/2018
	Oakdale Av to Oberlin Av	2018	1,434	468	5	10/19/2018
	Term W Of Oakdale Av to Oakdale Av	2018	1,380	386	5	10/19/2018
	Totals: 7,636 s y 2,616 ft					
Yarmouth Av & Yarm	to	2018	564	0	5	10/19/2018
	Totals: 564 s y ft					
Yarmouth Pl	Joseph St to Yarmouth Av	2018	538	257	5	10/22/2018
	Totals: 538 s y 257 ft					

California

Lane Miles in this community that have been final paved are approximately 7.2.

	Earle Willes III this community	tilut liu v	c been iiii	ai pavea i	ու շ աբբ	on ominately 7.2
Street	Limits	Year	Area (sy)	Length	Class	Final Pave Date
Alley #9	Rohde Av to Eldorado Av	2021	460	461	7	07/28/2021
	Totals: 460 s y 461 ft	_				
Berte St	Eldorado Av to Waits Av	2020	827	479	5	10/31/2020
	Rohde Av to Eldorado Av	2020	735	486	5	10/31/2020
	Kenwood Av to Rohde Av	2020	555	363	5	10/31/2020
	Renslar Av to Kenwood Av	2020	588	373	5	10/31/2020
	Totals: 2.704 s v 1.701 ft					

Note: Year shown is Program Year.

Street Rehabilitation Program - Final Pave Date Report by Neighborhood

Class Legend: 0: Residential; 1: Expressways/Freeways; 2: Arterial State & Federal Highways; 3: Principal Arterials; 4: Minor Arterials; 5: Collectors

Sunday, January 21, 2024 Page 11 of 179

California

Lane Miles in this community that have been final paved are approximately 7.2.

~		ne mnes m um	s community					oroximately 7.2
Street	Limits			Year	Area (sy)	Length	Class	Final Pave Date
Berte St & Eldorado	to			2020	339	0	5	10/31/2020
	Totals:	339 s y	ft	·				
Berte St & Renslar Av	to			2018	186	0	5	08/08/2018
	Totals:	186 s y	ft					
Berte St & Rohde Av	to			2020	258	0	5	10/31/2020
	Totals:	258 s y	ft					
Bryson St	Eldorado Av to	Waits Av		2020	694	478	5	10/31/2020
	Rohde Av to Eld	orado Av		2020	710	485	5	10/31/2020
	Kenwood Av to	Rohde Av		2020	636	386	5	10/31/2020
	Renslar Av to K	enwood Av		2020	504	377	5	10/31/2020
	Totals:	2,543 s y	1,726 ft					
Bryson St & Eldorado	to			2020	237	0	5	10/31/2020
	Totals:	237 s y	ft					
Bryson St & Renslar	to			2018	152	0	5	08/08/2018
	Totals:	152 s y	ft					
Bryson St & Rohde A	to			2020	158	0	5	10/31/2020
	Totals:	158 s y	ft					
Bryson St & Waits Av	to	-		2018	141	0	5	08/30/2018
	Totals:	141 s y	ft					
Croslin St	Renslar Av to K	enwood Av		2020	841	391	5	10/30/2020
	Kenwood Av to	Rohde Av		2020	804	378	5	10/30/2020
	Rohde Av to Eld	orado Av		2020	856	482	5	10/30/2020
	Eldorado Av to	Waits Av		2020	747	472	5	10/30/2020
	Totals:	3,248 s y	1,723 ft					
Croslin St & Eldorado	to	•	,	2020	224	0	5	10/31/2020
	Totals:	224 s y	ft		-			
Croslin St & Renslar	to	•		2018	156	0	5	08/08/2018
	Totals:	156 s y	ft	*		- 1		
Croslin St & Rohde A	to	y		2020	189	0	5	10/31/2020
	Totals:	189 s y	ft			· ·		
		-	C D. 1. 1.11.		E: 1	D D ()		

Note: Year shown is Program Year.

Street Rehabilitation Program - Final Pave Date Report by Neighborhood

Class Legend: 0: Residential; 1: Expressways/Freeways; 2: Arterial State & Federal Highways; 3: Principal Arterials; 4: Minor Arterials; 5: Collectors

Sunday, January 21, 2024 Page 12 of 179

California

Lane Miles in this community that have been final paved are approximately 7.2.

Street	Limits	Year	Area (sy)	Length	Class	Final Pave Date
Croslin St & Waits Av	to	2018	107	0	5	08/30/2018
	Totals: 107 s y ft					
Eldorado Av	Term W Of Valley Ford St to Valley Ford St	2020	157	78	5	10/30/2020
	Valley Ford St to Panama St	2020	254	204	5	10/30/2020
	Panama St to Berte St	2020	388	184	5	10/30/2020
	Berte St to Bryson St	2020	509	240	5	10/30/2020
	Bryson St to Croslin St	2020	482	228	5	10/30/2020
	Croslin St to Smith Al	2020	208	98	5	10/30/2020
	Smith Al to Alley #9	2020	545	254	5	10/30/2020
	Alley #9 to Linneman St	2020	231	102	5	10/30/2020
	Linneman St to Alley #10	2020	253	108	5	10/30/2020
	Alley #10 to Kellogg Av	2020	237	98	5	10/30/2020
	Totals: 3,263 s y 1,594 ft					
Eldorado Av & Pana	to	2020	161	0	5	11/03/2020
	Totals: 161 s y ft	<u>.</u>				
Eldorado Av & Valley	to	2020	127	0	5	11/03/2020
	Totals: 127 s y ft	_				
Koehler St	Renslar Av to Kenwood Av	2021	454	464	7	05/11/2021
	Totals: 454 s y 464 ft					
Linneman St	Waits Av to Term S Of Waits Av	2020	1,864	416	5	11/03/2020
	Totals: 1,864 s y 416 ft					
Linneman St & Waits	to	2018	331	0	5	08/30/2018
	Totals: 331 s y ft					
Panama St	Rohde Av to Eldorado Av	2020	760	500	5	10/28/2020
	Kenwood Av to Rohde Av	2020	652	385	5	10/28/2020
	Renslar Av to Kenwood Av	2020	582	386	5	10/28/2020
	Totals: 1,994 s y 1,271 ft					
Panama St & Renslar	to	2018	73	0	5	08/08/2018
	Totals: 73 s y ft					

Note: Year shown is Program Year.

Street Rehabilitation Program - Final Pave Date Report by Neighborhood

Class Legend: 0: Residential; 1: Expressways/Freeways; 2: Arterial State & Federal Highways; 3: Principal Arterials; 4: Minor Arterials; 5: Collectors

Sunday, January 21, 2024 Page 13 of 179

California

Lane Miles in this community that have been final paved are approximately 7.2.

Street	Limits	Year	Area (sy)	Length	Class	Final Pave Dat
Panama St & Rohde	to	2020	143	0	7	10/28/2020
	Totals: 143 s y ft					
Penn Av	Term Nw Of Kellogg Av to Kellogg Av	2020	4,636	1,394	5	10/31/2020
	Totals: 4,636 s y 1,394 ft					_
Pomeroy St	Renslar Av to Term S Of Renslar Av	2021	270	0	5	06/16/2021
	Totals: 270 s y ft					
Renslar Av	Panama St to Berte St	2018	232	201	5	08/08/2018
	Berte St to Bryson St	2018	267	225	5	08/08/2018
	Bryson St to Croslin St	2018	338	223	5	08/08/2018
	Croslin St to Pomeroy St	2018	1,276	749	5	08/08/2018
	Pomeroy St to Koehler St	2018	362	212	5	08/08/2018
	Koehler St to Kellogg Av	2018	271	152	5	08/08/2018
	Totals: 2,748 s y 1,762 ft					
Rohde Av	Panama St to Berte St	2020	289	197	5	10/28/2020
	Berte St to Bryson St	2020	339	233	5	10/28/2020
	Bryson St to Croslin St	2020	419	243	5	10/28/2020
	Croslin St to Smith Al	2020	208	104	5	10/28/2020
	Smith Al to Alley #9	2020	522	247	5	10/28/2020
	Linneman St to Linneman St	2020	168	79	5	10/28/2020
	Linneman St to Kellogg Av	2020	484	207	5	10/28/2020
	Totals: 2,430 s y 1,310 ft					
Salem Rd	Canoe Ct to Moon Valley Ln	2018	3,675	964	3	06/08/2018
	Kellogg Av To Salem Rd Ramp to Salem Rd To K	2019	404	724		09/13/2019
	Totals: 4,079 s y 1,688 ft					
Salem Rd & Moon Va	to	2018	285	0	3	06/08/2018
	Totals: 285 s y ft					
Smith Al	Rohde Av to Eldorado Av	2021	527	485	7	06/16/2021
	Totals: 527 s y 485 ft					
Two Mile Rd	Term Nw Of Sutton Av to Sutton Rd	2018	3,965	1,436	5	07/03/2018
	Totals: 3,965 s y 1,436 ft					

Note: Year shown is Program Year.

Street Rehabilitation Program - Final Pave Date Report by Neighborhood

Class Legend: 0: Residential; 1: Expressways/Freeways; 2: Arterial State & Federal Highways; 3: Principal Arterials; 4: Minor Arterials; 5: Collectors

Sunday, January 21, 2024 Page 14 of 179

California

Lane Miles in this community that have been final paved are approximately 7.2.

Street	Limits	Year	Area (sy)	Length	Class	Final Pave Date
Waits Av	Alley #10 to Kellogg Av	2018	328	83	5	08/30/2018
	Linneman St to Alley #10	2018	452	114	5	08/30/2018
	Croslin St to Linneman St	2018	1,214	525	5	08/30/2018
	Bryson St to Croslin St	2018	597	263	5	08/30/2018
	Berte St to Bryson St	2018	414	256	5	08/30/2018
	Term Sw Of Berte St to Berte St	2020	498	442	5	10/31/2020
	Totals: 3.503 s v 1.683 ft					

Camp Washington

Lane Miles in this community that have been final paved are approximately 5.3.

Street	Limits	Year	Area (sy)	Length	Class	Final Pave Date
Alfred St	Colerain Av to Cook St	2020	941	248	5	11/03/2020
	Cook St to Spring Grove Av	2020	883	228	5	11/03/2020
	Totals: 1,824 s y 476 ft					
Arlington St	Colerain Av to Spring Grove Av	2022	2,544	770	3	09/19/2022
	Totals: 2,544 s y 770 ft					
Avon Pl	Meeker St to Spring Grove Av	2022	641	252	5	10/05/2022
	Totals: 641 s y 252 ft					
Bates Al	Henshaw Av to Colerain Av	2018	497	192	7	08/08/2018
	Totals: 497 s y 192 ft			•		•
Bates Av	Sidney Av to Henshaw Av	2018	1,113	350	5	08/08/2018
	Henshaw Av to Colerain Av	2018	716	208	5	08/08/2018
	Term E Of Sidney Av to Sidney Av	2018	479	157	5	08/08/2018
	Totals: 2,308 s y 715 ft					
Brashears St	Term E Of Spring Grove Av to Spring Grove Av	2020	777	245	5	11/03/2020
	Totals: 777 s y 245 ft					
Cook St	Draper St to Alfred St	2022	1,473	465	5	10/06/2022
	Alfred St to Straight St	2022	1,838	569	5	10/06/2022
	Totals: 3,311 s y 1,034 ft					
Cook St & Straight St	to	2020	318	0	5	11/03/2020
	Totals: 318 s y ft					

Note: Year shown is Program Year.

Street Rehabilitation Program - Final Pave Date Report by Neighborhood

Class Legend: 0: Residential; 1: Expressways/Freeways; 2: Arterial State & Federal Highways; 3: Principal Arterials; 4: Minor Arterials; 5: Collectors

Sunday, January 21, 2024 Page 15 of 179

Camp Washington

Lane Miles in this community that have been final paved are approximately 5.3.

Street	Limits	Year	Area (sy)	Length	Class	Final Pave Date
Draper St	Spring Grove Av to Term W Of Spring Grove A	v 2020	561	104	5	05/24/2023
-	Cook St to Spring Grove Av	2022	859	222	5	10/06/2022
	Totals: 1,420 s y 326 ft					_
Ethan Av	Colerain Av to Spring Grove Av	2022	2,191	861	5	10/05/2022
	Totals: 2,191 s y 861 ft					
Garrard Av	Hopple St to Elam St	2022	1,190	286	5	09/19/2022
	Totals: 1,190 s y 286 ft					
Henshaw Av	Bates Av to Bates Al	2018	308	96	5	08/08/2018
	Totals: 308 s y 96 ft					
Henshaw Av & Bates	to	2018	159	0	7	08/08/2018
	Totals: 159 s y ft					
Henshaw Av & Bates	to	2018	304	0	5	08/08/2018
	Totals: 304 s y ft					_
Meeker St	Hopple St to Avon Pl	2022	545	213	5	09/19/2022
	Totals: 545 s y 213 ft					
Monmouth Av	Colerain Av to Spring Grove Av	2022	2,758	789	5	09/19/2022
	Totals: 2,758 s y 789 ft					
Sidney Av	Marshall Av to Bader St	2022	1,696	535	5	10/06/2022
	Bader St to Township St	2022	1,276	397	5	10/06/2022
	Township St to Rachel St	2022	1,276	396	5	10/06/2022
	Rachel St to Term N Of Rachel St	2022	1,164	324	5	10/06/2022
	Totals: 5,412 s y 1,652 ft	<u> </u>				
Sidney Av & Bates Av	to	2018	198	0	5	08/08/2018
	Totals: 198 s y ft					
Straight St	Term E Of Colerain Av to Colerain Av	2020	1,254	311	5	04/26/2021
	Colerain Av to Cook St	2020	797	205	5	04/26/2021
	Cook St to Spring Grove Av	2020	940	242	5	04/26/2021
	Spring Grove Av to Valley St	2020	1,508	377	5	04/26/2021
	Totals: 4,498 s y 1,135 ft					

Note: Year shown is Program Year.

Street Rehabilitation Program - Final Pave Date Report by Neighborhood

Class Legend: 0: Residential; 1: Expressways/Freeways; 2: Arterial State & Federal Highways; 3: Principal Arterials; 4: Minor Arterials; 5: Collectors

Sunday, January 21, 2024 Page 16 of 179

Carthage

Lane Miles in this community that have been final paved are approximately 8.8.

Street	Limits	Year	Area (sy)	Length	Class	Final Pave Date
63rd St	Oak St to Rosewood St	2018	1,195	338	5	08/10/2018
	Totals: 1,195 s y 338 ft					
64th St	Fairpark Av to Rosewood St	2018	1,925	612	5	08/10/2018
	Totals: 1,925 s y 612 ft					
65th St	Fairpark Av to Rosewood St	2018	2,080	637	5	08/10/2018
	Term Se Of to Fairpark Av	2018	1,116	460		08/10/2018
	Totals: 3,197 s y 1,097 ft					
66th St	Vine St to Fairpark Av	2018	1,041	321	5	08/10/2018
	Fairpark Av to Fairpark Av	2018	298	92	5	08/10/2018
	Fairpark Av to Van Kirk Av	2018	857	263	5	08/10/2018
	Van Kirk Av to Rosewood St	2018	1,080	341	5	08/10/2018
	Totals: 3,275 s y 1,017 ft					
67th St	Vine St to Lebanon St	2019	693	271	5	07/20/2020
	Totals: 693 s y 271 ft					
69th St	Vine St to Lebanon St	2019	882	274	5	07/20/2020
	Vine St to Cedar Al	2020	514	157	5	09/26/2020
	Cedar Al to Fairpark Av	2020	528	162	5	09/26/2020
	Fairpark Av to Van Kirk Av	2020	1,293	404	5	09/26/2020
	Van Kirk Av to Boake Al	2020	1,014	311	5	09/26/2020
	Boake Al to Term Nw Of Boake Al	2020	518	162	5	09/26/2020
	Totals: 4,748 s y 1,470 ft					_
70th St	Vine St to Poplar Ln	2019	483	150	5	07/20/2020
	Vine St to Cedar Al	2019	527	160	5	07/20/2020
	Cedar Al to Fairpark Av	2019	512	159	5	07/20/2020
	Fairpark Av to Van Kirk Av	2019	1,304	399	5	07/20/2020
	Van Kirk Av to Boake Al	2019	1,025	311	5	07/20/2020
	Boake Al to Term Nw Of Boake Al	2019	608	186	5	07/20/2020
	Poplar Ln to Term Se Of Poplar Ln	2019	358	110	5	07/20/2020
	Totals: 4,816 s y 1,475 ft					

Note: Year shown is Program Year.

Street Rehabilitation Program - Final Pave Date Report by Neighborhood

Class Legend: 0: Residential; 1: Expressways/Freeways; 2: Arterial State & Federal Highways; 3: Principal Arterials; 4: Minor Arterials; 5: Collectors

Sunday, January 21, 2024 Page 17 of 179

Carthage

Lane Miles in this community that have been final paved are approximately 8.8.

Street	Limits	Year	Area (sy)	Length	Class	Final Pave Date
72nd St	Market Pl to Longview St	2020	564	123	5	09/26/2020
	Term Nw Of Market Pl to Market Pl	2020	459	94	5	09/26/2020
	Totals: 1,022 s y 217 ft	·				
73rd St	Term E Of Dillward St to Dillward St	2018	727	333	5	08/10/2018
	Totals: 727 s y 333 ft					_
Dillward Pl & Dillwar	to	2018	32	0	5	08/10/2018
	Totals: 32 s y ft					
Dillward St	Seymour Av to Dillward Pl	2018	1,160	558		08/10/2018
	Dillward Pl to 73rd St	2018	1,160	558		08/10/2018
	73rd St to North Bend Rd	2018	657	307	5	08/10/2018
	Totals: 2,976 s y 1,423 ft					
Dillward St & W 73rd	to	2018	122	0	5	08/10/2018
	Totals: 122 s y ft					
E 67th St & Lebanon	to	2019	137	0	5	07/20/2020
	Totals: 137 s y ft					
E 69th St & Lebanon	to	2019	193	0	5	07/20/2020
	Totals: 193 s y ft					
Fairpark Av & W 65t	to	2018	212	0	5	08/10/2018
	Totals: 212 s y ft					
Fairpark Av & W 66t	to	2018	188	0	5	08/10/2018
	to	2018	175	0	5	08/10/2018
	Totals: 363 s y ft					
Lebanon St	66th St to 67th St	2019	1,461	622	5	07/20/2020
	67th St to 69th St	2019	1,174	498	5	07/20/2020
	Totals: 2,635 s y 1,120 ft					
Longview St	Seymour Av to 72nd St	2020	992	310	5	09/26/2020
	72nd St to Granite Al	2020	525	163	5	09/26/2020
	Granite Al to Market Pl	2020	865	269	5	09/26/2020
	Totals: 2,383 s y 742 ft					

Note: Year shown is Program Year.

Street Rehabilitation Program - Final Pave Date Report by Neighborhood

Class Legend: 0: Residential; 1: Expressways/Freeways; 2: Arterial State & Federal Highways; 3: Principal Arterials; 4: Minor Arterials; 5: Collectors

Sunday, January 21, 2024 Page 18 of 179

Carthage

Lane Miles in this community that have been final paved are approximately 8.8.

Street	Limits	Year		Length		Final Pave Date
Market Pl	Seymour Av to 72nd St	2020	991	311	5	09/26/2020
	Totals: 991 s y 311 ft					***************************************
Redeagle Wv	Van Kirk Av to Term Nw Of Van Kirk Av	2020	1,196	360	5	09/26/2020
	Totals: 1,196 s y 360 ft	•				
Rosewood St	Seymour Av to Term Ne Of W Seymour Av	2018	805	548	5	08/10/2018
	Totals: 805 s y 548 ft					
Van Kirk Av	66th St to Redeagle Wy	2020	840	298	5	09/26/2020
	Redeagle Wy to 68th St	2020	1,244	464	5	09/26/2020
	68th St to Unnamed Al	2020	500	150	5	09/26/2020
	Unnamed Al to 69th St	2020	502	148	5	09/26/2020
	69th St to Blue Rock Al	2020	470	147	5	09/26/2020
	Blue Rock Al to 70th St	2020	480	149	5	09/26/2020
	70th St to Flint Al	2020	1,350	415	5	09/26/2020
	Flint Al to Seymour Av	2020	466	140	5	09/26/2020
	Totals: 5,851 s y 1,911 ft					
Van Kirk Av & W 66t	to	2018	237	0	5	08/10/2018
	Totals: 237 s y ft					
Vine St	Anthony Wayne Av to 75th St	2019	335	77	2	08/30/2019
	75th St to Fairpark Av	2019	2,173	505	2	08/30/2019
	Fairpark Av to Byrnes Lake Ct	2019	979	219	2	08/30/2019
	Byrnes Lake Ct to De Camp Av	2019	6,510	1,400	2	08/30/2019
	Totals: 9,997 s y 2,201 ft					
Vine St & Byrnes Lak	to	2019	326	0	2	08/30/2019
	Totals: 326 s y ft					
Vine St & E 77th St &	to	2019	1,118	0	2	08/30/2019
<u> </u>	Totals: 1,118 s y ft	•				
Vine St & W 75th St	to	2019	286	0	2	08/30/2019
	Totals: 286 s y ft					
		-				

Note: Year shown is Program Year.

Street Rehabilitation Program - Final Pave Date Report by Neighborhood

Class Legend: 0: Residential; 1: Expressways/Freeways; 2: Arterial State & Federal Highways; 3: Principal Arterials; 4: Minor Arterials; 5: Collectors

Sunday, January 21, 2024 Page 19 of 179

CBD

Lane Miles in this community that have been final paved are approximately 9.2.

Street	Limits	Year	Area (sy)	Length	Class	Final Pave Date
5th St	Broadway to Lawrence St	2019	2,497	160	2	04/28/2020
	Sycamore St to Broadway	2019	2,955	407	2	04/28/2020
	Main St to Sycamore St	2019	2,148	363	2	04/28/2020
	Lawrence St to Sentinel St	2019	801	110	2	04/28/2020
	Sentinel St to Pike St	2019	240	15	2	04/28/2020
	Totals: 8,642 s y 1,055 ft					
Barry Larkin Wy	Joe Nuxhall Wy to Broadway	2019	5,139	888	2	07/01/2020
	Totals: 5,139 s y 888 ft					
Bedinger St	Broadway to Eggleston Av	2019	643	296	5	09/01/2020
_	Totals: 643 s y 296 ft					
Bowen St	7th St to 8th St	0	190	232	7	06/16/2023
	Totals: 190 s y 232 ft		,			
Broadway	4th St to Masonic Al	2019	443	97	2	09/25/2020
	6th St to New St	2019	884	175	2	09/25/2020
	New St to 7th St	2019	802	163	2	09/25/2020
	7th St to 8th St	2019	716	145	2	09/25/2020
	8th St to Bedinger St	2019	644	127	2	09/25/2020
	Bedinger St to 9th St	2019	616	121	2	09/25/2020
	9th St to Eggleston Av	2019	579	115	2	09/25/2020
	Masonic Al to 5th St	2019	1,215	266	2	09/25/2020
	Procter And Gamble Plz to 6th St	2019	985	392	2	09/25/2020
	5th St to Procter And Gamble Plz	2019	1,081	392	2	09/25/2020
	Totals: 7,962 s y 1,993 ft					
Broadway & Bedinge	er to	2019	183	0	3	09/25/2020
	Totals: 183 s y ft					
Broadway & E 5th St	t to	2019	808	0	2	09/25/2020
	Totals: 808 s y ft		,			
Broadway & New St	to	2019	282	0	3	09/25/2020
	Totals: 282 s y ft					

Note: Year shown is Program Year.

Street Rehabilitation Program - Final Pave Date Report by Neighborhood

Class Legend: 0: Residential; 1: Expressways/Freeways; 2: Arterial State & Federal Highways; 3: Principal Arterials; 4: Minor Arterials; 5: Collectors

Sunday, January 21, 2024 Page 20 of 179

CBD

Lane Miles in this community that have been final paved are approximately 9.2.

Street	Limits			Year	Area (sv)	Length		Final Pave Date
College St	6th St to Lhommedie	1 A1		2019	198	102	7	08/11/2020
Conege St	Lhommedieu Al to 7t			2019	181	102	7	08/11/2020
	Totals:		102 ft	2019	101			00/11/2020
C.I. I' DI		380 s y	102 It	2010	1.012	1.40		0.4/21/2020
Columbia Pkwy	5th St to Culvert St	1.014	4.40.0:	2019	1,012	142	2	04/21/2020
	Totals:	1,012 s y	142 ft	1	т г			T
E 5th St & Lawrence	to			2019	326	0	2	04/28/2020
	Totals:	326 s y	ft					
E 7th St To Gilbert A	7th St to Gilbert Av I	Ramp		2019	2,091	200	2	04/28/2020
	Totals:	2,091 s y	200 ft					
E 8th St To Gilbert A	Gilbert Av to 8th St			2019	2,628	329	6	04/22/2020
	Totals:	2,628 s y	329 ft					_
Egan Al	Mcfarland St to 4th S	it		2019	204	204	7	07/21/2020
	Totals:	204 s y	204 ft					
Elm St	3rd St to Mcfarland S	St		2019	857	167	2	06/30/2020
	Benham Al to 4th St			2019	591	118	2	06/30/2020
	4th St to 5th St			2019	1,989	360	2	10/21/2021
	Totals:	3,437 s y	645 ft					_
Elm St & McFarland	to	-		2019	486	0	2	06/30/2020
	Totals:	486 s y	ft					_
Elm St & W 4th St	to			2019	944	0	3	06/30/2020
	Totals:	944 s y	ft					
Gano St	Vine St to Ruth Lyon	s Ln		2019	408	190	7	05/26/2020
	Totals:	408 s y	190 ft					
Gano St & Ruth Lyon	to	•		2019	74	0	5	05/26/2020
•	Totals:	74 s y	ft	•				

Note: Year shown is Program Year.

Street Rehabilitation Program - Final Pave Date Report by Neighborhood

Class Legend: 0: Residential; 1: Expressways/Freeways; 2: Arterial State & Federal Highways; 3: Principal Arterials; 4: Minor Arterials; 5: Collectors

Sunday, January 21, 2024 Page 21 of 179

CBD

Lane Miles in this community that have been final paved are approximately 9.2.

Street	Limits			Year	Area (sy)	Length	Class	Final Pave Date
Garfield Pl	Vine St to Doerr Al			2019	208	68	4	07/21/2020
	Doerr Al to Baldwin	Al		2019	530	211	4	07/21/2020
	Baldwin Al to Race S	t		2019	211	83	4	07/21/2020
	Race St to Ira Al			2019	182	77	4	07/21/2020
	Ira Al to Elm St			2019	719	297	4	07/21/2020
	Race St to Elm St			2019	873	372	4	07/21/2020
	Vine St to Doerr Al			2019	158	68	4	07/21/2020
	Doerr Al to Race St			2019	702	296	4	07/21/2020
	Totals:	3,583 s y	1,472 ft					
George St	Elm St to Plum St			2019	1,243	392	5	07/20/2020
	Totals:	1,243 s y	392 ft					
Mehring Wy	Mehring Wy to Joe N	uxhall Wy		2019	5,292	1,571	2	07/01/2020
	Mehring Wy to Elm S	St		2019	4,670	1,571	2	07/01/2020
	Totals:	9,961 s y	3,142 ft					
Ogden Pl	Vine St to Race St			2019	796	408	5	07/17/2020
	Totals:	796 s y	408 ft					
Oneidia Al	Vine St to Doerr Al			2019	113	102	7	08/19/2022
	Doerr Al to Baldwin	Al		2019	253	214	7	08/19/2022
	Baldwin Al to Race S	t		2019	104	102	7	08/19/2022
	Totals:	469 s y	418 ft					
Pancoast Al	9th St to Court St			2020	266	179	7	08/12/2020
	Totals:	266 s y	179 ft					
Pike St	3rd St to Lytle St			2019	488	155	5	04/21/2020
	Lytle St to 4th St			2019	278	87	5	04/21/2020
	4th St to 5th St			2019	410	55	5	04/21/2020
	Totals:	1,177 s y	297 ft					
Pike St & Lytle St	to			2019	193	0	5	04/21/2020
	Totals:	193 s y	ft		,			
Postal Al	4th St to Honing Al	<u> </u>		2019	133	134	7	08/10/2020
	Totals:	133 s y	134 ft	*				

Note: Year shown is Program Year.

Street Rehabilitation Program - Final Pave Date Report by Neighborhood

Class Legend: 0: Residential; 1: Expressways/Freeways; 2: Arterial State & Federal Highways; 3: Principal Arterials; 4: Minor Arterials; 5: Collectors

Sunday, January 21, 2024 Page 22 of 179

ויי		

Lane Miles in this community that have been final paved are approximately 9.2.

Street	Limits			Year	Area (sy)	Length	Class	Final Pave Date
Ruth Lyons Ln	6th St to Gano St			2019	339	184	5	05/26/2020
	Totals:	339 s v	184 ft					

Clifton

Lane Miles in this community that have been final paved are approximately 5.3.

Street	Limits	Year	Area (sy)	Length	Class	Final Pave Date
Amazon Av	Clifton Av to Egbert Av	2018	1,945	774	5	10/09/2018
	Egbert Av to Term W Of Egbert Av	2018	927	361	5	10/09/2018
	Totals: 2,872 s y 1,135 ft			·		
Amazon Av & Egbert	to	2018	244	0	5	10/09/2018
	Totals: 244 s y ft	_				
Egbert Av	Amazon Av to Term N Of Amazon Av	2018	2,865	1,096	5	10/09/2018
	Totals: 2,865 s y 1,096 ft	_				
Evening Star Ln	Morrison Av to Term W Of Morrison Av	2018	1,578	605	5	10/10/2018
	Totals: 1,578 s y 605 ft	_				
Loraine Av	Brookline Av to Clifton Av	2018	2,728	793	5	10/09/2018
	Totals: 2,728 s y 793 ft	_				
Manor Hill Dr	Ludlow Av to Term N Of Ludlow Av	2019	2,025	962	5	09/21/2019
	Totals: 2,025 s y 962 ft	_				
Mcalpin Av	Middleton Av to Durban Dr	0	5,784	1,525	4	10/15/2018
	Clifton Av to Middleton Av	2019	3,334	880	4	09/23/2019
	Totals: 9,119 s y 2,405 ft	=				
Oxford Ter	Hosea Av to Brookline Av	2019	1,315	534	5	09/21/2019
	Totals: 1,315 s y 534 ft	_				
Parkwood Pl	Vine St to Term W Of Vine St	2018	898	332	5	10/06/2018
	Totals: 898 s y 332 ft					
Warren Av	Clifton Av to Middleton Av	2019	2,904	909	5	09/21/2019
	Middleton Av to Term W Of Middleton Av	2019	1,984	616	5	09/21/2019
	Totals: 4,888 s y 1,525 ft	_				
Warren Av & Middlet	to	2019	442	0	5	09/21/2019
	Totals: 442 s y ft	=				

Note: Year shown is Program Year.

Street Rehabilitation Program - Final Pave Date Report by Neighborhood

Class Legend: 0: Residential; 1: Expressways/Freeways; 2: Arterial State & Federal Highways; 3: Principal Arterials; 4: Minor Arterials; 5: Collectors

Sunday, January 21, 2024 Page 23 of 179

	• C4	
('I	iftoi	1
\ ~ I	11 471	

Lane Miles in this community that have been final paved are approximately 5.3.

				•				•
Street	Limits			Year	Area (sy)	Length	Class	Final Pave Date
Wirham Pl	Gano Av to Mori	rison Av		2018	1,579	494	5	10/10/2018
	Totals:	1,579 s y	494 ft					
Wuest St & Kessler A	to			2018	507	0	5	06/30/2018
	Totals:	507 s y	ft					

College Hill

Lane Miles in this community that have been final paved are approximately 18.7.

Street	Limits	Year	Area (sv)	Length	Class	Final Pave Dat
Amberwood Ln		2019	251	85	5	11/25/2019
Amberwood Ln	Hollywood Av to Term N Of Hollywood Av	2019	251	85	3	11/25/2019
	Totals: 251 s y 85 ft					T
Ambrose Av	Lantana Av to Salvia Av	0	1,560	668	5	04/28/2021
	Salvia Av to Hamilton Av	0	2,097	914	5	04/28/2021
	Totals: 3,658 s y 1,582 ft	<u></u>				
Argus Rd & Homeside	to	2019	889	0	5	11/19/2019
	Totals: 889 s y ft					
Belleair Pl	Term S Of Laurelwood Cir to Laurelwood Cir	0	189	87	5	08/26/2022
	Laurelwood Cir to North Bend Rd	0	1,761	469	5	08/26/2022
	Totals: 1,950 s y 556 ft					
Bobolink Dr	Oak Knoll Dr to Brushwood Av	2018	2,402	929	5	08/13/2018
	Brushwood Av to Galbraith Rd	2018	1,903	750	5	08/13/2018
	Totals: 4,304 s y 1,679 ft					
Brushwood Av & Bob	to	2018	428	0	5	08/13/2018
	Totals: 428 s y ft					
Buddleia Ct	Term Se Of Lyonia Ct to Lyonia Ct	2020	1,474	503	5	09/15/2020
	Lyonia Ct to Scarletoak Dr	2020	474	189	5	09/15/2020
	Totals: 1,948 s y 692 ft	·		•		,
Budmar Av	Marlowe Av to Elkton Pl	2019	1,741	648	5	11/20/2019
	Totals: 1,741 s y 648 ft					
Casey Dr	Ashtree Dr to Term W Of Ashtree Dr	2019	3,287	678	5	10/24/2019
	Totals: 3,287 s y 678 ft					
	-	_				

Note: Year shown is Program Year.

Street Rehabilitation Program - Final Pave Date Report by Neighborhood

Class Legend: 0: Residential; 1: Expressways/Freeways; 2: Arterial State & Federal Highways; 3: Principal Arterials; 4: Minor Arterials; 5: Collectors

Sunday, January 21, 2024 Page 24 of 179

College Hill

Lane Miles in this community that have been final paved are approximately 18.7.

Street	Limits	Year	Area (sy)	Length	Class	Final Pave Date
Davey Av	Larch Av to Linden Dr	2020	827	315	5	09/25/2020
	Linden Dr to Llanfair Av	2020	1,212	462	5	09/25/2020
	Totals: 2,039 s y 777 ft	_				
East Wy	North Wy to Groesbeck Rd	2019	693	242	5	11/06/2019
	Totals: 693 s y 242 ft	_				
East Wy & North Wy	to	2019	765	0	5	11/06/2019
	Totals: 765 s y ft	<u></u>				
Ebony Ln	Term E Of Scarlet Dr to Scarlet Dr	2023	267	91	5	11/13/2023
	Scarlet Dr to Kingsford Dr	2023	553	210	5	11/13/2023
	Kingsford Dr to Sunridge Dr	2023	520	199	5	11/13/2023
	Totals: 1,340 s y 500 ft	<u>-</u> .				
Edwood Av	Amberwood Ct to Oak Knoll Dr	2019	988	380	5	11/25/2019
	Totals: 988 s y 380 ft	_				
Elkton Pl	Lantana Av to Gladys Av	0	2,910	1,285	5	04/28/2021
	Gladys Av to Hamilton Av	0	582	252	5	04/28/2021
	Totals: 3,492 s y 1,537 ft	_				
Elsie Av	Term S Of Cedar Av to Cedar Av	0	1,596	630	5	04/28/2021
	Totals: 1,596 s y 630 ft	<u></u>				
Folchi Dr	Redcedar Dr to Groesbeck Rd	2019	3,213	1,259	5	11/06/2019
	Totals: 3,213 s y 1,259 ft	_				
Gladys Av	Elkton Pl to North Bend Rd	0	869	377	5	04/28/2021
	Totals: 869 s y 377 ft					
Homeside Av	Atwood Av to Leffingwell Av	2019	1,941	753	5	11/19/2019
	Leffingwell Av to Kenneth Av	2019	727	281	5	11/19/2019
	Kenneth Av to Term W Of Kenneth Av	2019	400	148	5	11/19/2019
	Totals: 3,068 s y 1,182 ft					
Kenneth Av	Cedar Av to Atwood Av	2019	762	290	5	11/19/2019
	Atwood Av to Homeside Av	2019	722	277	5	11/19/2019
	Totals: 1,484 s y 567 ft					

Note: Year shown is Program Year.

Street Rehabilitation Program - Final Pave Date Report by Neighborhood

Class Legend: 0: Residential; 1: Expressways/Freeways; 2: Arterial State & Federal Highways; 3: Principal Arterials; 4: Minor Arterials; 5: Collectors

Sunday, January 21, 2024 Page 25 of 179

College Hill

Lane Miles in this community that have been final paved are approximately 18.7.

Street	Limits	Year		Length		Final Pave Date
Kenneth Av & Atwoo		2019	259	0	5	11/19/2019
Kelliteli AV & Atwoo	Totals: 259 s y ft	2017	237	U		11/17/2017
Kenneth Av & Homesi		2019	259	0	5	11/19/2019
	Totals: 259 s v ft	2015	207	Ū		11,13,12013
Kiefer Ct	Groesbeck Rd to Term N Of Groesbeck Rd	2019	1,168	399	5	11/06/2019
	Totals: 1,168 s y 399 ft	Į.	, ,	· ·		
Kingsford Dr	Term S Of Ebony Ln to Ebony Ln	2023	1,427	475	5	11/13/2023
	Totals: 1,427 s y 475 ft	1				
Kirkland Dr	Archland Dr to Orleans Ct	2020	3,852	1,480	5	09/25/2020
	Plantation Wy to Term N Of	2020	299	114	5	09/25/2020
	Totals: 4,151 s y 1,594 ft					_
Lantana Av	Groesbeck Rd to Cedar Av	0	3,536	1,116	5	04/28/2021
	Cedar Av to Marlowe Av	0	1,108	437	5	04/28/2021
	Marlowe Av to Ambrose Av	0	725	282	5	04/28/2021
	Ambrose Av to Elkton Pl	0	465	182	5	04/28/2021
	Elkton Pl to North Bend Rd	0	1,110	446	5	04/28/2021
	Totals: 6,944 s y 2,463 ft					
Laurelwood Cir	Term E Of Belleair Pl to Belleair Pl	0	1,158	420	5	08/26/2022
	Totals: 1,158 s y 420 ft					
Laurelwood Cir & Bel	to	0	154	0	5	08/26/2022
	Totals: 154 s y ft	=.				
Leafwood Dr	Term S Of Redcedar Dr to Redcedar Dr	2020	1,347	524	5	09/25/2020
	Redcedar Dr to Term Nw Of Redcedar Dr	2020	1,110	254	5	09/25/2020
	Totals: 2,457 s y 778 ft	_ ,				
Leffingwell Av & Ho	to	2019	281	0	5	11/19/2019
	Totals: 281 s y ft					
Loiswood Dr	Oak Knoll Dr to Term N Of Oak Knoll Dr	2020	243	94	5	09/25/2020
	Totals: 243 s y 94 ft	=				

Note: Year shown is Program Year.

Street Rehabilitation Program - Final Pave Date Report by Neighborhood

Class Legend: 0: Residential; 1: Expressways/Freeways; 2: Arterial State & Federal Highways; 3: Principal Arterials; 4: Minor Arterials; 5: Collectors

Sunday, January 21, 2024 Page 26 of 179

College Hill

Lane Miles in this community that have been final paved are approximately 18.7.

Street	Limits	Year		Length		Final Pave Date
			` • /	U		
Meadowvista Ct	Roxie Ln to Springbrook Dr	2020	1,057	396	5	09/25/2020
	Springbrook Dr to Term E Of Springbrook Dr	2020	1,149	359	5	09/25/2020
	Totals: 2,205 s y 755 ft		1			
Nahant Av	Term S Of Llanfair Av to Llanfair Av	2020	1,490	504	5	09/15/2020
	Totals: 1,490 s y 504 ft		, ,			
North Bend Rd	Marie Av to Argus Rd	0	396	65	3	07/01/2019
	Cinc Sprgtp Corpline to Marie Av	0	649	104	3	07/01/2019
	Totals: 1,045 s y 169 ft					
North Wy	East Wy to West Wy	2019	358	137	5	11/06/2019
	Totals: 358 s y 137 ft					
Oak Knoll Dr	Edwood Av to Devonwood Dr	2020	2,148	835	5	09/25/2020
	Devonwood Dr to Loiswood Dr	2020	2,569	989	5	09/25/2020
	Loiswood Dr to Term W Of	2020	478	206	5	09/25/2020
	Totals: 5,196 s y 2,030 ft					
Orleans Ct	Term Sw Of Kirkland Dr to Kirkland Dr	2019	2,826	864	5	11/25/2019
	Totals: 2,826 s y 864 ft					
Pasadena Av	Hamilton Av to Belmont Av	2020	1,118	407	5	09/25/2020
	Totals: 1,118 s y 407 ft					
Piqua Av	Cedar Av to Term Ne Of Cedar Av	0	1,200	418	5	04/28/2021
_	Totals: 1,200 s y 418 ft					
Redcedar Dr	Term S Of Sugarberry Ct to Sugarberry Ct	2020	467	120	5	09/25/2020
L	Sugarberry Ct to Folchi Dr	2020	331	129	5	09/25/2020
	Folchi Dr to Leafwood Dr	2020	1,177	457	5	09/25/2020
	Leafwood Dr to Groesbeck Rd	2020	755	291	5	09/25/2020
	Totals: 2,731 s y 997 ft					
Reid Av	Term E Of Hamilton Av to Hamilton Av	2019	3,677	1,388	5	11/26/2019
L	Totals: 3,677 s y 1,388 ft			,		
Roxie Ln	Term E Of Meadowvista Ct to Meadowvista Ct	2020	748	204	5	09/25/2020
-	Totals: 748 s y 204 ft			<u> </u>	-	

Note: Year shown is Program Year.

Street Rehabilitation Program - Final Pave Date Report by Neighborhood

Class Legend: 0: Residential; 1: Expressways/Freeways; 2: Arterial State & Federal Highways; 3: Principal Arterials; 4: Minor Arterials; 5: Collectors

Sunday, January 21, 2024 Page 27 of 179

College Hill

Lane Miles in this community that have been final paved are approximately 18.7.

Street	Limits	Year	Area (sy)	Length	Class	Final Pave Date
Scarlet Dr	Term S Of Ebony Ln to Ebony Ln	2023	1,414	479	5	11/13/2023
	Totals: 1,414 s y 479 ft					
Scarletoak Dr	Term Se Of Elderberry Ct to Elderberry Ct	2020	2,345	866	5	09/15/2020
	Elderberry Ct to Buddleia Ct	2020	338	130	5	09/15/2020
	Buddleia Ct to Aldermont Ct	2020	138	54	5	09/15/2020
	Aldermont Ct to North Bend Rd	2020	522	166	5	09/15/2020
	Totals: 3,342 s y 1,216 ft					
Spruceglen Dr	Cinc Sprgtp Corpline to Plantation Wy	2020	296	116	5	09/25/2020
	Totals: 296 s y 116 ft					
Sugarberry Ct	Redcedar Dr to Term W Of Redcedar Dr	2020	1,060	243	5	09/25/2020
	Totals: 1,060 s y 243 ft					
Sunridge Dr	Term S Of Venetian Ter to Venetian Ter	2023	2,057	720	5	11/14/2023
	Venetian Ter to Ebony Ln	2023	2,158	838	5	11/14/2023
	Ebony Ln to CinclSprgtp Corpline	2023	165	63	5	11/14/2023
	Totals: 4,380 s y 1,621 ft					
Teakwood Av	Edwood Av to Devonwood Dr	2019	2,717	1,112	5	11/25/2019
	Totals: 2,717 s y 1,112 ft					
Townevista Dr	Term Sw Of Center Hill Av to Center Hill Av	2018	3,806	1,440	5	08/31/2018
	Totals: 3,806 s y 1,440 ft					
Venetian Ter	Sunridge Dr to Waldway Ln	2019	549	210	5	11/20/2019
	Waldway Ln to Tahiti Dr	2019	519	197	5	11/20/2019
	Totals: 1,068 s y 407 ft					
Venetian Ter & Sunri	to	2019	412	0	5	11/20/2019
	Totals: 412 s y ft					
Venetian Ter & Wald	to	2019	415	0	5	11/20/2019
	Totals: 415 s y ft					
Waldway Ln	Term S Of Venetian Ter to Venetian Ter	2023	914	353	5	11/13/2023
	Venetian Ter to Term N Of Venetian Ter	2023	2,293	819	5	11/13/2023
	Totals: 3,207 s y 1,172 ft					
<u></u>	·					

Note: Year shown is Program Year.

Street Rehabilitation Program - Final Pave Date Report by Neighborhood

Class Legend: 0: Residential; 1: Expressways/Freeways; 2: Arterial State & Federal Highways; 3: Principal Arterials; 4: Minor Arterials; 5: Collectors

Sunday, January 21, 2024 Page 28 of 179

College Hill

Lane Miles in this community that have been final paved are approximately 18.7.

	Lane wines in this communi	ty mat nave	occii iiiia	paveu ai	c appi	Oximately 10.7
Street	Limits	Year	Area (sy)	Length	Class	Final Pave Date
West Wy	North Wy to Kenneth Av	2019	772	300	5	11/06/2019
	Totals: 772 s y 300 ft					
West Wy & North W	y to	2019	851	0	5	11/06/2019
	Totals: 851 s y ft					
Wintrop Av	Term S Of Llanfair Av to Llanfair Av	2020	1,386	499	5	09/15/2020
	Totals: 1,386 s y 499 ft					
Wionna Av	Edwood Av to Term W Of Edwood Av	2020	580	267	5	09/25/2020
	Totals: 580 s y 267 ft					
Wittlou Av	Term E Of Hamilton Av to Hamilton Av	0	2,371	931	5	09/15/2020
	Term E Of Hamilton Av to Hamilton Av	2019	2,371	931	5	11/26/2019
	Totals: 4,741 s y 1,862 ft					

Columbia Tusculum

Lane Miles in this community that have been final paved are approximately 11.8.

Street	Limits	Year	Area (sy)	Length	Class	Final Pave Date
Almsgate Ln & Tuscul	to	2018	112	0	5	08/04/2018
	Totals: 112 s y ft					
Columbia Pkwy	Stanley Av to Tusculum Av	2019	2,660	525	2	09/27/2019
	Strafer St to Stanley Av	2019	999	185	2	09/27/2019
	Broughton St to Strafer St	2019	472	91	2	09/27/2019
	Mcdowell St to Broughton St	2019	491	93	2	09/27/2019
Hoge St to Mcdowell St			292	49	2	09/27/2019
	Delta Av to Hoge St Columbia Wb Pkwy to Columbia Eb Pkwy To Be			386	2	09/27/2019
				5,577	2	09/27/2019
	Columbia Pkwy to Deltamont Ln	2019	15,170	4,682	2	09/27/2019
	Tusculum Av to Columbia Wb Pkwy	2019	11,443	1,856	2	09/27/2019
	Totals: 50,372 s y 13,444 ft					
Columbia Pkwy & Br	to	2019	0	0	2	09/27/2019
	Totals: s y ft					
Columbia Pkwy & Ho	to	2019	883	0	5	09/27/2019
	Totals: 883 s y ft					_

Note: Year shown is Program Year.

Street Rehabilitation Program - Final Pave Date Report by Neighborhood

Class Legend: 0: Residential; 1: Expressways/Freeways; 2: Arterial State & Federal Highways; 3: Principal Arterials; 4: Minor Arterials; 5: Collectors

Sunday, January 21, 2024 Page 29 of 179

Columbia Tusculum

Lane Miles in this community that have been final paved are approximately 11.8.

Street	Limits		Year	Area (sy)	Length	Class	Final Pave Date
Columbia Pkwy & Mc	to		2019	608	0	5	09/27/2019
-	Totals: 60	8 s y ft					
Columbia Pkwy & Sta	to		2019	552	0	5	09/27/2019
-	Totals: 55	2 s y ft					
Columbia Pkwy & Str	to		2019	335	0	5	09/27/2019
-	Totals: 33	5 s y ft					
Columbia Pkwy & Tu	to		2019	423	0	5	09/27/2019
	Totals: 42	3 s y ft					
Delaware Ridge Ln &	to	*	2018	191	0	5	08/04/2018
		1 s y ft					
Donham Av	Eastern Av to Morris Pl	•	2018	737	231	5	08/08/2018
	Totals: 73	7 s y 231 ft					
Donham Av & Morris		•	2018	162	0	5	08/08/2018
	Totals: 16	2 s y ft					
Elsinboro Rd & Tuscu	to	•	2018	223	0	5	08/04/2018
	Totals: 22	3 s y ft					
Golden Hollow Av	Term N Of Golden Av to Go	olden Av	2019	879	364	5	10/10/2019
		9 s y 364 ft			'		
Morris Pl	Tusculum Av to Donham Av	7	2018	1,214	490	5	08/08/2018
	Stanley Av to Tusculum Av		2018	1,404	556	5	08/08/2018
	Totals: 2,61	8 s y 1,046 ft					
Torrence Ct	Term S Of Whitman Ct to V	Vhitman Ct	2019	933	262	5	10/04/2019
	Whitman Ct to Torrence Ct		2019	155	50	5	10/04/2019
	Torrence Ct to Torrence Pk	wy	2019	562	238	5	10/04/2019
	Totals: 1,65	0 s y 550 ft					
Tusculum Av	Alms Park Dr to Elsinboro	Rd	2018	2,226	783	5	08/04/2018
	Elsinboro Rd to Delaware R	Ridge Ln	2018	471	159	5	08/04/2018
	Delaware Ridge Ln to Viney		2018	478	166	5	08/04/2018
	Almsgate Ln to Alms Park I)r	2018	1,767	611	5	08/04/2018
	Totals: 4,94	2 s y 1,719 ft					

Note: Year shown is Program Year.

Street Rehabilitation Program - Final Pave Date Report by Neighborhood

Class Legend: 0: Residential; 1: Expressways/Freeways; 2: Arterial State & Federal Highways; 3: Principal Arterials; 4: Minor Arterials; 5: Collectors

Sunday, January 21, 2024 Page 30 of 179

Columbia Tusculum

Lane Miles in this community that have been final paved are approximately 11.8.

		•			1		•
Street	Limits		Year	Area (sy)	Length	Class	Final Pave Date
Tusculum Av & Alms	to		2018	910	0	5	08/04/2018
	Totals: 910 s y	ft					
Vineyard Pl	Stanley Av to Vineyard Bluff Ln		2018	398	166	5	08/04/2018
	Vineyard Bluff Ln to Tusculum Av		2018	3,524	1,502	5	08/04/2018
	Totals: 3,922 s v 1,668 t	ft					

Corryville

Lane Miles in this community that have been final paved are approximately 3.2.

Charlton St F	to Totals: Memillan St to We Totals: Eucleden Al to Ed Euclid Av to Eucled Van St to Euclid A Short Vine St to V	638 s y len Av eden Al	ft 154 ft	0 2018	254 638 825	154	5	09/27/2018
Charlton St F	Mcmillan St to W Totals: Eucleden Al to Ed Euclid Av to Eucl Van St to Euclid A	illiam H Taft Rd 638 s y len Av eden Al	-	2018		,		06/19/2020
Charlton St F	Totals: Eucleden Al to Ed Euclid Av to Eucl Van St to Euclid A	638 s y len Av eden Al	154 ft	2018		,		06/19/2020
F	Eucleden Al to Ed Euclid Av to Eucl Van St to Euclid A	len Av eden Al	154 ft		825	204		
F	Euclid Av to Euclovan St to Euclid A	eden Al			825	204		
<u>\</u>	Van St to Euclid A					204	5	10/03/2018
<u> </u>		Av		2018	791	196	5	10/03/2018
S	Short Vine St to V			2018	735	186	5	10/03/2018
		/an St		2018	761	195	5	10/03/2018
	Totals:	3,113 s y	781 ft					
E Rochelle St & Semi 1	to			2018	297	0	5	09/27/2018
	Totals:	297 s y	ft					
Eden Av (Goodman Dr to P	anzeca Wy		2018	2,252	575	4	09/29/2018
F	Panzeca Wy to Al	bert Sabin Wy		2018	1,364	311	4	09/29/2018
	Totals:	3,616 s y	886 ft					
Eden Av & Albert Sab 1	to			2018	299	0	5	09/29/2018
	Totals:	299 s y	ft					
Eden Av & Panzeca 1	to			2018	350	0	5	09/29/2018
	Totals:	350 s y	ft	·		•		
Erkenbrecher Av I	Dury Av to Burne	et Av		0	3,083	709	3	11/05/2018
	Totals:	3,083 s y	709 ft					
Hilton Pl V	William H Taft Ro	d to Burnet Av		2018	1,050	348	5	10/04/2018
	Totals:	1,050 s y	348 ft					

Note: Year shown is Program Year.

Street Rehabilitation Program - Final Pave Date Report by Neighborhood

Class Legend: 0: Residential; 1: Expressways/Freeways; 2: Arterial State & Federal Highways; 3: Principal Arterials; 4: Minor Arterials; 5: Collectors

Sunday, January 21, 2024 Page 31 of 179

Corryville

Lane Miles in this community that have been final paved are approximately 3.2.

Lane wines in this community					C DCCII IIII	ui pu i cu c	n c upp	ozimutely 5.2
Street	Limits			Year	Area (sy)	Length	Class	Final Pave Date
Louis Av	Euclid Av to Tern	n E Of Euclid A	v	2018	1,977	583	5	10/01/2018
	Vine St to Euclid Av				1,431	434	5	10/01/2018
	Totals:	3,408 s y	1,017 ft					
Louis Av & Euclid Av	to			2018	258	0	5	10/01/2018
	Totals:	258 s y	ft					
Rochelle St	Short Vine St to S	eminole St		2018	461	114	5	09/27/2018
	Totals:	461 s y	114 ft					
Shea Pl	Highland Av to Bu	urnet Av		2018	612	364	5	10/04/2018
	Totals:	612 s y	364 ft					
Van St & E Charlton	to			2018	108	0	5	10/03/2018
	Totals:	108 s y	ft					
Vaughn St	University Av to F	Rochelle St		2018	1,057	393	5	09/29/2018
	Totals:	1,057 s y	393 ft					

CUF

Lane Miles in this community that have been final paved are approximately 4.2.

Street	Limits	Year	Area (sy)	Length	Class	Final Pave Date
Addison St	Unnamed Al to Halstead St	2018	1,275	415	5	09/30/2018
	Totals: 1,275 s y 415 ft	<u></u>				
Bosley St	Moerlein Av to Clifton Av	2018	1,473	461	5	09/30/2018
	Totals: 1,473 s y 461 ft	<u></u>				
Detzel Pl & Moerlein	to	2018	201	0	5	09/27/2018
	Totals: 201 s y ft	<u></u>				
Emming St	Clifton Av to Wheeler St	2018	440	144	5	10/02/2018
	Wheeler St to Stratford Av	2018	1,851	626	5	10/02/2018
	Stratford Av to Victor St	2018	161	63	5	10/02/2018
	Victor St to Term W Of Victor St	2018	443	177	5	10/02/2018
	Totals: 2,894 s y 1,010 ft	<u></u>				
Eureka Ter	Term S Of Parker St to Parker St	2018	259	106	5	09/28/2018
	Parker St to Term N Of Parker St	2018	269	111	5	09/28/2018
	Totals: 528 s y 217 ft					

Note: Year shown is Program Year.

Street Rehabilitation Program - Final Pave Date Report by Neighborhood

Class Legend: 0: Residential; 1: Expressways/Freeways; 2: Arterial State & Federal Highways; 3: Principal Arterials; 4: Minor Arterials; 5: Collectors

Sunday, January 21, 2024 Page 32 of 179

CUF

Lane Miles in this community that have been final paved are approximately 4.2.

a	Lane wines in this con	illiullity			_		
Street	Limits		Year	Area (sy)	Ü		Final Pave Date
Eureka Ter & Parker	•		2018	127	0	5	09/27/2018
	Totals: 127 s y	ft	Ī				
Fargo Al	South Term to Rush St		2018	328	218	7	09/30/2018
	Totals: 328 s y 21	18 ft					
Foxhall Ct	Term W Of Fairview Av to Fairview Av	v	2018	94	123	5	07/02/2018
	Totals: 94 s y 12	23 ft					
Halstead St	Rush St to Unnamed Al		2018	942	311	5	09/30/2018
	Unnamed Al to Eliza St		2018	590	188	5	09/30/2018
	Eliza St to Addison St		2018	131	41	5	09/30/2018
	Addison St to Mcnally St		2018	644	195	5	09/30/2018
	Menally St to Kottman St		2018	398	153	5	09/30/2018
	Kottman St to Kottman St		2018	233	91	5	09/30/2018
	Kottman St to Straight St		2018	634	259	5	09/30/2018
	Totals: 3,572 s y 1,23	38 ft					
Halstead St & Addiso	to		2018	161	0	5	09/30/2018
	Totals: 161 s y	ft					
Halstead St & Eliza St	to		2018	205	0	5	09/30/2018
	Totals: 205 s y	ft					
Halstead St & Kottma	to		2018	101	0	5	09/30/2018
	Totals: 101 s y	ft					
Halstead St & Mcnall	to		2018	163	0	5	09/30/2018
	Totals: 163 s y	ft			'		
Kottman St & Halstea	· · · · · · · · · · · · · · · · · · ·		2018	159	0	5	09/30/2018
	Totals: 159 s v	ft					
Marshall Av	Mcmicken Av to De Votie Av		2021	662	196	4	08/04/2022
11201 021011 121		96 ft		002	2,0	-	00/01/2022
Moerlein Av	Warner St to Bosley St		2018	565	171	5	09/27/2018
	Bosley St to Atkinson St		2018	576	180	5	09/27/2018
	Atkinson St to Detzel Pl		2018	130	39	5	09/27/2018
		90 ft		150	27		02.22010
	192105 J						

Note: Year shown is Program Year.

Street Rehabilitation Program - Final Pave Date Report by Neighborhood

Class Legend: 0: Residential; 1: Expressways/Freeways; 2: Arterial State & Federal Highways; 3: Principal Arterials; 4: Minor Arterials; 5: Collectors

Sunday, January 21, 2024 Page 33 of 179

CUF

Lane Miles in this community that have been final paved are approximately 4.2.

	Lane wines in this communit					
Street	Limits	Year	Area (sy)	Length	Class	Final Pave Date
Moerlein Av & Atkins	to	2018	160	0	5	09/27/2018
	Totals: 160 s y ft					
Moerlein Av & Bosley	to	2018	196	0	5	09/27/2018
	Totals: 196 s y ft					
Ohio Av	Term S Of Park Dr to Park Dr	2021	1,360	450	5	09/24/2022
	Park Dr to Parker St	2021	846	262	5	09/24/2022
	Parker St to Conklin St	2021	973	289	5	09/24/2022
	Conklin St to Warner St	2021	278	83	5	09/24/2022
	Warner St to Lyon St	2021	2,689	826	4	09/24/2022
	Lyon St to Mcmillan St	2021	856	255	4	09/24/2022
	Totals: 7,002 s y 2,165 ft					
Parker St	Eureka Ter to Ohio Av	2018	659	240	5	09/27/2018
	Totals: 659 s y 240 ft					
Polk St	Vine St to Term W Of Vine St	2018	255	121	5	09/28/2018
	Totals: 255 s y 121 ft					
Renshaw St	Moerlein Av to Term W Of Moerlein Av	2018	365	290	7	09/27/2018
	Totals: 365 s y 290 ft	_	-	'		
Rush St	Hukill Al to Halstead St	2018	37	133	8	09/30/2018
	Term to Halstead St	2018				09/30/2018
	Hukill Al to Rush St	2018	37	133	5	09/30/2018
	Totals: 74 s y 266 ft					
Sauer Av	Term S Of Parker St to Parker St	2018	510	195	5	09/27/2018
	Parker St to Warner St	2018	1,035	386	5	09/27/2018
	Totals: 1,545 s v 581 ft			'		
Stratford Av & Emmi	to	2018	506	0	5	10/02/2018
	Totals: 506 s v ft					
Tillotson St	Ravine St to Term W Of Ravine St	2018	326	127	5	09/28/2018
	Totals: 326 s y 127 ft		220			05,20,2010
Victor St & Emming S		2018	206	0	5	10/02/2018
, recor or w Emiling o	Totals: 206 s y ft	2010	230	V I		10,02,2010
	20003					

Note: Year shown is Program Year.

Street Rehabilitation Program - Final Pave Date Report by Neighborhood

Class Legend: 0: Residential; 1: Expressways/Freeways; 2: Arterial State & Federal Highways; 3: Principal Arterials; 4: Minor Arterials; 5: Collectors

Sunday, January 21, 2024 Page 34 of 179

CUF

Lane Miles in this community that have been final paved are approximately 4.2.

Street	Limits			Year	Area (sy)	Length	Class	Final Pave Date
Wheeler St & Emmin	to			2018	210	0	5	10/02/2018
	Totals:	210 s v	ft					

East End

Lane Miles in this community that have been final paved are approximately 27.6.

Street	Limits			Year	Area (sy)	Length	Class	Final Pave Date
Bains St & Riverside	to			2019	780	0	2	10/23/2019
	Totals:	780 s y	ft	·				
Bayou St	Callahan St to Riv	erside Dr		2021	249	136	5	05/11/2022
	Totals:	249 s y	136 ft					
Bayou St & Callahan	to			2021	106	0	5	05/11/2022
	Totals:	106 s y	ft					
Brown St	Babb Al to Rivers	ide Dr		2019	290	111	5	10/22/2019
	Totals:	290 s y	111 ft	_				
Callahan St	Bayou St to Lumb	er St		2021	708	347	5	05/11/2022
	Term W Of Bayou	St to Bayou St		2021	291	157	5	05/11/2022
	Totals:	999 s y	504 ft	_				
Columbia Pkwy	Torrence Pkwy to	Audubon St		2021	17,562	3,155	2	09/10/2021
	Audubon St to Del	lta Av		2021	23,413	4,379	2	09/10/2021
	Totals:	40,975 s y	7,534 ft	_				
Columbia Pkwy & To	to			2021	2,206	0	2	09/10/2021
	Totals:	2,206 s y	ft					
Corbin Park Ct & Co	to			2020	201	0	5	11/03/2020
	Totals:	201 s y	ft					
Corbin St	Term S Of Corbin	Park Ct to Cor	bin Park Ct	2020	222	81	5	11/03/2020
	Corbin Park Ct to	Riverside Dr		2020	527	215	5	11/03/2020
	Totals:	749 s y	296 ft					
Donham Av	Dumont St to East	ern Av		2018	351	134	5	08/08/2018
	Totals:	351 s y	134 ft	_				
Eastern Av & Kellogg	to	-		2019	1,728	0	3	10/24/2019
	Totals:	1,728 s y	ft					

Note: Year shown is Program Year.

Street Rehabilitation Program - Final Pave Date Report by Neighborhood

Class Legend: 0: Residential; 1: Expressways/Freeways; 2: Arterial State & Federal Highways; 3: Principal Arterials; 4: Minor Arterials; 5: Collectors

Sunday, January 21, 2024 Page 35 of 179

East End

Lane Miles in this community that have been final paved are approximately 27.6.

~. ·	Lane wines in this	community ti					
Street	Limits		Year	Area (sy)	Length	Class	Final Pave Date
Gladstone Av	Collins Av to Term E Of Collins A	V	2021	1,285	850	5	07/21/2022
	Totals: 1,285 s y	850 ft					
Hazen St	Glenn Al to Riverside Dr		2019	487	126	5	10/22/2019
	Totals: 487 s y	126 ft					
Humbert St	Hoboken Al to Delta Av		2018	376	149	5	07/03/2018
	Worth St to Hoboken Al		2018	322	116	5	07/03/2018
	Redmond Al to Worth St		2018	366	125	5	07/03/2018
	Strader Av to Redmond Al		2018	341	128	5	07/03/2018
	Totals: 1,405 s y	518 ft					
Humbert St & Worth	to		2018	307	0	5	07/03/2018
	Totals: 307 s y	ft					
Kellogg Av	Riverside Dr to Stanley Av		2019	5,250	859	2	10/23/2019
	Totals: 5,250 s y	859 ft					
Kellogg Av & Delta A	to		2019	739	0	2	10/23/2019
	Totals: 739 s y	ft					
Kemper Ln	Riverside Dr to Columbia Pkwy	_	2018	2,569	1,010	5	07/03/2018
	Totals: 2,569 s y	1,010 ft					
Lumber St	Callahan St to Riverside Dr		2021	441	135	5	05/11/2022
	Totals: 441 s y	135 ft					
Lumsden St	Term Sw Of Kellogg Av to Kellog	g Av	2018	998	513	5	07/03/2018
	Totals: 998 s y	513 ft					
Mayapple St	Babb Al to Riverside Dr		2019	287	109	5	10/22/2019
	Totals: 287 s y	109 ft					
Page St	Babb Al to Riverside Dr		2019	285	110	5	10/22/2019
	Totals: 285 s y	110 ft					
Redmond Al	Humbert St to Wool St		2021	556	465	7	05/26/2021
	Wool St to Babb Al		2021	432	350	7	05/26/2021
	Totals: 988 s y	815 ft					
Ridgley St	Babb Al to Riverside Dr		2019	297	113	5	10/22/2019
	Totals: 297 s y	113 ft		'			
	v						

Note: Year shown is Program Year.

Street Rehabilitation Program - Final Pave Date Report by Neighborhood

Class Legend: 0: Residential; 1: Expressways/Freeways; 2: Arterial State & Federal Highways; 3: Principal Arterials; 4: Minor Arterials; 5: Collectors

Sunday, January 21, 2024 Page 36 of 179

Lane Miles counted from 1/1/2018 to 12/31/2023 are approximately 628.2.

East End

Lane Miles in this community that have been final paved are approximately 27.6.

Street	Limits		Year	Area (sy)	Length	Class	Final Pave Date
Riverside Dr	Worth St to Eastern Av		2019	534	79	2	10/23/2019
	Strader Av to Worth St		2019	1,546	252	2	10/23/2019
	Setchell St to Strader Av		2019	1,579	359	2	10/23/2019
	Wenner St to Setchell St		2019	1,068	227	2	10/23/2019
	Watson St to Wenner St		2019	1,124	252	2	10/23/2019
	Page St to Watson St		2019	1,146	252	2	10/23/2019
	Ridgley St to Page St		2019	1,093	253	2	10/23/2019
	Mayapple St to Ridgley St		2019	1,091	253	2	10/23/2019
	Brown St to Mayapple St		2019	1,127	256	2	10/23/2019
	St Peters St to Brown St		2019	1,370	312	2	10/23/2019
	Corbin St to St Peters St		2019	1,358	317	2	10/23/2019
	Gotham Pl to St Andrews St		2019	4,741	1,072	2	10/23/2019
	Lumber St to Gotham Pl		2019	5,314	1,232	2	10/23/2019
	Torrence Rd to Lumber St		2019	389	90	2	10/23/2019
	Bayou St to Torrence Rd		2019	885	193	2	10/23/2019
	Collins Av to Bayou St		2019	7,425	1,714	2	10/23/2019
	Vance St to Collins Av		2019	6,599	1,466	2	10/23/2019
	Merivale St to Vance St		2019	2,310	538	2	10/23/2019
	Hazen St to Merivale St		2019	1,810	428	2	10/23/2019
	Kemper Ln to Hazen St		2019	16,183	3,498	2	10/23/2019
	Bains St to Kemper Ln		2019	7,339	1,404	2	10/23/2019
	Adams Xing to Bains St		2019	16,159	3,297	2	10/23/2019
	St Andrews St to Pittsburg St		2019	1,959	922		10/23/2019
	Pittsburg St to Corbin St		2019	2,353	922		10/23/2019
	Totals: 86,503 s y	19,588 ft					
Riverside Dr & Bayou	to		2019	133	0	5	10/23/2019
	Totals: 133 s y	ft					
Riverside Dr & Brow	to		2019	195	0	5	10/23/2019
	Totals: 195 s y	ft					

Note: Year shown is Program Year.

Street Rehabilitation Program - Final Pave Date Report by Neighborhood

Class Legend: 0: Residential; 1: Expressways/Freeways; 2: Arterial State & Federal Highways; 3: Principal Arterials; 4: Minor Arterials; 5: Collectors

Sunday, January 21, 2024 Page 37 of 179

East End

Lane Miles in this community that have been final paved are approximately 27.6.

Riverside Dr & Corbi to Riverside Dr & Gotha to Riverside Dr & Hazen to Riverside Dr & Kemp to Riverside Dr & Lumb to	Totals:	545 s y	ft	Year 2019	Area (sy)	0		Final Pave Date
Riverside Dr & Corbi to Riverside Dr & Gotha to Riverside Dr & Hazen to Riverside Dr & Kemp to Riverside Dr & Lumb to	Totals:	545 s y	ft	-01/		0	5	10/23/2019
Riverside Dr & Gotha to Riverside Dr & Hazen to Riverside Dr & Kemp to Riverside Dr & Lumb to			11		5-15	V		10/23/2017
Riverside Dr & Hazen to Riverside Dr & Kemp to Riverside Dr & Lumb to				2019	218	0	5	10/23/2019
Riverside Dr & Hazen to Riverside Dr & Kemp to Riverside Dr & Lumb to	Totals:	218 s y	ft			'		
Riverside Dr & Kemp to Riverside Dr & Lumb to		· · · · · · · · · · · · · · · · · · ·		2019	141	0	5	10/23/2019
Riverside Dr & Kemp to Riverside Dr & Lumb to	Totals:	141 s y	ft					
Riverside Dr & Lumb to				2019	316	0	5	10/23/2019
Riverside Dr & Lumb to	Totals:	316 s y	ft					
				2019	466	0	5	10/23/2019
	Totals:	466 s y	ft	_				
				2019	236	0	5	10/23/2019
	Totals:	236 s y	ft					
Riverside Dr & Maya to				2019	201	0	5	10/23/2019
	Totals:	201 s y	ft					
Riverside Dr & Page S to				2019	191	0	5	10/23/2019
	Totals:	191 s y	ft			-		
Riverside Dr & Ridgle to				2019	187	0	5	10/23/2019
	Totals:	187 s y	ft	-		-		
Riverside Dr & Setche to				2019	219	0	5	10/23/2019
	Totals:	219 s y	ft	_				
Riverside Dr & St An to				2019	197	0	5	10/23/2019
	Totals:	197 s y	ft	_				
Riverside Dr & St Pet to				2019	207	0	5	10/23/2019
	Totals:	207 s y	ft	_,				
Riverside Dr & Strade to				2019	500	0	5	10/23/2019
	Totals:	500 s y	ft	_,	1			
Riverside Dr & Torre to				2019	417	0	5	10/23/2019
	Totals:		ft					

Note: Year shown is Program Year.

Street Rehabilitation Program - Final Pave Date Report by Neighborhood

Class Legend: 0: Residential; 1: Expressways/Freeways; 2: Arterial State & Federal Highways; 3: Principal Arterials; 4: Minor Arterials; 5: Collectors

Sunday, January 21, 2024 Page 38 of 179

East End

Lane Miles in this community that have been final paved are approximately 27.6.

Street	Limits			Year	Area (sy)	Length	Class	Final Pave Date
Riverside Dr & Watso	to			2019	229	0	5	10/23/2019
	Totals:	229 s y	ft					
Riverside Dr & Wenn	to			2019	192	0	5	10/23/2019
	Totals:	192 s y	ft					
Riverside Dr & Worth	to			2019	494	0	5	10/23/2019
	Totals:	494 s y	ft	<u></u>				
St Andrews St	Riverside Dr to Ho	ff Av		2019	119	57	5	10/23/2019
	Totals:	119 s y	57 ft	_				
Tennyson St	Kellogg Av to Alley	#16		2021	442	111	5	11/29/2022
	Alley #16 to Holbro	ook Av		2021	490	122	5	11/29/2022
	Holbrook Av to Du	mont St		2021	896	245	5	11/29/2022
	Dumont St to Easte	ern Av		2021	1,088	330	5	11/29/2022
	Totals:	2,916 s y	808 ft	_ .				
Vance St	Riverside Dr to Ter	m Nw Of River	side Dr	2019	268	99	5	10/23/2019
	Totals:	268 s y	99 ft	_				
Watson St	Term Sw Of Babb	Al to Babb Al		2018	2,273	736	5	07/26/2018
	Babb Al to Riversio	le Dr		2018	350	108	5	07/26/2018
	Totals:	2,623 s y	844 ft	_				

East Price Hill

Lane Miles in this community that have been final paved are approximately 23.0.

Street	Limits	Year	Area (sy)	Length	Class	Final Pave Dat
Bassett Rd	Elberon Av to Crestline Av	0	453	152	5	06/30/2020
	Crestline Av to Woodlawn Av	0	455	159	5	06/30/2020
	Woodlawn Av to Fairbanks Av	0	696	380	5	06/30/2020
	Totals: 1,605 s y 691 ft					
Beaumont Pl	Term E Of Crestline Av to Crestline Av	2021	1,345	720	5	11/28/2022
	Totals: 1,345 s y 720 ft	·				
Beech Av	Liberty St to Davoran St	0	1,911	600	5	06/15/2019
	Davoran St to Latham Av	0	1,421	546	5	06/15/2019
	Totals: 3,332 s y 1,146 ft					

Note: Year shown is Program Year.

Street Rehabilitation Program - Final Pave Date Report by Neighborhood

Class Legend: 0: Residential; 1: Expressways/Freeways; 2: Arterial State & Federal Highways; 3: Principal Arterials; 4: Minor Arterials; 5: Collectors

Sunday, January 21, 2024 Page 39 of 179

East Price Hill

Lane Miles in this community that have been final paved are approximately 23.0.

Street	Limits	Year	Area (sy)	Length	Class	Final Pave Date
Bodley Av	Mt Hope Av to Wilsonia Dr	2019	1,349	525	5	09/24/2019
	Wilsonia Dr to Grand Av	2019	611	245	5	09/24/2019
	Totals: 1,960 s y 770 ft	_				
Claypole Av	Term E Of Wing St to Wing St	2019	1,410	659	5	09/24/2019
	Totals: 1,410 s y 659 ft	_				
Claypole Av & Wing	to	2019	208	0	5	09/24/2019
	Totals: 208 s y ft	_				
Considine Av	Lehman Rd to Liberty St	2018	480	252	5	07/13/2018
	Totals: 480 s y 252 ft	_				
Considine Av & Lehm	to	2018	278	0	5	07/13/2018
	Totals: 278 s y ft					
Elberon Av	Brevier Av to Glenway Av	2019	1,651	500	5	09/24/2019
	State Av to Maryland Av	2021	246		2	09/10/2022
	Ansonia Av to Mt Hope Av	2021	1,181	250	2	09/10/2022
	Mt Hope Av to Mt Hope Av	2021	792	179	2	09/10/2022
	Mt Hope Av to Purcell Av	2021	9,566	2,225	2	09/10/2022
	6th Wb St To Elberon Av Ramp to Ansonia Av	2021	2,293	550	2	09/10/2022
	Totals: 15,729 s y 3,704 ft	_				
Evers St	Henkel Dr to Beech Av	2018	617	254	5	07/16/2018
	Totals: 617 s y 254 ft	_				
Evers St & Henkel Dr	to	2018	189	0	5	07/16/2018
	Totals: 189 s y ft	_				
Glenway Av	Seton Av to Beech Av	2023	930	209	2	11/04/2023
	Totals: 930 s y 209 ft	_				

Note: Year shown is Program Year.

Street Rehabilitation Program - Final Pave Date Report by Neighborhood

Class Legend: 0: Residential; 1: Expressways/Freeways; 2: Arterial State & Federal Highways; 3: Principal Arterials; 4: Minor Arterials; 5: Collectors

Sunday, January 21, 2024 Page 40 of 179

East Price Hill

Lane Miles in this community that have been final paved are approximately 23.0.

Street	Limits			Year	Area (sy)	Length	Class	Final Pave Date
Grand Av	Glenway Av to I	Lehman Rd		2018	2,350	644	3	07/17/2018
	Lehman Rd to L	iberty St		2018	817	221	3	07/17/2018
	Liberty St to Th	eresa St		2018	1,446	372	3	07/17/2018
	Theresa St to M	ickey Av		2018	584	157	3	07/17/2018
	Mickey Av to Ut	ah Av		2018	2,324	596	3	07/17/2018
	Utah Av to Nort	hside Av		2018	8,412	2,233	3	07/17/2018
	Murdock Av to	Bassett Rd		2019	3,961	1,080	5	09/25/2019
	Bodley Av to Ph	illips Av		2019	1,547	420	5	09/25/2019
	Phillips Av to Gl			2019	713	180	5	09/25/2019
	Glenview Pl to 8	th St		2019	2,064	526	5	09/25/2019
	8th St to Price A	. v		2019	1,434	364	4	09/25/2019
	Bassett Rd to No	onaly Av		2019	1,033	683		09/25/2019
	Nonaly Av to Bo	dley Av		2019	1,398	683		09/25/2019
	Totals:	28,082 s y	8,159 ft	_ ,				
Grand Av & Bodley A	to			2019	296	0	5	09/25/2019
	Totals:	296 s y	ft					
Grand Av & Lehman	to			2018	463	0	4	07/13/2018
	Totals:	463 s y	ft					
Grand Av & Mickey	to			2018	348	0	4	07/17/2018
	Totals:	348 s y	ft					
Grand Av & Phillips	to			2019	199	0	5	09/25/2019
	Totals:	199 s y	ft					
Grand Av & Price Av	to			2018	335	0	5	07/18/2018
	Totals:	335 s y	ft					
Grand Av & W 8th St	to	Ţ.		2019	229	0	5	09/25/2019
	Totals:	229 s y	ft					
Grand Av & W Libert	to			2018	285	0	4	07/17/2018
	Totals:	285 s y	ft	•	. "			
Henkel Dr	Evers St to Mini			0	1,191	575	5	05/15/2019
-	Totals:	1,191 s y	575 ft	1	, , , , -		-	

Note: Year shown is Program Year.

Street Rehabilitation Program - Final Pave Date Report by Neighborhood

Class Legend: 0: Residential; 1: Expressways/Freeways; 2: Arterial State & Federal Highways; 3: Principal Arterials; 4: Minor Arterials; 5: Collectors

Sunday, January 21, 2024 Page 41 of 179

East Price Hill

Lane Miles in this community that have been final paved are approximately 23.0.

Street	Limits	ommunity t	Year		Length		Final Pave Date
Kensington Pl	Mansion Av to Woodlawn Av		2018	721	226	5	07/18/2018
	Totals: 721 s y	226 ft					
Lane Av & Selim Av	to		2019	200	0	5	09/23/2019
	Totals: 200 s y	ft	1				
Latham Av	Wyoming Av to Minion Av		0	288	155	5	06/15/2019
	Minion Av to Beech Av		0	403	181	5	06/15/2018
	Beech Av to Manss Av		0	415	200	5	06/15/2018
	Totals: 1,106 s y	536 ft					
Lehman Rd	Wing St to Grand Av		2018	2,225	612	5	07/14/2018
	Grand Av to Considine Av		2018	1,545	597	5	07/14/2018
	Considine Av to Purcell Av		2018	1,072	271	5	07/14/2018
	Purcell Av to Elberon Av		2018	1,028	272	5	07/14/2018
	Elberon Av to Term W Of Elberon	Av	2018	2,144	542	5	07/14/2018
	Totals: 8,013 s y	2,294 ft					
Lehman Rd & Purcell	to		2018	299	0	5	07/14/2018
	Totals: 299 s y	ft					
Lehman Rd & Wing S	to		2018	322	0	5	07/14/2018
	Totals: 322 s y	ft					
Liberty St	Grand Av to Considine Av		2018	892	619	5	07/13/2018
-	Totals: 892 s y	619 ft					
Mayfield Av & Ross A			2019	351	0	5	09/24/2019
	Totals: 351 s y	ft					
Mcpherson Av	8th St to Van Vey St		0	3,562	1,022	5	10/15/2023
•	Van Vey St to Warsaw Av		0	1,662	504	5	10/15/2023
	Totals: 5,224 s y	1,526 ft					
Minion Av	Liberty St to Davoran St		0	1,279	618	5	06/15/2019
	Davoran St to Latham Av		0	1.098	534	5	06/15/2019
	Totals: 2,377 s y	1,152 ft	-	7		-	,
Oakland Av	Wieman Av to St Lawrence Av		2018	2,132	661	5	07/18/2018
	Totals: 2,132 s y	661 ft					323.2020
	=,20 2 5 J						

Note: Year shown is Program Year.

Street Rehabilitation Program - Final Pave Date Report by Neighborhood

Class Legend: 0: Residential; 1: Expressways/Freeways; 2: Arterial State & Federal Highways; 3: Principal Arterials; 4: Minor Arterials; 5: Collectors

Sunday, January 21, 2024 Page 42 of 179

East Price Hill

Lane Miles in this community that have been final paved are approximately 23.0.

Phillips Av Grand Av to Hawthorne Av 2019 907 283 5 09/24//	Street	Limits	Year		_		Final Pave Dat	
Hawthorne Av to Considine Av 2019 946 287 5 09/24// Considine Av to Purcell Av 2019 882 276 5 09/24// Purcell Av to Elberon Av 2019 1,174 360 5 09/24// Purcell Av to Elberon Av 2019 1,174 360 5 09/24// Totals: 3,909 s y 1,206 ft Phillips Av & Considi to 2019 212 0 5 09/24// Totals: 212 s y ft Phillips Av & Hawtho to 2019 194 0 5 09/24// Totals: 194 s y ft Price Av Matson Pl to Mt Hope Av 2018 1,233 223 5 07/18// Summit Av to Chateau Av 2018 1,350 245 5 07/18// Summit Av to Grand Av 2018 1,389 252 5 07/18// Grand Av to Hawthorne Av 2018 1,389 252 5 07/18// Grand Av to Hawthorne Av 2018 1,619 294 5 07/18// Totals: 6,969 s y 1,264 ft Price Av & Chateau A to 2018 315 0 5 07/18// Totals: 315 s y ft Price Av & Mt Hope to 2018 366 0 5 07/18// Totals: 366 s y ft Purcell Av & Phillips to 2018 383 0 5 07/18// Totals: 383 s y ft Purcell Av & Phillips to 2019 260 0 5 09/24// Totals: 260 s y ft Quebec Rd Liberty St to Provincial Ct 0 9,150 2,805 3 12/04// Totals: 10,231 s y 3,292 ft Rapid Av St Lawrence Av to Term N Of St Lawrence Av 2018 768 354 5 07/18// Rapid Av St Lawrence Av to Term N Of St Lawrence Av 2018 768 354 5 07/18// St Lawrence Av to Term N Of St Lawrence Av 2018 768 354 5 07/18// St Lawrence Av to Term N Of St Lawrence Av 2018 768 354 5 07/18//								
Considine Av to Purcell Av	Phillips Av						09/24/2019	
Purcell Av to Elberon Av 2019 1,174 360 5 09/24// Totals: 3,909 s y 1,206 ft							09/24/2019	
Phillips Av & Considi to					_		09/24/2019	
Phillips Av & Considit to		Purcell Av to Elberon Av	2019	1,174	360	5	09/24/2019	
Totals: 212 s y ft 2019 194 0 5 09/24/2		Totals: 3,909 s y 1,206 ft						
Phillips Av & Hawtho to	Phillips Av & Considi	to	2019	212	0	5	09/24/2019	
Totals:		Totals: 212 s y ft						
Price Av Matson Pl to Mt Hope Av 2018 1,233 223 5 07/18/2	Phillips Av & Hawtho	to	2019	194	0	5	09/24/2019	
Mt Hope Av to Summit Av 2018		Totals: 194 s y ft						
Mt Hope Av to Summit Av 2018 1,350 245 5 07/18/2	Price Av	Matson Pl to Mt Hope Av	2018	1,233	223	5	07/18/2018	
Summit Av to Chateau Av 2018 1,379 250 5 07/18/2		1	2018	1,350	245	5	07/18/2018	
Chateau Av to Grand Av 2018 1,389 252 5 07/18/2		•	2018	1,379	250	5	07/18/2018	
Crand Av to Hawthorne Av		Chateau Ay to Grand Ay	2018			5	07/18/2018	
Totals: 6,969 s y 1,264 ft		Grand Av to Hawthorne Av	2018		294		07/18/2018	
Price Av & Chateau A to 2018 315 0 5 07/18/2 Totals: 315 s y ft Price Av & Mt Hope to 2018 366 0 5 07/18/2 Price Av & Summit A to 2018 383 0 5 07/18/2 Price Av & Summit A to 2018 383 0 5 07/18/2 Price Av & Summit A to 2018 383 0 5 07/18/2 Purcell Av & Phillips to 2019 260 0 5 09/24/2 Totals: 260 s y total 12/04/2 Totals: 10/231 s y 3,292 ft <th c<="" td=""><td></td><td></td><td></td><td>-,</td><td></td><td></td><td>***************************************</td></th>	<td></td> <td></td> <td></td> <td>-,</td> <td></td> <td></td> <td>***************************************</td>				-,			***************************************
Totals: 315 s y ft	Price Av & Chateau A		2018	315	0	5	07/18/2018	
Price Av & Mt Hope to 2018 366 0 5 07/18/2 Totals: 366 s y ft Price Av & Summit A to 2018 383 0 5 07/18/2 Totals: 383 s y ft Purcell Av & Phillips to 2019 260 0 5 09/24/2 Totals: 260 s y ft Quebec Rd Liberty St to Provincial Ct 0 9,150 2,805 3 12/04/2 Torm S Of Mayfield Av to Mayfield Av 2018 1,081 487 5 07/13/2 Totals: 10,231 s y 3,292 ft Rapid Av St Lawrence Av to Term N Of St Lawrence Av 2018 768 354 5 07/18/2	Tire it a chareau it		2010	310	V		07/10/2010	
Totals: 366 s y ft Price Av & Summit A to 2018 383 0 5 07/18/2 Totals: 383 s y ft Purcell Av & Phillips to 2019 260 0 5 09/24/2 Totals: 260 s y ft Quebec Rd Liberty St to Provincial Ct 0 9,150 2,805 3 12/04/2 Term S Of Mayfield Av to Mayfield Av 2018 1,081 487 5 07/13/2 Totals: 10,231 s y 3,292 ft Rapid Av St Lawrence Av to Term N Of St Lawrence Av 2018 768 354 5 07/18/2	Price Av & Mt Hone		2018	366	0	5	07/18/2018	
Price Av & Summit A to 2018 383 0 5 07/18/2 Totals: 383 s y ft Purcell Av & Phillips to 2019 260 0 5 09/24/2 Totals: 260 s y ft Quebec Rd Liberty St to Provincial Ct 0 9,150 2,805 3 12/04/2 Term S Of Mayfield Av to Mayfield Av 2018 1,081 487 5 07/13/2 Totals: 10,231 s y 3,292 ft Rapid Av St Lawrence Av to Term N Of St Lawrence Av 2018 768 354 5 07/18/2	The Av & Milliope	1 ***	2010	300	U		07/10/2010	
Totals: 383 s y ft Purcell Av & Phillips to 2019 260 0 5 09/24/2 Totals: 260 s y ft Quebec Rd Liberty St to Provincial Ct 0 9,150 2,805 3 12/04/2 Term S Of Mayfield Av to Mayfield Av 2018 1,081 487 5 07/13/2 Totals: 10,231 s y 3,292 ft Rapid Av St Lawrence Av to Term N Of St Lawrence Av 2018 768 354 5 07/18/2	Duino Av. & Cummit A	1	2010	202	Λ		07/19/2019	
Purcell Av & Phillips to 2019 260 0 5 09/24/2 Totals: 260 s y ft Quebec Rd Liberty St to Provincial Ct 0 9,150 2,805 3 12/04/2 Term S Of Mayfield Av to Mayfield Av 2018 1,081 487 5 07/13/2 Totals: 10,231 s y 3,292 ft Rapid Av St Lawrence Av to Term N Of St Lawrence Av 2018 768 354 5 07/18/2	Price Av & Summit A		2010	303	U	3	0//16/2016	
Totals: 260 s y ft	D 11 4 6 D1 1111		2010	2.0		_	00/04/0040	
Quebec Rd Liberty St to Provincial Ct 0 9,150 2,805 3 12/04/2 Term S Of Mayfield Av to Mayfield Av 2018 1,081 487 5 07/13/2 Totals: 10,231 s y 3,292 ft Rapid Av St Lawrence Av to Term N Of St Lawrence Av 2018 768 354 5 07/18/2	Purcell Av & Phillips	.	2019	260	0	5	09/24/2019	
Term S Of Mayfield Av to Mayfield Av 2018 1,081 487 5 07/13/2 Totals: 10,231 s y 3,292 ft Rapid Av St Lawrence Av to Term N Of St Lawrence Av 2018 768 354 5 07/18/2			1	1			1	
Totals: 10,231 s y 3,292 ft Rapid Av St Lawrence Av to Term N Of St Lawrence Av 2018 768 354 5 07/18/2	Quebec Rd	N N		. ,	,		12/04/2018	
Rapid Av St Lawrence Av to Term N Of St Lawrence Av 2018 768 354 5 07/18/2		<u> </u>	2018	1,081	487	5	07/13/2018	
		Totals: 10,231 s y 3,292 ft					,	
Totals: 768 s y 354 ft	Rapid Av	St Lawrence Av to Term N Of St Lawrence Av	2018	768	354	5	07/18/2018	
		Totals: 768 s y 354 ft						

Note: Year shown is Program Year.

Street Rehabilitation Program - Final Pave Date Report by Neighborhood

Class Legend: 0: Residential; 1: Expressways/Freeways; 2: Arterial State & Federal Highways; 3: Principal Arterials; 4: Minor Arterials; 5: Collectors

Sunday, January 21, 2024 Page 43 of 179

East Price Hill

Lane Miles in this community that have been final paved are approximately 23.0.

Street	Limits		Year	Area (sy)	Length	Class	Final Pave Date
Ross Av	Glenway Av to M	avfield Av	2019	1.950	619	5	09/24/2019
	Mayfield Av to L	•	2019	1,040	331	5	09/24/2019
		m Ne Of W Liberty St	2019	4,357	1,050	5	09/24/2019
	Totals:	7,347 s y 2,000 ft		1,000	=,,,,,		
Ross Av & W Liberty	to	, ,	2019	210	0	5	09/24/2019
	Totals:	210 s y ft	,				
Selim Av & Lionel Av	to	-	2019	113	0	5	09/23/2019
	Totals:	113 s y ft					
Selim Av & Northside	to	·	2019	198	0	5	09/23/2019
	Totals:	198 s y ft					
Seton Av	8th St to St Lawr	ence Av	2018	4,954	1,280	4	07/18/2018
	Totals:	4,954 s y 1,280 ft					
Sterrett Av	Term E Of Glenv	yay Av to Wing St	2019	834	497	5	09/24/2019
	Totals:	834 s y 497 ft					
Theresa Av & Grand	to	<u>-</u>	2018	159	0	4	07/17/2018
	Totals:	159 s y ft					
Wilsonia Dr	Term S Of Bodley	y Av to Bodley Av	2019	1,218	378	5	09/24/2019
	Totals:	1,218 s y 378 ft					
Wilsonia Dr & Bodley	to		2019	159	0	5	09/24/2019
	Totals:	159 s y ft					
Wing St	Sterrett Av to Cla	ypole Av	2019	636	289	5	09/24/2019
	Claypole Av to Lo	ehman Rd	2019	497	290	5	09/24/2019
	Totals:	1,133 s y 579 ft					
Woodlawn Av	Bassett Rd to Price	ce Av	2019	6,987	2,238	5	09/24/2019
	Price Av to Osage	e Av	2019	1,086	332	5	09/24/2019
	Osage Av to Kens	sington Pl	2019	1,049	323	5	09/24/2019
	Kensington Pl to	Warsaw Av	2019	895	275	5	09/24/2019
	Warsaw Av to Gl	enway Av	2019	3,037	1,148	5	09/24/2019
	Totals:	13,055 s y 4,316 ft					

Note: Year shown is Program Year.

Street Rehabilitation Program - Final Pave Date Report by Neighborhood

Class Legend: 0: Residential; 1: Expressways/Freeways; 2: Arterial State & Federal Highways; 3: Principal Arterials; 4: Minor Arterials; 5: Collectors

Sunday, January 21, 2024 Page 44 of 179

East Price Hill

Lane Miles in this community that have been final paved are approximately 23.0.

		1,11100 111 01110 001		111010 1100 1 0	~ · · · · · · · · · · · · · · · · · · ·	Pu · cu uz	- upp-	omming zeror
Street	Limits			Year	Area (sy)	Length	Class	Final Pave Date
Woodlawn Av & Kens	to			2019	202	0	5	09/24/2019
	Totals:	202 s y	ft					
Woodlawn Av & Osag	to			2019	266	0	5	09/24/2019
	Totals:	266 s y	ft					
Woodlawn Av & Price	to			2019	204	0	5	09/24/2019
	Totals:	204 s y	ft					

East Walnut Hills

Lane Miles in this community that have been final paved are approximately 7.3.

Street	Limits	Year	Area (sy)	Length	Class	Final Pave Date
Annwood St	Madison Rd to Gregory Ln	2022	1,412	434	5	10/06/2022
	Gregory Ln to Annwood Ln	2022	1,878	586	5	10/06/2022
	Totals: 3,290 s y 1,020 ft					
Ashland Av	Cypress St to Fleming St	2022	2,257	591	5	10/06/2022
	Fleming St to Mcmillan St	2022	1,460	389	5	10/06/2022
	Totals: 3,717 s y 980 ft			·		·
Burdette Ct	Woodburn Av to Term E Of Woodburn Av	2018	577	255	5	09/18/2018
	Totals: 577 s y 255 ft					
Cleinview Av	Cleinview Av to Pomona Ct	2020	831	255	5	11/11/2020
	Pomona Ct to Madison Rd	2020	1,862	585	5	11/11/2020
	Madison Rd to Fernwood St	2021	697	216	5	11/25/2022
	Fernwood St to Desales Ln	2021	1,184	366	5	11/25/2022
	Mcmillan St to William H Taft Rd	2022	2,239	700	5	09/21/2022
	Totals: 6,812 s y 2,122 ft					
Cleinview Av & Pomo	to	2020	102	0	5	11/11/2020
	Totals: 102 s y ft					
E Mcmillan St & Woo	to	2022	1,179	0	5	10/17/2022
	Totals: 1,179 s y ft			·		
Fleming St	Upland Pl to Grandview Av	2022	1,942	611	5	09/21/2022
	Ashland Av to Upland Pl	2022	985	309	5	09/21/2022
	Totals: 2,927 s y 920 ft					

Note: Year shown is Program Year.

Street Rehabilitation Program - Final Pave Date Report by Neighborhood

Class Legend: 0: Residential; 1: Expressways/Freeways; 2: Arterial State & Federal Highways; 3: Principal Arterials; 4: Minor Arterials; 5: Collectors

Sunday, January 21, 2024 Page 45 of 179

East Walnut Hills

Lane Miles in this community that have been final paved are approximately 7.3.

Street	Limits	Year	A was (sw)	Length	Closs	Final Pave Date
			(0)	0		
Francis Ln	Victory Pkwy to Cypress St	2022	1,579	413	5	10/05/2022
	Totals: 1,579 s y 413 ft	-,				
Gregory Ln	Annwood St to Term Ne Of Annwood St	2022	1,674	588	5	10/06/2022
	Totals: 1,674 s y 588 ft	_				
Johnstone Pl	Term S Of Madison Rd to Madison Rd	2022	2,353	888	5	10/06/2022
	Totals: 2,353 s y 888 ft					
Laredo Av	Cypress St to Cross Ln	2022	1,959	687	5	09/21/2022
	Cross Ln to Mcmillan St	2022	809	280	5	09/21/2022
	Totals: 2,767 s y 967 ft					
Lincoln Av & Woodb	to	2018	417	0		07/24/2019
	Totals: 417 s y ft					
Locust St	Woodburn Av to Ingleside Av	2020	1,325	418	5	11/11/2020
	Totals: 1,325 s y 418 ft					
Mcmillan St	Bell Pl to Woodburn Av	2022	1,129	207	2	10/17/2022
	Totals: 1,129 s y 207 ft					
Park Av	Windsor St to Francis Ln	2018	828	213	5	09/18/2018
	Francis Ln to Cross Ln	2018	2,480	647	5	09/18/2018
	Cross Ln to Mcmillan St	2018	1,026	271	5	09/18/2018
	Totals: 4,334 s y 1,131 ft					
Park Av & Cross Ln	to	2018	388	0	5	09/18/2018
	Totals: 388 s y ft					
Park Av & Francis Ln	to	2018	675	0	5	09/18/2018
	Totals: 675 s y ft					
Pomona Ct	Hackberry St to Cleinview Av	2020	482	263	5	11/11/2020
	Totals: 482 s y 263 ft					
William H Taft Rd &	to	2022	1,614	0	3	10/17/2022
	Totals: 1,614 s y ft					
· ·		-				

Note: Year shown is Program Year.

Street Rehabilitation Program - Final Pave Date Report by Neighborhood

Class Legend: 0: Residential; 1: Expressways/Freeways; 2: Arterial State & Federal Highways; 3: Principal Arterials; 4: Minor Arterials; 5: Collectors

Sunday, January 21, 2024 Page 46 of 179

East Walnut Hills

Lane Miles in this community that have been final paved are approximately 7.3.

		Earle whiles in this community that have been than paved are approxim								
Street	Lin	nits			Year	Area (sy)	Length	Class	Final Pave Date	
Woodburn Av	Cha	pel St to Des	ales Ln		2018	1,718	404	4	07/24/2019	
	Mcmillan St to Locust St				2022	2,007	460	2	10/17/2022	
	Loc	ust St to Will	iam H Taft Rd		2022	603	139	2	10/17/2022	
		Totals:	4,328 s y	1,003 ft						
Woodburn Av & Cha	to				2018	388	0	4	07/24/2019	
		Totals:	388 s y	ft						
Woodburn Av & Desa	to				2018	275	0		07/24/2019	
		Totals:	275 s y	ft						
Woodburn Av & Locu	to				2022	387	0	5	10/17/2022	
		Totals:	387 s y	ft						

Evanston

Lane Miles in this community that have been final paved are approximately 21.3.

Street	Limits			Year	Area (sy)	Length	Class	Final Pave Date
Algona Pl	Blair Av to Dau	ıner Av		2018	704	357	5	09/13/2018
	Totals:	704 s y	357 ft					
Bedford Ter	Term Nw Of M	adison Rd to Madis	on Rd	2021	942	267	5	11/25/2022
	Totals:	942 s y	267 ft					
Bevis Av & Burke Av	to			2018	424	0	5	09/14/2018
	Totals:	424 s y	ft	_				
Burke Av	Malory Ct to H	ewitt Av		2018	196	145	5	09/16/2018
	Totals:	196 s y	145 ft	_				
Burke Av & Malory C	to			2018	28	0	7	09/13/2018
	Totals:	28 s y	ft	_				
Cinnamon St	Madison Rd to	Fairfax Av		2020	1,668	645	5	11/11/2020
	Totals:	1,668 s y	645 ft	_				
Cinnamon St & Fairfa	to			2020	257	0	5	11/11/2020
	Totals:	257 s y	ft	_				
Cinnamon St & Pogue	to			2020	1,099	0	5	11/11/2020
	Totals:	1,099 s y	ft	_				

Note: Year shown is Program Year.

Street Rehabilitation Program - Final Pave Date Report by Neighborhood

Class Legend: 0: Residential; 1: Expressways/Freeways; 2: Arterial State & Federal Highways; 3: Principal Arterials; 4: Minor Arterials; 5: Collectors

Sunday, January 21, 2024 Page 47 of 179

Evanston

Lane Miles in this community that have been final paved are approximately 21.3.

Street	Limits	_	Year	Area (sy)	Longth	Close	Final Pave Dat
				(0)			
Clayland St	Lilac Av to Grigg Av	151.6	2019	441	151	5	10/04/2019
GL 1 1G/ 0 G 1	Totals: 441 s y	151 ft	2010	707			10/04/2010
Clayland St & Grigg	to		2019	585	0	5	10/04/2019
	Totals: 585 s y	ft	_				
Cleinview Av	Desales Ln to Dexter Av		2021	2,490	775	5	11/25/2022
	Totals: 2,490 s y	775 ft	_				1
Cohoon St	Madison Rd to Pogue Av		2020	1,224	481	5	11/11/2020
	Totals: 1,224 s y	481 ft					
Dexter Av	Wold Av to Annwood St		2020	930	287	5	11/11/2020
	Cleinview Av to Fairfield Av		2020	1,039	304	5	11/11/2020
	Hackberry St to Cleinview Av		2020	863	258	5	11/11/2020
	Woodburn Av to Hackberry St		2020	1,492	458	5	11/11/2020
	Fairfield Av to Dexter Pl		2020	1,193	893		11/11/2020
	Dexter Pl to Wold Av		2020	1,066	893		11/11/2020
	Totals: 6,581 s y	3,093 ft					
Dexter Av & Cleinvie	to		2020	196	0	5	11/11/2020
	Totals: 196 s y	ft					_
Dexter Av & Hackber	to		2020	173	0	5	11/11/2020
	Totals: 173 s y	ft					
Duck Creek Rd	Potomac Av to Dana Av		2020	1,181	176	3	11/11/2020
	Totals: 1,181 s y	176 ft					
Duck Creek Rd To Da	Duck Creek Rd to Dana Av		2020	670	321	6	11/11/2020
	Totals: 670 s y	321 ft	<u>'</u>	1			
Duck Creek Rd To Da	,		2020	652	0	4	11/11/2020
	Totals: 652 s y	ft					
Evanston Av	Fairfax Av to Hines Al		2020	580	132	5	11/11/2020
	Hines Al to Kinney Av		2020	645	155	5	11/11/2020
	Kinney Av to Malory Ct		2022	469	145	5	09/21/2022
	Malory Ct to Hewitt Av		2022	449	140	5	09/21/2022
	Totals: 2,144 s y	572 ft	2022	777	140		07/21/2022

Note: Year shown is Program Year.

Street Rehabilitation Program - Final Pave Date Report by Neighborhood

Class Legend: 0: Residential; 1: Expressways/Freeways; 2: Arterial State & Federal Highways; 3: Principal Arterials; 4: Minor Arterials; 5: Collectors

Sunday, January 21, 2024 Page 48 of 179

Evanston

Lane Miles in this community that have been final paved are approximately 21.3.

Street	Limits		Year	Area (sy)	Length	Class	Final Pave Date
Evanston Av & Fairfa	to		2020	483	0	5	11/11/2020
	Totals: 483 s y	ft		,			
Fairfax Av	Evanston Av to Pogue Av		2020	1,778	440	5	11/11/2020
	Burke Av to Evanston Av		2020	2,374	594	5	11/11/2020
	Wold Av to Burke Av		2020	2,593	652	5	11/11/2020
	Fairfield Av to Wold Av		2020	4,285	1,067	5	11/11/2020
	Hackberry St to Fairfield Av		2020	1,988	494	5	11/11/2020
	Woodburn Av to Hackberry St		2020	1,777	443	5	11/11/2020
	Totals: 14,795 s y	3,690 ft					
Fairfax Av & Fairfiel	to		2020	343	0	5	11/11/2020
	Totals: 343 s y	ft					
Fairfield Av	Fairfax Av to Kinney Av		2021	1,185	303	5	11/25/2022
	Kinney Av to Hewitt Av		2021	1,200	306	5	11/25/2022
	Hewitt Av to Holloway Av		2021	1,628	424	5	11/25/2022
	Holloway Av to Huron Av		2021	335	86	5	11/25/2022
	Totals: 4,347 s y	1,119 ft	_				
Fairfield Av & Kinney	to		0	392	0	5	08/08/2020
	Totals: 392 s y	ft					
Gilpin Av	Victory Pkwy to Woodburn Av		2018	2,182	566	5	09/14/2018
	Totals: 2,182 s y	566 ft					
Graydon Av & Hewitt	to		2018	242	0	5	09/14/2018
	Totals: 242 s y	ft					_
Grigg Av	Clayland St to Vista Av		2019	302	107	5	10/04/2019
	Totals: 302 s y	107 ft					_
Hackberry St	Dexter Av to Fairfax Av		2021	1,702	523	5	11/23/2022
	Fairfax Av to Kinney Av		2021	1,000	309	5	11/23/2022
	Kinney Av to Hewitt Av		2021	1,017	313	5	11/23/2022
	Hewitt Av to Holloway Av		2021	1,504	459	5	11/23/2022
	Totals: 5,222 s y	1,604 ft					
			_				

Note: Year shown is Program Year.

Street Rehabilitation Program - Final Pave Date Report by Neighborhood

Class Legend: 0: Residential; 1: Expressways/Freeways; 2: Arterial State & Federal Highways; 3: Principal Arterials; 4: Minor Arterials; 5: Collectors

Sunday, January 21, 2024 Page 49 of 179

Evanston

Lane Miles in this community that have been final paved are approximately 21.3.

Street	Limits Limits	Year		Length		Final Pave Date
Hackberry St & Fairf		2020	245	0	5	11/11/2020
Hackberry St & Pairi	Totals: 245 s y ft	2020	243	U		11/11/2020
Hewitt Av	Wold Av to Trimble Av	0	987	250	5	07/31/2020
110 1111	Bonaparte Av to Wold Av	0	175	45	5	07/31/2020
	Graydon Av to Bonaparte Av	0	1,104	284	5	07/31/2020
	Spokane Av to Graydon Av	0	1,114	285	5	07/31/2020
	Fairfield Av to Spokane Av	0	1,097	284	5	07/31/2020
	Hackberry St to Fairfield Av	0	1,919	492	5	07/31/2020
	Gilbert Av to Hackberry St	0	1,655	422	5	07/31/2020
	Evanston Av to Hewitt Crescent	2018	466	114	5	09/14/2018
	Wabash Av to Evanston Av	2018	1,124	283	5	09/14/2018
	Burke Av to Wabash Av	2018	982	243	5	09/14/2018
	Trimble Av to Burke Av	2018	1,083	272	5	09/14/2018
	Wold Av to Trimble Av	2018	987	250	5	09/14/2018
	Bonaparte Av to Wold Av	2018	175	45	5	08/14/2018
	Graydon Av to Bonaparte Av	2018	1,104	284	5	09/14/2018
	Spokane Av to Graydon Av	2018	1,114	285	5	09/14/2018
	Fairfield Av to Spokane Av	2018	1,097	284	5	09/14/2018
	Hackberry St to Fairfield Av	2018	1,919	492	5	09/14/2018
	Gilbert Av to Hackberry St	2018	1,655	422	5	09/14/2018
	Totals: 19,756 s y 5,036 ft					
Hewitt Av & Bonapar	to	2018	258	0	5	09/14/2018
	Totals: 258 s y ft					
Hewitt Av & Evansto	to	2018	302	0	5	09/14/2018
	Totals: 302 s y ft					
Hewitt Av & Fairfield	to	2018	341	0	5	09/14/2018
	Totals: 341 s y ft		,	- <u>- </u>		
Hewitt Av & Hackber	•	2018	292	0	5	09/14/2018
	Totals: 292 s y ft		,	- 1		

Note: Year shown is Program Year.

Street Rehabilitation Program - Final Pave Date Report by Neighborhood

Class Legend: 0: Residential; 1: Expressways/Freeways; 2: Arterial State & Federal Highways; 3: Principal Arterials; 4: Minor Arterials; 5: Collectors

Sunday, January 21, 2024 Page 50 of 179

Evanston

Lane Miles in this community that have been final paved are approximately 21.3.

			Community			_		Uxilliately 21.5
Street	Limits			Year	Area (sy)	Length	Class	Final Pave Date
Hewitt Av & Spokane	to			2018	233	0	5	09/14/2018
	Totals:	233 s y	ft	_				
Hewitt Av & Trimble	to			2018	264	0	5	09/14/2018
	Totals:	264 s y	ft					
Hewitt Av & Wabash	to			2018	229	0	5	09/14/2018
	Totals:	229 s y	ft					
Hewitt Crescent & He	to			2018	179	0	5	09/14/2018
	Totals:	179 s y	ft					_
Hines Al	Burke Av to Evanst	on Av		2018	1,160	603	7	09/13/2018
	Wold Av to Burke A	Λv		2018	1,308	661	7	09/13/2018
	Totals:	2,468 s y	1,264 ft					
Ivy Av	Vista Av to Potomac	e Av		2019	300	114	5	10/04/2019
	Potomac Av to Lilac	: Av		2019	513	194	5	10/04/2019
	Totals:	813 s y	308 ft					_
Ivy Av & Holly Av &	to			2019	241	0	5	10/04/2019
	Totals:	241 s y	ft					
Ivy Av & Lilac Av	to	-		2019	159	0	5	10/04/2019
	Totals:	159 s y	ft					
Ivy Av & Potomac Av	to	-		2019	125	0	5	10/04/2019
	Totals:	125 s y	ft					
Kinney Av	Burke Av to Evanst	on Av		0	2,545	589	5	08/08/2020
	Wold Av to Burke A	Λv		0	2,839	653	5	08/08/2020
	Fairfield Av to Wol	d Av		0	4,584	1,060	5	08/08/2020
	Hackberry St to Fai	rfield Av		0	2,130	495	5	08/08/2020
	Totals:	12,097 s y	2,797 ft					_
Kinney Av & Evansto	to	-		2020	274	0	5	11/11/2020
	Totals:	274 s y	ft					
Lilac Av	Ivy Av to Clayland	St		2019	1,119	572	5	10/04/2019
	Totals:	1,119 s y	572 ft	•				
-		· · ·		_				

Note: Year shown is Program Year.

Street Rehabilitation Program - Final Pave Date Report by Neighborhood

Class Legend: 0: Residential; 1: Expressways/Freeways; 2: Arterial State & Federal Highways; 3: Principal Arterials; 4: Minor Arterials; 5: Collectors

Sunday, January 21, 2024 Page 51 of 179

Evanston

Lane Miles in this community that have been final paved are approximately 21.3.

Street	Limits	Year	Area (sy)	Length	Class	Final Pave Date
Malory Ct	Burke Av to Evanston Av	2018	1,004	581	5	09/13/2018
	Wold Av to Burke Av	2018	1,091	657	5	09/13/2018
	Totals: 2,094 s y 1,238 ft					
Neilson Pl	Woodburn Av to Term E Of Woodburn Av	2018	594	245	5	09/18/2018
	Totals: 594 s y 245 ft					
Newton Av	Brewster Av to Dana Av	2021	2,883	892	5	11/23/2022
	Totals: 2,883 s y 892 ft					
Obryon St	Madison Rd to Unnamed Al	2020	219	107	5	11/11/2020
	Unnamed Al to Pogue Av	2020	1,318	666	5	11/11/2020
	Totals: 1,536 s y 773 ft					
Obryon St & Pogue A	to	2020	173	0	5	11/11/2020
	Totals: 173 s y ft					
Paul St	Madison Rd to Term Nw Of Madison Rd	2021	947	364	5	11/23/2022
	Totals: 947 s y 364 ft					
Pogue Av	Beech Ln to East Hill Av	2020	462	140	5	11/11/2020
	Lavinia Av to Beech Ln	2020	1,720	527	5	11/11/2020
	Obryon St to Lavinia Av	2020	350	106	5	11/11/2020
	Fairfax Av to Obryon St	2020	536	165	5	11/11/2020
	Cohoon St to Fairfax Av	2020	1,097	283	5	11/11/2020
	Term Sw Of Cohoon St to Cohoon St	2020	524	135	5	11/11/2020
	Totals: 4,689 s y 1,356 ft					
Pogue Av & Beech Ln	to	2020	192	0	5	11/11/2020
	Totals: 192 s y ft					
Pogue Av & Cohoon S	to	2020	302	0	5	11/11/2020
	Totals: 302 s y ft					
Pogue Av & Lavinia A	to	2020	228	0	5	11/11/2020
	Totals: 228 s y ft					
Trimble Av	Hewitt Av to Crane Av	2022	3,863	1,182	5	09/21/2022
	Crane Av to Duck Creek Rd	2022	1,040	314	5	09/21/2022
	Totals: 4,903 s y 1,496 ft					

Note: Year shown is Program Year.

Street Rehabilitation Program - Final Pave Date Report by Neighborhood

Class Legend: 0: Residential; 1: Expressways/Freeways; 2: Arterial State & Federal Highways; 3: Principal Arterials; 4: Minor Arterials; 5: Collectors

Sunday, January 21, 2024 Page 52 of 179

Evanston

Lane Miles in this community that have been final paved are approximately 21.3.

Street	Limits			Year	Area (sy)	Length	Class	Final Pave Date
Wabash Av	Hewitt Av to Cra	ne Av		2018	3,421	1,184	5	09/13/2018
	Crane Av to Duc	k Creek Rd		2018	1,116	429	5	09/13/2018
	Totals:	4,537 s y	1,613 ft					
Wabash Av & Crane	to			2018	226	0	5	09/13/2018
	Totals:	226 s y	ft					
Wold Av	Dexter Av to Fair	fax Av		2021	2,020	518	5	11/25/2022
	Totals:	2,020 s y	518 ft					
Wold Av & Fairfax A	to			2020	291	0	5	11/11/2020
	Totals:	291 s y	ft					
Wold Av & Hewitt Av	to			2018	261	0	5	09/14/2018
	Totals:	261 s y	ft					
Wold Av & Kinney A	to			0	347	0	5	08/08/2020
	Totals:	347 s y	ft					
Woodburn Av	Desales Ln to Gil	pin Av		2018	1,389	310	4	07/24/2019
	Gilpin Av to Neil	son Pl		2018	814	186	4	07/24/2019
	Neilson Pl to Dex	ter Av		2018	672	154	4	07/24/2019
	Dexter Av to Mer	rrimac St		2018	713	163	4	07/24/2019
	Merrimac St to F	airfax Av		2018	1,224	283	4	07/24/2019
	Fairfax Av to Gil	bert Av		2018	2,575	592	4	07/24/2019
	Totals:	7,388 s y	1,688 ft					
Woodburn Av & Dext	to			2018	359	0	4	07/24/2019
	Totals:	359 s y	ft	_				
Woodburn Av & Fairf	to			2018	443	0	4	07/24/2019
	Totals:	443 s y	ft					
Woodburn Av & Gilpi	to			2018	414	0	4	07/24/2019
	Totals:	414 s y	ft					
Woodburn Av & Mer	to			2018	291	0	4	07/24/2019
	Totals:	291 s y	ft					·
Woodburn Av & Neils	to			2018	252	0	4	07/24/2019
	Totals:	252 s y	ft					<u> </u>

Note: Year shown is Program Year.

Street Rehabilitation Program - Final Pave Date Report by Neighborhood

Class Legend: 0: Residential; 1: Expressways/Freeways; 2: Arterial State & Federal Highways; 3: Principal Arterials; 4: Minor Arterials; 5: Collectors

Sunday, January 21, 2024 Page 53 of 179

Hartwell

Lane Miles in this community that have been final paved are approximately 17.0.

Street	Limits	Year	Area (sy)	Length	Class	Final Pave Date
Avalon St	Oakmont St to Anthony Wayne Av	2018	2,317	917	5	06/29/2018
	Woodbine Av to Oakmont St	2018	654	303	5	06/29/2018
	Totals: 2,972 s y 1,220 ft					
Avalon St & Oakmont	to	2018	306	0	5	06/29/2018
	Totals: 306 s y ft					
Burns Av	Parkway Av to Glendale St	2018	1,224	349	5	06/28/2018
	Glendale St to Galbraith Rd	2018	1,184	307	5	06/28/2018
	Burns Ct to Ferndale Av	2020	357	103	5	10/31/2020
	Ferndale Av to Woodsdale Av	2020	933	275	5	10/31/2020
	Woodsdale Av to Sheehan Av	2020	702	204	5	10/31/2020
	Sheehan Av to Sheehan Av	2020	113	32	5	10/31/2020
	Sheehan Av to Hereford St	2020	992	290	5	10/31/2020
	Hereford St to Hillsdale Av	2020	801	233	5	10/31/2020
	Hillsdale Av to Millsdale St	2020	502	162	5	10/31/2020
	Totals: 6,808 s y 1,955 ft					
Burns Av & Burns Ln	to	2018	372	0	5	06/28/2018
	Totals: 372 s y ft					
Burns Ct	Term S Of Burns Av to Burns Av	2018	832	244	5	06/28/2018
	Totals: 832 s y 244 ft					
Burns Ln	Burns Av to Term Ne Of Burns Av	2020	1,380	432	5	09/29/2020
	Totals: 1,380 s y 432 ft					
Curzon Av	Hartwell Av to Hunsford St	2020	888	305	5	10/15/2020
	Hunsford St to Sheehan Av	2020	2,031	701	5	10/15/2020
	Sheehan Av to Millsdale St	2020	2,751	947	5	10/15/2020
	Totals: 5,671 s y 1,953 ft					
Curzon Av & Hartwel	1	2018	160	0	5	06/28/2018
	Totals: 160 s y ft		,	,		
Ferndale Av	Vine St to Burns Av	2018	3,508	1,261	5	06/29/2018
	Totals: 3,508 s y 1,261 ft			,		
	· • • • • • • • • • • • • • • • • • • •	_				

Note: Year shown is Program Year.

Street Rehabilitation Program - Final Pave Date Report by Neighborhood

Class Legend: 0: Residential; 1: Expressways/Freeways; 2: Arterial State & Federal Highways; 3: Principal Arterials; 4: Minor Arterials; 5: Collectors

Sunday, January 21, 2024 Page 54 of 179

Hartwell

Lane Miles in this community that have been final paved are approximately 17.0.

Street	Limits	Year	Area (sy)	Length	Class	Final Pave Dat
Galbraith Rd	Jadwin St to Newbury St	2021	898	196	2	08/11/2023
	Newbury St to Roland Av	2021	684	201	3	08/11/2023
	Roland Av to Banbury St	2021	698	204	2	08/11/2023
	Banbury St to Mayfair St	2021	697	204	3	08/11/2023
	Mayfair St to Term W Of	2021	368	104	3	08/11/2023
	CinclSprgtp Corpline to Gatehouse Dr E	2021	2,287	695	3	08/11/2023
	Gatehouse Dr E to Hamilton County Dr	2021	1,232	327	2	08/11/2023
	Hamilton County Dr to Ridgeview Dr	2021	7,997	2,314	2	08/11/2023
	Ridgeview Dr to CinclWyomng Corpline	2021	564	121	2	08/11/2023
	Vine St to Galbraith Rd To Pfau Ln Ramp	2021	1,396	428	2	08/11/2023
	Galbraith Rd To Pfau Ln Ramp to Pfau Ln	2021	1,285	428	2	08/11/2023
	Totals: 18,106 s y 5,222 ft	_				
Glendale St	Vine St to Burns Av	2020	2,452	837	5	09/29/2020
	Totals: 2,452 s y 837 ft					
Hartwell Av	Curzon Av to Anthony Wayne Av	2018	873	279	5	06/28/2018
	Woodbine Av to Curzon Av	2018	1,034	308	5	06/28/2018
	Totals: 1,907 s y 587 ft					
Hereford St	Burns Av to Term E Of Burns Av	2018	1,808	686	5	06/28/2018
	Vine St to Burns Av	2020	3,683	1,270	5	09/29/2020
	Totals: 5,491 s y 1,956 ft					
Hillsdale Av	Vine St to Burns Av	2020	3,466	1,267	5	09/29/2020
	Totals: 3,466 s y 1,267 ft					
Hunsford St & Wo	oodb to	2018	364	0	5	06/29/2018
	Totals: 364 s y ft					
Kearney St	Woodbine Av to Anthony Wayne Av	2018	2,534	1,074	5	06/28/2018
	Totals: 2,534 s y 1,074 ft					_
Millsdale St	Burns Av to Cinc Wyomng Lockld Corpline	2019	1,031	882		07/20/2020
	Mills Av to Woodbine Av	2019	229	882		07/20/2020
	Totals: 1,260 s y 1,764 ft					

Note: Year shown is Program Year.

Street Rehabilitation Program - Final Pave Date Report by Neighborhood

Class Legend: 0: Residential; 1: Expressways/Freeways; 2: Arterial State & Federal Highways; 3: Principal Arterials; 4: Minor Arterials; 5: Collectors

Sunday, January 21, 2024 Page 55 of 179

Hartwell

Lane Miles in this community that have been final payed are approximately 17.0.

	Lane Miles in this community	y that have	been final	paved ar	e appr	oximately 17.0
Street	Limits	Year	Area (sy)	Length	Class	Final Pave Date
Monon Av	Parkway Av to Term Ne Of Parkway Av	2018	1,585	775	5	06/28/2018
	Totals: 1,585 s y 775 ft					
Mystic Av	Parkway Av to Anthony Wayne Av	2018	1,406	728	5	06/28/2018
	Totals: 1,406 s y 728 ft					
Oakmont St	Avalon St to Anthony Wayne Av	2018	1,435	770	5	06/28/2018
	Totals: 1,435 s y 770 ft					_
Sheehan Av	Vine St to Burns Av	2020	3,369	1,255	5	09/29/2020
	Totals: 3,369 s y 1,255 ft	·				
Vine St	De Camp Av to Staburn Av	2019	798	182	2	08/30/2019
	Ridgeway Rd to Hartwell Ct	2019	1,302	254	2	08/30/2019
	Hartwell Ct to Parkway Av	2019	813	153	2	08/30/2019
	Parkway Av to Glendale St	2019	1,521	289	2	08/30/2019
	Glendale St to Galbraith Rd	2019	1,500	273	2	08/30/2019
	Galbraith Rd to Pfau Ln	2019	696	106	2	08/30/2019
	Pfau Ln to Ferndale Av	2019	980	189	2	08/30/2019
	Ferndale Av to Woodsdale Av	2019	1,192	275	2	08/30/2019
	Woodsdale Av to Sheehan Av	2019	1,243	284	2	08/30/2019
	Sheehan Av to Hereford St	2019	1,038	243	2	08/30/2019
	Hereford St to Mary St	2019	652	153	2	08/30/2019
	Mary St to Hillsdale Av	2019	266	63	2	08/30/2019
	Hillsdale Av to Springfield Pike	2019	432	101	2	08/30/2019
	Laurel Av to Ridgeway Rd	2019	1,322	303	2	08/30/2019
	Staburn Av to Laurel Av	2019	611	140	2	08/30/2019
	Totals: 14,365 s y 3,008 ft					
Vine St & Caldwell D	to	2019	1,752	0	2	08/30/2019
	Totals: 1,752 s y ft					
Vine St & Compton R	•	2019	646	0	2	08/30/2019
	Totals: 646 s y ft					
Vine St & De Camp A	to	2019	369	0	2	08/30/2019
	Totals: 369 s y ft					

Note: Year shown is Program Year.

Street Rehabilitation Program - Final Pave Date Report by Neighborhood

Class Legend: 0: Residential; 1: Expressways/Freeways; 2: Arterial State & Federal Highways; 3: Principal Arterials; 4: Minor Arterials; 5: Collectors

Sunday, January 21, 2024 Page 56 of 179

Hartwell

Lane Miles in this community that have been final paved are approximately 17.0.

Street	Lin	nits			Year	Area (sy)	Length	Class	Final Pave Date
Vine St & E Galbraith	to				2019	1,027	0	2	08/30/2019
		Totals:	1,027 s y	ft					
Vine St & Ferndale A	to				2019	361	0	2	08/30/2019
		Totals:	361 s y	ft					
Vine St & Glendale A	to				2019	364	0	2	08/30/2019
		Totals:	364 s y	ft					
Vine St & Hartwell Ct	to				2019	373	0	2	08/30/2019
		Totals:	373 s y	ft	_				
Vine St & Hereford St	to				2019	301	0	2	08/30/2019
		Totals:	301 s y	ft					
Vine St & Hillsdale A	to				2019	293	0	2	08/30/2019
		Totals:	293 s y	ft					
Vine St & Laurel Av	to				2019	258	0	2	08/30/2019
		Totals:	258 s y	ft					
Vine St & Mary Av	to				2019	279	0	2	08/30/2019
		Totals:	279 s y	ft					
Vine St & Parkway A	to				2019	426	0	2	08/30/2019
		Totals:	426 s y	ft	<u> </u>				
Vine St & Pfau Ln	to				2019	929	0	2	08/30/2019
		Totals:	929 s y	ft					
Vine St & Ridgeway	to				2019	272	0	2	08/30/2019
		Totals:	272 s y	ft					
Vine St & Shadybrook	to		<u>-</u>		2019	526	0	2	08/30/2019
		Totals:	526 s y	ft	<u> </u>				
Vine St & Woodsdale	to				2019	249	0	2	08/30/2019
		Totals:	249 s y	ft					
·	_			· · · · · · · · · · · · · · · · · · ·					

Note: Year shown is Program Year.

Street Rehabilitation Program - Final Pave Date Report by Neighborhood

Class Legend: 0: Residential; 1: Expressways/Freeways; 2: Arterial State & Federal Highways; 3: Principal Arterials; 4: Minor Arterials; 5: Collectors

Sunday, January 21, 2024 Page 57 of 179

Hartwell

Lane Miles in this community that have been final paved are approximately 17.0.

						1		
Street	Limits			Year	Area (sy)	Length	Class	Final Pave Date
Woodbine Av	Sheehan Av to M	illsdale St		2018	2,737	948	5	06/29/2018
	Kearney St to Ga	lbraith Rd		2018	2,309	763	5	06/29/2018
	Galbraith Rd to I	Hunsford St		2018	764	270	5	06/29/2018
	Hunsford St to Sl	neehan Av		2018	1,901	678	5	06/29/2018
	Totals:	7,711 s y	2,659 ft					
Woodsdale Av	Vine St to Burns	Av		2018	3,588	1,271	5	06/29/2018
	Totals:	3,588 s v	1,271 ft					

Heights

Lane Miles in this community that have been final paved are approximately 2.6.

Lane wines in this community					that have been that paved are approximately 2.0					
Street	Limits			Year	Area (sy)	Length	Class	Final Pave Date		
Central Pkwy & Mars	to			0	1,361	0	2	04/12/2018		
	Totals:	1,361 s y	ft							
Cloister Dr	Marmet Av to Ruthe	er Av		2019	465	180	5	09/21/2019		
	Totals:	465 s y	180 ft							
Cloister Dr & Marmet	to			2019	250	0	5	09/21/2019		
·	Totals:	250 s y	ft							
Halstead St & Straigh	to			2018	120	0	5	09/30/2018		
	Totals:	120 s y	ft							
Marmet Av	Cloister Dr to Term	N Of Cloister	· Dr	2019	597	200	5	09/21/2019		
	Totals:	597 s y	200 ft							
Marshall Av	De Votie Av to Prob	asco St		2021	4,078	1,181	4	08/04/2022		
	Totals:	4,078 s y	1,181 ft							
Marshall Av & De Vot	to			2021	448	0	5	08/04/2022		
·	Totals:	448 s y	ft							
Scioto St	Mcmillan St to Calh	oun St		2018	673	173	5	09/30/2018		
	Calhoun St to Classe	en St		2018	636	163	5	09/30/2018		
	Totals:	1,310 s y	336 ft							
Straight St	Mcmicken Av to Hu	kill Al		2018	267	103	5	09/30/2018		
	Hukill Al to Halstea	d St		2018	243	98	5	09/30/2018		
	Totals:	510 s y	201 ft							

Note: Year shown is Program Year.

Street Rehabilitation Program - Final Pave Date Report by Neighborhood

Class Legend: 0: Residential; 1: Expressways/Freeways; 2: Arterial State & Federal Highways; 3: Principal Arterials; 4: Minor Arterials; 5: Collectors

Sunday, January 21, 2024 Page 58 of 179

TT	•	1		
н	ei	σı	'n	tد
Ll	u	~,	ш	u

Lane Miles in this community that have been final paved are approximately 2.6.

	Lune	wines in this	o communit.	, tiidt iid t	c been iiii	ui pu i cu t	c upp	Tommatery 2.0.
Street	Limits			Year	Area (sy)	Length	Class	Final Pave Date
Vine St	Nixon St to Shields	St		2018	3,566	887	2	08/21/2018
	Shields St to Louis	Av		2018	1,004	261	2	08/21/2018
	Totals:	4,570 s y	1,148 ft					
Vine St & E Shields St	to			2018	854	0	5	08/21/2018
	Totals:	854 s y	ft					
Vine St & Louis Av	to			2018	558	0	3	08/21/2018
	Totals:	558 s y	ft					

Hyde Park

Lane Miles in this community that have been final paved are approximately 17.1.

Street	Limits	Year	Area (sy)	Length	Class	Final Pave Date
Alpine Ter	Paxton Av to Linwood Av	2019	2,954	1,186	5	10/01/2019
	Term Se Of Grandin Ridge Dr to Grandin Ridge	2019	1,742	598	5	10/01/2019
	Grandin Ridge Dr to Alpine Ter	2019	3,346	2,512	5	10/01/2019
	Alpine Ter to Paxton Av	2019	3,444	2,512	5	10/01/2019
	Totals: 11,486 s y 6,808 ft					
Alpine Ter & Grandin	to	2019	261	0	5	10/01/2019
	Totals: 261 s y ft					
Ashmont Av	Shady Ln to Monteith Av	2018	440	240	5	08/28/2018
	Totals: 440 s y 240 ft					
Beecham Ln	Term S Of Ashworth Dr to Ashworth Dr	2018	630	212	5	08/21/2018
	Totals: 630 s y 212 ft					
Bellecrest Av	Pape Av to Ault Park Av	2018	323	103	5	08/21/2018
	Ault Park Av to Saybrook Av	2018	2,068	742	5	08/21/2018
	Totals: 2,392 s y 845 ft					
Columbus Av	Minto Av to Portsmouth Av	2019	621	244	5	10/04/2019
	Portsmouth Av to Term N Of Portsmouth Av	2019	271	106	5	10/04/2019
	Totals: 891 s y 350 ft		·	·		, , , , , , , , , , , , , , , , , , ,
Columbus Av & Ports	to	2019	145	0	5	10/04/2019
	Totals: 145 s y ft					

Note: Year shown is Program Year.

Street Rehabilitation Program - Final Pave Date Report by Neighborhood

Class Legend: 0: Residential; 1: Expressways/Freeways; 2: Arterial State & Federal Highways; 3: Principal Arterials; 4: Minor Arterials; 5: Collectors

Sunday, January 21, 2024 Page 59 of 179

Hyde Park

Lane Miles in this community that have been final paved are approximately 17.1.

Street	Limits		Year		Length		Final Pave Date
Crabapple Ln	Rookwood Dr to Term Nw Of R	Paglaward Du	2019	306	147	5	09/30/2019
Ставарріе Іл	Totals: 306 s		2019	300	14/		09/30/2019
Cuchanula I n. 9. Daala	1	14/11	2019	158	0	5	00/20/2010
Crabapple Ln & Rook	!	y ft	2019	158	U	3	09/30/2019
C I		/ It	2010	4.41	200	_	06/05/2010
Crocus Ln	Fawn Al to Kinmont Av	200 8	2018	441	308	5	06/05/2018
D . D 0.0	Totals: 441 s y	308 ft	-	202	•		00/00/00/0
Downing Dr & Grove	•		2018	382	0	5	08/30/2018
	Totals: 382 s y	y ft	-				
E Rookwood Dr & Ro	•		2019	451	0	5	09/30/2019
	Totals: 451 s y	y ft		I			
E Rookwood Pl & E R			2019	710	0	5	09/30/2019
	Totals: 710 s y	y ft	_		1		
E Rookwood Pl & Roo	to		2019	686	0	5	09/30/2019
	Totals: 686 s y	y ft					
Eastside Av & Perkins	to		2019	160	0	5	10/03/2019
	Totals: 160 s y	y ft	_				
Grace Av	Linwood Av to Utopia Pl		2018	1,897	485	5	08/27/2018
	Utopia Pl to Griest Av		2018	1,464	373	5	08/27/2018
	Griest Av to Springer Av		2018	1,198	307	5	08/27/2018
	Springer Av to Observatory Av		2018	1,577	406	5	08/27/2018
	Observatory Av to Erie Av		2018	2,098	532	5	08/27/2018
	Totals: 8,235 s y	2,103 ft					
Grace Av & Griest Av	to		2018	267	0	5	08/27/2018
	Totals: 267 s y	y ft					
Grace Av & Springer	to		2018	209	0	5	08/27/2018
- · · · · · · · · · · · · · · · · · · ·	Totals: 209 s y	v f t			-		
Grace Av & Utopia Pl	1		2018	251	0	5	08/27/2018
	Totals: 251 s v	v ft			ŭ j		
Grandin Hollow Ln	Term S Of Grandin Rd to Gran	·	2019	1,649	565	5	10/03/2019
Canon Honor Di	Totals: 1,649 s y		-01/	1,010	2 32		10/00/2017
-	1,047 5	20210	_				

Note: Year shown is Program Year.

Street Rehabilitation Program - Final Pave Date Report by Neighborhood

Class Legend: 0: Residential; 1: Expressways/Freeways; 2: Arterial State & Federal Highways; 3: Principal Arterials; 4: Minor Arterials; 5: Collectors

Sunday, January 21, 2024 Page 60 of 179

Hyde Park

Lane Miles in this community that have been final paved are approximately 17.1.

Street	Limits			Year	Area (sy)	Length	Class	Final Pave Date
Grandin Ridge Dr	Lower Grandin Rd to	Alpine Ter		2019	2,870	1,102	5	10/03/2019
	Totals:	2,870 s y	1,102 ft			,		
Griffiths Av & Michig	to	-		2018	241	0	5	08/31/2018
	Totals:	241 s y	ft					
Grovedale Pl	Sigsbee St to Downing	g Dr		2018	663	226	5	08/30/2018
	Totals:	663 s y	226 ft					
Grovedale Pl & Sigsbe	to			2018	236	0	5	08/30/2018
	Totals:	236 s y	ft	_				
Halpin Av	Linwood Av to Willis	Av		2019	1,089	346	5	10/02/2019
	Willis Av to Niles St			2019	1,194	372	5	10/02/2019
	Niles St to Griest Av			2019	1,766	560	5	10/02/2019
	Totals:	4,050 s y	1,278 ft					
Halpin Av & Niles St	to			2019	162	0	5	10/02/2019
	Totals:	162 s y	ft					
Halpin Av & Willis A	to			2019	145	0	5	10/02/2019
	Totals:	145 s y	ft					
Herschel Av	Erie Av to Term N O	f Erie Av		2018	1,238	461	5	08/22/2018
	Totals:	1,238 s y	461 ft	_				
Ivy Av	Larkspur Av to Vista	Av		2019	588	223	5	10/04/2019
	Term E Of Larkspur	Av to Larks	our Av	2019	256	95	5	10/04/2019
	Totals:	845 s y	318 ft					
Ivy Av & Larkspur A	to			2019	250	0	5	10/04/2019
	Totals:	250 s y	ft	_				
Ivy Av & Vista Av	to			2019	322	0	5	10/04/2019
	Totals:	322 s y	ft					
Larkspur Av	Term S Of Ivy Av to	Ivy Av		2019	570	271	5	10/04/2019
	Ivy Av to Term N Of	Ivy Av		2019	1,326	478	5	10/04/2019
	Totals:	1,896 s y	749 ft	_				

Note: Year shown is Program Year.

Street Rehabilitation Program - Final Pave Date Report by Neighborhood

Class Legend: 0: Residential; 1: Expressways/Freeways; 2: Arterial State & Federal Highways; 3: Principal Arterials; 4: Minor Arterials; 5: Collectors

Sunday, January 21, 2024 Page 61 of 179

Hyde Park

Lane Miles in this community that have been final paved are approximately 17.1.

Street	Limits		Year	Area (sy)	Length	Class	Final Pave Date
Menlo Av	Handasyde Ct to Ritchie Av		2018	757	235	5	08/31/2018
	Ritchie Av to Salem St		2018	830	257	5	08/31/2018
	Salem St to Observatory Av		2018	1,010	305	5	08/31/2018
	Totals: 2,596 s y	797 ft					
Michigan Av	Observatory Av to Erie Av		2018	2,095	658	5	08/31/2018
	Erie Av to Gregson Pl		2018	523	125	5	08/31/2018
	Gregson Pl to Griffiths Av		2018	2,658	788	5	08/31/2018
	Griffiths Av to Wasson Rd		2018	2,547	796	5	08/31/2018
	Totals: 7,823 s y	2,367 ft					
Minto Av	Monteith Av to Columbus Av		2018	849	248	5	08/30/2018
	Hyde Park Av to Monteith Av		2018	1,002	283	5	08/30/2018
	Totals: 1,851 s y	531 ft					
Minto Av & Columbu	to		2018	165	0	5	08/30/2018
	Totals: 165 s y	ft					
Minto Av & Monteith	to		2018	165	0	5	08/30/2018
	Totals: 165 s y	ft					
Pape Av & Bellecrest	to		2018	464	0	5	08/21/2018
	Totals: 464 s y	ft					
Paxton Av & Alpine T	to		2019	369	0	5	10/01/2019
•	Totals: 369 s y	ft					
Pembroke Av	Amberson Av to Brentwood Av		2018	1,787	686	5	08/22/2018
	Totals: 1,787 s y	686 ft					
Perkins Ln	Eastside Av to Edwards Rd		2019	663	203	5	10/03/2019
	Westside Av to Eastside Av		2019	839	262	5	10/03/2019
	Totals: 1,503 s y	465 ft					
Perkins Ln & Westsid	to		2019	157	0	5	10/03/2019
	Totals: 157 s y	ft		,			
Pinegrove Av & St Ch	to		2019	154	0	5	10/03/2019
	Totals: 154 s y	ft		,			
			_				

Note: Year shown is Program Year.

Street Rehabilitation Program - Final Pave Date Report by Neighborhood

Class Legend: 0: Residential; 1: Expressways/Freeways; 2: Arterial State & Federal Highways; 3: Principal Arterials; 4: Minor Arterials; 5: Collectors

Sunday, January 21, 2024 Page 62 of 179

Hyde Park

Lane Miles in this community that have been final payed are approximately 17.1.

	Lane Willes in this community t	nat nave	been iina	i paved ar	e appr	oximately 17.1
Street	Limits	Year	Area (sy)	Length	Class	Final Pave Date
Portsmouth Av	Columbus Av to Paxton Av	2018	1,332	525	5	08/30/2018
	Totals: 1,332 s y 525 ft					
Ritchie Av & Menlo A	to	2018	191	0	5	08/31/2018
	Totals: 191 s y ft					
Rookwood Ct	Term Nw Of S Rookwood Dr to Rookwood Dr	2019	867	259	5	09/30/2019
	Term Sw Of Rookwood Dr to Rookwood Dr	2019	1,386	462	5	09/30/2019
	Totals: 2,252 s y 721 ft	_				
Rookwood Dr	Edwards Rd to Rookwood Dr	2019	507	232	5	10/03/2019
	Rookwood Dr to Rookwood Ln	2019	995	475	5	10/03/2019
	Rookwood Dr to Rookwood Ln	2019	713	290	5	09/30/2019
	Rookwood Ln to Rookwood Dr	2019	974	342	5	09/30/2019
	Rookwood Dr to Unknown	2019	1,184	456	5	09/30/2019
	Grandin Rd to Crabapple Ln	2019	830	332	5	09/30/2019
	Crabapple Ln to Rookwood Ct	2019	403	158	5	09/30/2019
	Rookwood Ct to Rookwood Pl	2019	689	255	5	09/30/2019
	Rookwood Pl to Rookwood Dr	2019	1,512	566	5	09/30/2019
	Rookwood Dr to Term Ne Of E Rookwood Dr	2019	2,003	790	5	09/30/2019
	Rookwood Dr to Term Ne Of E Rookwood Dr	2019	441	186	5	09/30/2019
	Rookwood Ct to Rookwood Dr	2019	1,921	897	5	09/30/2019
	Rookwood Dr to Rookwood Dr	2019	1,195	546	5	09/30/2019
	Totals: 13,367 s y 5,525 ft	- .				
Rookwood Dr & E Ro	to	2019	714	0	5	09/30/2019
	Totals: 714 s y ft	_				
Rookwood Dr & W R	to	2019	422	0	5	09/30/2019
	Totals: 422 s y ft					
Rookwood Ln	Rookwood Dr to Term E Of E Rookwood Dr	2019	556	212	5	09/30/2019
	Totals: 556 s y 212 ft	_				
Rookwood Pl	Rookwood Pl to Unknown	2019	666	295	5	09/30/2019
	Totals: 666 s y 295 ft					
		-				

Note: Year shown is Program Year.

Street Rehabilitation Program - Final Pave Date Report by Neighborhood

Class Legend: 0: Residential; 1: Expressways/Freeways; 2: Arterial State & Federal Highways; 3: Principal Arterials; 4: Minor Arterials; 5: Collectors

Sunday, January 21, 2024 Page 63 of 179

Hyde Park

Lane Miles in this community that have been final paved are approximately 17.1.

	Eune M	ites iii tiiis	community	mut mu v c		-		Ozminately 1711
Street	Limits			Year	Area (sy)	Length	Class	Final Pave Date
S Rookwood Dr & E	to			2019	134	0	5	09/30/2019
	Totals:	134 s y	ft					
S Rookwood Dr & S R	to			2019	439	0	5	09/30/2019
	Totals:	439 s y	ft	_				
Salem St & Menlo Av	to			2018	177	0	5	08/31/2018
	Totals:	177 s y	ft	_				
Shady Ln	Erie Av to Ziegle Av			2019	687	427	5	10/04/2019
	Totals:	687 s y	427 ft					
Shaw Av	Linwood Av to Linsh	aw Ct		2018	976	249	4	08/29/2018
	Linshaw Ct to Erie A	v		2018	1,379	353	4	08/29/2018
	Totals:	2,355 s y	602 ft					
Shaw Av & Linshaw	to			2018	355	0	5	08/29/2018
	Totals:	355 s y	ft					
St Charles Pl	St Charles Pl to Tern	n E Of St Cha	ırles Pl	2019	872	288	5	10/03/2019
	Erie Av to Pinegrove	Av		2019	1,648	515	5	10/03/2019
	Pinegrove Av to St C	harles Pl		2019	826	239	5	10/03/2019
	Totals:	3,346 s y	1,042 ft	_				
Torrence Ct & Torren	to			2019	143	0	5	10/04/2019
	Totals:	143 s y	ft	_				
Utopia Pl	Term W Of Grace A	v to Grace Av	7	2018	1,124	491	5	08/24/2018
	Totals:	1,124 s y	491 ft					
W Rookwood Dr & E	to			2019	480	0	5	09/30/2019
	Totals:	480 s y	ft					
Whitman Ct & Torre	to			2019	109	0	5	10/04/2019
	Totals:	109 s y	ft					
Willis Av	Unnamed Al to Delta	Av		2018	644	200	5	08/28/2018
	Halpin Av to Unname	ed Al		2018	1,569	481	5	08/28/2018
	Totals:	2,213 s y	681 ft	= .				
Willowlea Ct	Term S Of Ashworth	Dr to Ashwo	orth Dr	2018	1,036	318	5	08/21/2018
	Totals:	1,036 s y	318 ft	_				

Note: Year shown is Program Year.

Street Rehabilitation Program - Final Pave Date Report by Neighborhood

Class Legend: 0: Residential; 1: Expressways/Freeways; 2: Arterial State & Federal Highways; 3: Principal Arterials; 4: Minor Arterials; 5: Collectors

Sunday, January 21, 2024 Page 64 of 179

Hyde Park

Lane Miles in this community that have been final paved are approximately 17.1.

		•			1		•
Street	Limits		Year	Area (sy)	Length	Class	Final Pave Date
Ziegle Av	Shady Ln to Monteith Av		2019	215	162	5	10/04/2019
	Totals: 215 s y 162 f	t					
Zumstein Av	South Term to Erie Av		2018	1,280	333	5	08/27/2018
	Erie Av to Madison Rd		2018	6,415	1,666	5	08/27/2018
	Totals: 7,696 s v 1,999 f	t					

Kennedy Heights

Lane Miles in this community that have been final paved are approximately 10.5.

Street	Limits			Year	Area (sy)	Length	Class	Final Pave Dat
Afton Av	Iris Av to Term N	Of Iris Av		2020	1,163	512	5	10/31/2020
	Totals:	1,163 s y	512 ft					
Aikenside Av	Wyatt Av to Skylin	ne Dr		0	565	218	5	05/18/2021
	Totals:	565 s y	218 ft					
Amberacres Dr	Term Sw Of Section	on Rd to Section	Rd	2019	1,628	546	5	08/12/2020
	Totals:	1,628 s y	546 ft					
Coleridge Av	Standish Av to Zir	ısle Av		2019	736	261	5	08/12/2020
	Zinsle Av to Kirku	ıp Av		2019	762	277	5	08/12/2020
	Kirkup Av to Odii	ı Av		2019	586	271	5	08/12/2020
	Odin Av to Hampt	on Dr		2019	503	191	5	08/12/2020
	Hampton Dr to M	ontgomery Rd		2019	1,320	331	5	08/12/2020
	Iona Av to Standis	sh Av		2019	741	277	5	08/12/2020
	Term S Of Iona A	v to Iona Av		2019	117	52	5	08/12/2020
	Totals:	4,765 s y	1,660 ft	<u> </u>				
Coleridge Av & Iona	to			2019	289	0	5	08/12/2020
	Totals:	289 s y	ft					
Coleridge Av & Kirku	to			2019	307	0	5	08/12/2020
	Totals:	307 s y	ft					
Coleridge Av & Odin	to			2019	306	0	5	08/12/2020
	Totals:	306 s y	ft	_				
Coleridge Av & Zinsle	to		·	2019	633	0	5	08/12/2020
	Totals:	633 s y	ft					
·								

Note: Year shown is Program Year.

Street Rehabilitation Program - Final Pave Date Report by Neighborhood

Class Legend: 0: Residential; 1: Expressways/Freeways; 2: Arterial State & Federal Highways; 3: Principal Arterials; 4: Minor Arterials; 5: Collectors

Sunday, January 21, 2024 Page 65 of 179

Kennedy Heights

Lane Miles in this community that have been final paved are approximately 10.5.

Street	Limits	Year	Area (sy)	Length	Class	Final Pave Date
Dante Av	Iris Av to Doon Av	2019	794	301	5	08/12/2020
	Doon Av to Bantry Av	2020	1,371	448	5	09/30/2020
	Totals: 2,164 s y 749 ft					
Dante Av & Iris Av &	to	2019	558	0	5	08/12/2020
	Totals: 558 s y ft					
Dunloe Av	Red Bank Rd to Hedge Av	2019	1,534	581	5	08/12/2020
	Term W Of Red Bank Rd to Red Bank Rd	2019	454	199	5	08/12/2020
	Totals: 1,988 s y 780 ft					
Hampton Dr & Coleri	to	2019	555	0	5	08/12/2020
	Totals: 555 s y ft					
Hedge Av	Standish Av to Zinsle Av	2020	669	290	5	09/30/2020
	Zinsle Av to Kirkup Av	2020	638	291	5	09/30/2020
	Kirkup Av to Odin Av	2020	636	292	5	09/30/2020
	Odin Av to Highland Av	2020	328	138	5	09/30/2020
	Totals: 2,271 s y 1,011 ft					
Iona Av	Hedge Av to Hedge Av	2020	195	76	5	09/30/2020
	Red Bank Rd to Hedge Av	2020	1,317	594	5	09/30/2020
	Coleridge Av to Term E Of Coleridge Av	2020	891	458	5	10/31/2020
	Totals: 2,403 s y 1,128 ft					
Kennedy Av	Montgomery Rd to Iris Av	2020	1,003	357	5	10/15/2020
	Iris Av to Iris Av	2020	389	150	5	10/15/2020
	Iris Av to Term N Of Iris Av	2020	2,638	1,001	5	10/15/2020
	Totals: 4,029 s y 1,508 ft					

Note: Year shown is Program Year.

Street Rehabilitation Program - Final Pave Date Report by Neighborhood

Class Legend: 0: Residential; 1: Expressways/Freeways; 2: Arterial State & Federal Highways; 3: Principal Arterials; 4: Minor Arterials; 5: Collectors

Sunday, January 21, 2024 Page 66 of 179

Kennedy Heights

Lane Miles in this community that have been final paved are approximately 10.5.

Street	Limits			Year	Area (sy)	Length	Class	Final Pave Date
Montgomery Rd	Orchard Ln to F	Beechview Cir		2019	2,968	542	2	04/27/2020
	Beechview Cir to	o Rogers Park Pl		2019	1,650	301	2	04/27/2020
	Rogers Park Pl	to Bantry Av		2019	651	118	2	04/27/2020
	Bantry Av to Ty	ne Av		2019	1,272	228	2	04/27/2020
	Tyne Av to Keni	nedy Av		2019	2,142	387	2	04/27/2020
	Kennedy Av to 1	Kennedy Av		2019	672	125	2	04/27/2020
	Kennedy Av to I	Mchugh Pl		2019	2,303	392	2	04/27/2020
	Mchugh Pl to Ra	avenal Ct		2019	374	66	2	04/27/2020
	Ravenal Ct to C	oleridge Av		2019	891	163	2	04/27/2020
	Totals:	12,922 s y	2,322 ft					
Montgomery Rd & Ba	to			2019	477	0	5	04/27/2020
	Totals:	477 s y	ft					
Montgomery Rd & Be	to			2019	323	0	5	04/27/2020
	Totals:	323 s y	ft					
Montgomery Rd & Co	to	•		2019	354	0	2	04/27/2020
	Totals:	354 s y	ft					
Montgomery Rd & Ke	to			2019	483	0	5	04/27/2020
	to			2019	764	0	4	04/27/2020
	Totals:	1,247 s y	ft					
Montgomery Rd & M	to	, ,		2019	626	0	5	04/27/2020
	Totals:	626 s y	ft	'	,			
Montgomery Rd & Ra	to	•		2019	392	0	5	04/27/2020
	Totals:	392 s y	ft			- 1		
Montgomery Rd & Ro	to		-	2019	315	0	5	04/27/2020
	Totals:	315 s y	ft			-		
Montgomery Rd & Ty	to			2019	449	0	5	04/27/2020
	Totals:	449 s y	ft		1	-		
Northdale Pl		Term Ne Of Kenne		2019	1,597	520	5	08/13/2020
	Totals:	1,597 s y	520 ft	2017	1,077	220		00/10/2020

Note: Year shown is Program Year.

Street Rehabilitation Program - Final Pave Date Report by Neighborhood

Class Legend: 0: Residential; 1: Expressways/Freeways; 2: Arterial State & Federal Highways; 3: Principal Arterials; 4: Minor Arterials; 5: Collectors

Sunday, January 21, 2024 Page 67 of 179

Kennedy Heights

Lane Miles in this community that have been final paved are approximately 10.5.

	Lane wines in this communit	ij iliai liave	been ma	paveu ai	c appi	Oximately 10.5
Street	Limits	Year	Area (sy)	Length	Class	Final Pave Date
Odin Av	Hedge Av to Plainfield Rd	2020	2,046	911	5	09/30/2020
	Red Bank Rd to Hedge Av	2020	1,880	861	5	09/30/2020
	Totals: 3,926 s y 1,772 ft					
Orchard Ln	Montgomery Rd to Pace Av	2020	6,210	1,893	5	09/30/2020
	Totals: 6,210 s y 1,893 ft					
Pace Av	Orchard Ln to Bantry Av	2019	1,364	443	5	08/13/2020
	Totals: 1,364 s y 443 ft					
Ravenwood Av	Tyne Av to Kennedy Av	2019	792	370	5	08/13/2020
	Totals: 792 s y 370 ft					
Robison Rd	Woodford Rd to Montgomery Rd	2020	5,422	2,279	5	09/30/2020
	Totals: 5,422 s y 2,279 ft					
Standish Av & Coleri	to	2019	185	0	5	08/12/2020
	Totals: 185 s y ft					
Tyne Av	Zinsle Av to Mary Anne Ln	2020	637	243	5	09/30/2020
	Mary Anne Ln to Montgomery Rd	2020	803	313	5	09/30/2020
	Totals: 1,440 s y 556 ft		·			

Linwood

Lane Miles in this community that have been final paved are approximately 2.8.

Street	Limits	Year	Area (sv)	Length	Class	Final Pave Date
Street	Limits	1 cai	Arca (sy)	Length	Class	rmai r ave Dau
Bouton St	Heekin Av to Russell Av	2019	659	386	5	10/02/2019
	Totals: 659 s y 386 ft					
Columbia Pkwy	Deltamont Ln to Kitrick Ln	2019	3,377	890	2	09/27/2019
	Totals: 3,377 s y 890 ft					
Russell Av	Bouton St to Leonard St	2018	1,932	611	5	08/02/2018
	Archer Av to Bouton St	2018	926	292	5	08/02/2018
	Eastern Av to Term Nw Of Eastern Av	2019	322	89	5	10/02/2019
	Totals: 3,180 s y 992 ft					
Wilmer Av	Beechmont Cir to Beechmont Av To Beechmont C	2018	157	308	2	08/28/2018
	Playfield Ln to Beechmont Cir	2018	1,431	384	2	08/28/2018
	Totals: 1,588 s y 692 ft					

Note: Year shown is Program Year.

Street Rehabilitation Program - Final Pave Date Report by Neighborhood

Class Legend: 0: Residential; 1: Expressways/Freeways; 2: Arterial State & Federal Highways; 3: Principal Arterials; 4: Minor Arterials; 5: Collectors

Sunday, January 21, 2024 Page 68 of 179

Linwood

Lane Miles in this community that have been final paved are approximately 2.8.

			3 0 0 111111111111111111111111111111111		0 20011 1111	ar partou c	P P	Tommatery 2.0
Street	Limits			Year	Area (sy)	Length	Class	Final Pave Date
Wilmer Av & Beechm	to			2018	2,019	0	3	08/28/2018
	Totals:	2,019 s y	ft					
Wooster Rd	Wooster Rd to H	utton St	_	2018	520	479		09/27/2018
	Beechmont Av T	o Wooster Rd Ra	mp to Wooster	2018	424	479		09/27/2018
	Wooster Rd To E	Beechmont Cir R	amp to Wooster	2018	590	479		09/27/2018
	Hutton St to Woo	oster Road Bridg	e	2018	1,083	5,324	2	09/27/2018
	Totals:	2,617 s y	6,761 ft					
Wooster Rd & Beech	to			2018	1,857	0	3	09/27/2018
	Totals:	1,857 s y	ft					
Wooster Rd & Hutton	to	•		2018	844	0	5	09/27/2018
	Totals:	844 s y	ft					

Lower Price Hill

Lane Miles in this community that have been final paved are approximately 4.6.

	•					•
Street	Limits	Year	Area (sy)	Length	Class	Final Pave Date
Church St	Term S Of St Michael St to St Michael St	2021	593	184	5	09/10/2022
	Totals: 593 s y 184 ft					
Elberon Av	Maryland Av to Elberon Av To W 6th Eb Ramp	2021	2,385		2	09/10/2022
	Totals: 2,385 s y ft					
Gest St	Dalton Av to Evans St	2019	13,016	3,039	4	07/01/2020
	Totals: 13,016 s y 3,039 ft					
Neave St	Term S Of St Michael St to St Michael St	2021	598			10/11/2022
	St Michael St to Storrs St	2021	746	231	5	10/11/2022
	Storrs St to Staebler St	2021	487	150	5	10/11/2022
	Totals: 1,831 s y 381 ft					
Pardee Al	Burns St to Depot St	2021	345	257	7	09/10/2022
	Depot St to Oswald Al	2021	492	314	7	09/10/2022
	Oswald Al to State Av	2021	148	98	7	09/10/2022
	Totals: 985 s y 669 ft					

Note: Year shown is Program Year.

Street Rehabilitation Program - Final Pave Date Report by Neighborhood

Class Legend: 0: Residential; 1: Expressways/Freeways; 2: Arterial State & Federal Highways; 3: Principal Arterials; 4: Minor Arterials; 5: Collectors

Sunday, January 21, 2024 Page 69 of 179

Lower Price Hill

Lane Miles in this community that have been final paved are approximately 4.6.

Street	Limits	Year	Area (sy)	Length	Class	Final Pave Date
South St	Evans St to Woodrow St	0	561	168	5	05/22/2018
	Woodrow St to Summer St	0	719	212	5	05/22/2018
	Totals: 1,280 s y 380 ft					
Staebler St	Term E Of Neave St to Neave St	2021	799	193	5	09/10/2022
	Neave St to State Av	2021	310	123	5	09/10/2022
	Totals: 1,109 s y 316 ft					
Storrs St	Burns St to Desalears Al	2021	322	98	5	09/10/2022
	Desalears Al to Neave St	2021	1,563	486	5	09/10/2022
	Neave St to State Av	2021	575	152	5	09/10/2022
	Totals: 2,459 s y 736 ft					
Summer St	South St to Term N Of South St	0	1,346	421	5	05/22/2018
	Gest St to Term N Of Gest St	2018	2,254	702	5	07/17/2018
	Totals: 3,601 s y 1,123 ft					

Madisonville

Lane Miles in this community that have been final paved are approximately 46.5.

								•
Street	Limits			Year	Area (sy)	Length	Class	Final Pave Date
Alpha St & Weltner S	to			2020	236	0	5	08/04/2021
	Totals:	236 s y	ft	_				
Anderson Pl	Madison Rd to C	handler St		2022	2,601	1,013	5	10/14/2022
	Totals:	2,601 s y	1,013 ft	_				
Anderson Pl & Chand	to			2020	252	0	5	08/03/2021
	Totals:	252 s y	ft	_				
Berwick Av	Palmetto St to Br	itton Av		2018	703	247	5	08/28/2018
	Britton Av to Me	rwin Av		2018	571	213	5	08/28/2018
	Merwin Av to Cir	nc Colutp Corpli	ne	2018	312	120	5	08/28/2018
	Totals:	1,587 s y	580 ft	_				
Berwick Av & Britton	to			2018	286	0	5	08/28/2018
	Totals:	286 s y	ft	_				
Berwick Av & Merwi	to			2018	187	0	5	08/28/2018
	Totals:	187 s y	ft	<u> </u>				

Note: Year shown is Program Year.

Street Rehabilitation Program - Final Pave Date Report by Neighborhood

Class Legend: 0: Residential; 1: Expressways/Freeways; 2: Arterial State & Federal Highways; 3: Principal Arterials; 4: Minor Arterials; 5: Collectors

Sunday, January 21, 2024 Page 70 of 179

Madisonville

Lane Miles in this community that have been final paved are approximately 46.5.

Street	Limits	Year	Area (sy)	Length	Class	Final Pave Date
Blaesi St	East Ledge St to Term N Of	2018	945	348	5	08/22/2018
	Totals: 945 s y 348 ft					
Blaesi St & East	Ledg to	2018	153	0	5	08/22/2018
	Totals: 153 s y ft					
Bramble Av	Edith Av to Plainville Rd	2018	1,915	471	4	11/14/2018
	Blaney Av to Edith Av	2018	1,382	337	4	11/14/2018
	Marietta St to Blaney Av	2018	2,022	496	4	11/14/2018
	Settle St to Marietta St	2018	703	171	4	11/14/2018
	Homer Av to Homer Av	2018	484	117	4	11/14/2018
	Simpson Av to Homer Av	2018	976	241	4	11/14/2018
	Watterson St to Simpson Av	2018	1,553	377	4	11/14/2018
	Watterson St to Watterson St	2018	312	74	4	11/14/2018
	Normandy Av to Watterson St	2018	482	118	4	11/14/2018
	Whetsel Av to Normandy Av	2018	436	108	4	11/14/2018
	Whetsel Av to Whetsel Av	2018	422	106	4	11/14/2018
	Azalea Av to Whetsel Av	2018	1,966	441	4	11/14/2018
	Conant St to Azalea Av	2018	2,569	577	4	11/14/2018
	Sherwood Av to Conant St	2018	1,051	235	4	11/14/2018
	Erie Av to Sherwood Av	2018	2,018	445	4	11/14/2018
	Homer Av to Settle St	2018	2,766	703	4	11/14/2018
	Totals: 21,056 s y 5,017 ft					
Bramble Av & A	zalea to	2018	221	0	4	11/14/2018
	Totals: 221 s y ft					
Bramble Av & B	laney to	2018	309	0	4	11/14/2018
	Totals: 309 s y ft					
Bramble Av & C	onant to	2018	259	0	4	11/14/2018
	Totals: 259 s y ft					
Bramble Av & E		2018	259	0	4	11/14/2018
	Totals: 259 s y ft					

Note: Year shown is Program Year.

Street Rehabilitation Program - Final Pave Date Report by Neighborhood

Class Legend: 0: Residential; 1: Expressways/Freeways; 2: Arterial State & Federal Highways; 3: Principal Arterials; 4: Minor Arterials; 5: Collectors

Sunday, January 21, 2024 Page 71 of 179

Madisonville

Lane Miles in this community that have been final paved are approximately 46.5.

Street	Limits	wines in this co		Year		Length		Final Pave Date
Bramble Av & Erie A	to			2018	670	0	4	05/28/2019
	Totals:	670 s y	ft			-		
Bramble Av & Homer	to			2018	210	0	4	11/14/2018
	to			2018	236	0	4	11/14/2018
	Totals:	446 s y	ft					
Bramble Av & Mariet	to			2018	246	0	4	11/14/2018
	Totals:	246 s y	ft					
Bramble Av & Norma	to			2018	241	0	4	11/14/2018
	Totals:	241 s y	ft					_
Bramble Av & Settle	to			2018	277	0	4	11/14/2018
	Totals:	277 s y	ft					
Bramble Av & Sherw	to			2018	291	0	4	11/14/2018
	Totals:	291 s y	ft					_
Bramble Av & Simpso	to			2018	467	0	4	11/14/2018
	Totals:	467 s y	ft					
Bramble Av & Watter	to			2018	301	0	4	11/14/2018
	to			2018	203	0	4	11/14/2018
	Totals:	505 s y	ft	<u></u>				
Bramble Av & Whetse	to			2018	279	0	4	11/14/2018
	to			2018	410	0	4	11/14/2018
	Totals:	689 s y	ft	<u></u>				
Britton Av	Berwick Av to Gr	ove Av		2018	1,644	549	5	08/23/2018
	Kenmore Av to B	erwick Av		2018	1,983	662	5	08/23/2018
	Plainville Rd to K	enmore Av		2018	1,777	622	5	08/23/2018
	Blaney Av to Plai	nville Rd		2018	1,887	718	5	08/23/2018
	Marietta St to Bla	nney Av		2018	1,274	486	5	08/23/2018
	Term W Of Mari	etta St to Marietta	St	2018	989	363	5	08/23/2018
	Totals:	9,553 s y 3	,400 ft			Ti di		, , , , , , , , , , , , , , , , , , , ,
Britton Av & Grove A				2018	223	0	5	08/23/2018
-	Totals:	223 s y	ft	_				

Note: Year shown is Program Year.

Street Rehabilitation Program - Final Pave Date Report by Neighborhood

Class Legend: 0: Residential; 1: Expressways/Freeways; 2: Arterial State & Federal Highways; 3: Principal Arterials; 4: Minor Arterials; 5: Collectors

Sunday, January 21, 2024 Page 72 of 179

Madisonville

Lane Miles in this community that have been final paved are approximately 46.5.

Street	Limits	Year	Area (sy)	Length	Class	Final Pave Date
Brotherton Ct	Red Bank Exwy to Erie Av	2021	819	0		11/09/2022
	Totals: 819 s y ft					
Buckingham Pl	Plainville Rd to CinclColutp Corpline	2022	1,099	413	5	09/22/2022
	Totals: 1,099 s y 413 ft					
Camargo Rd	Madison Rd to East Ledge St	2020	674	232	3	08/07/2021
	East Ledge St to CinclColutp Corpline	2020	1,823	673	3	08/07/2021
	Totals: 2,496 s y 905 ft					_
Camargo Rd & East l	L to	2020	236	0	5	08/07/2021
	Totals: 236 s y ft					_
Carothers St & Whets	s to	2018	395	0	5	10/29/2018
	Totals: 395 s y ft					
Chandler St	Unnamed Al to Ward St	2020	467	143	5	08/03/2021
	Whetsel Av to Unnamed Al	2020	472	144	5	08/03/2021
	Ravenna St to Whetsel Av	2020	948	288	5	08/03/2021
	Ebersole Av to Ravenna St	2020	1,357	414	5	08/03/2021
	Stewart Av to Ebersole Av	2020	1,032	314	5	08/03/2021
	Dora St to Stewart Av	2020	923	281	5	08/03/2021
	Anderson Pl to Dora St	2020	469	138	5	08/03/2021
	Term W Of Anderson Pl to Anderson Pl	2020	216	67	5	08/03/2021
	Totals: 5,884 s y 1,789 ft					
Chandler St & Dora S	s to	2020	250	0	5	08/03/2021
	Totals: 250 s y ft	_				
Chandler St & Eberso	to	2020	337	0	5	08/03/2021
	Totals: 337 s y ft					
Chandler St & Raven	to	2020	320	0	5	08/03/2021
	Totals: 320 s y ft					
Chandler St & Ward	to	2020	246	0	5	08/04/2021
	Totals: 246 s y ft					

Note: Year shown is Program Year.

Street Rehabilitation Program - Final Pave Date Report by Neighborhood

Class Legend: 0: Residential; 1: Expressways/Freeways; 2: Arterial State & Federal Highways; 3: Principal Arterials; 4: Minor Arterials; 5: Collectors

Sunday, January 21, 2024 Page 73 of 179

Madisonville

Lane Miles in this community that have been final paved are approximately 46.5.

Street	Limits	Year	Area (sy)	Length	Class	Final Pave Date
Chapman St	Desmond St to Unnamed Al	2018	396	155	5	08/22/2018
	Chandler St to Manuel St	2018	874	343	5	08/22/2018
	Manuel St to Alpha St	2018	754	303	5	08/22/2018
	Unnamed Al to Chandler St	2018	398	158	5	08/22/2018
	Sierra St to Unnamed Al	2022	457	155	5	09/22/2022
	Unnamed Al to Desmond St	2022	487	158	5	09/22/2022
	Totals: 3,367 s y 1,272 ft					
Chapman St & Ma	nue to	2018	185	0	5	08/22/2018
	Totals: 185 s y ft					
Collinwood Pl	Madison Rd to Term N Of Madison Rd	2020	851	407	5	08/05/2021
	Totals: 851 s y 407 ft					_
Conant St	Bramble Av to Adelphi St	2022	886	347	5	10/13/2022
	Adelphi St to Whitney Av	2022	834	323	5	10/13/2022
	Totals: 1,721 s y 670 ft					
Cornish St	Ward St to Owasco St	2022	362	191	5	09/22/2022
	Unnamed Al to Ward St	2022	337	132	5	09/22/2022
	Whetsel Av to Unnamed Al	2022	344	141	5	09/22/2022
	Totals: 1,043 s y 464 ft					
Cornish St & Ward	d St to	2020	209	0	5	08/04/2021
	Totals: 209 s y ft					
Covington Av	Osgood St to Stewart Av	2022	607	227	5	09/22/2022
	Armada Pl to Osgood St	2022	647	251	5	09/22/2022
	Totals: 1,255 s y 478 ft					

Note: Year shown is Program Year.

Street Rehabilitation Program - Final Pave Date Report by Neighborhood

Class Legend: 0: Residential; 1: Expressways/Freeways; 2: Arterial State & Federal Highways; 3: Principal Arterials; 4: Minor Arterials; 5: Collectors

Sunday, January 21, 2024 Page 74 of 179

Madisonville

Lane Miles in this community that have been final paved are approximately 46.5.

Street	Limits	Year	Area (sy)	Length	Class	Final Pave Date
Desmond St	Roanoke St to Term E Of Roanoke St	2018	1,087	316	5	08/27/2018
	Unnamed Al to Roanoke St	2018	580	178	5	08/27/2018
	Conway St to Unnamed Al	2018	209	65	5	08/27/2018
	Kenwood Rd to Conway St	2018	426	132	5	08/27/2018
	Glenshade Av to Kenwood Rd	2018	1,625	497	5	08/27/2018
	Chapman St to Glenshade Av	2018	1,780	548	5	08/27/2018
	Mathis St to Chapman St	2018	695	212	5	08/27/2018
	Ward St to Mathis St	2018	967	297	5	08/27/2018
	Totals: 7,368 s y 2,245 ft					
Desmond St & Chapm	to	2018	213	0	5	08/27/2018
	Totals: 213 s y ft					
Desmond St & Conwa	to	2018	165	0	5	08/27/2018
	Totals: 165 s y ft	_				
Desmond St & Glensh	to	2018	244	0	5	08/27/2018
	Totals: 244 s y ft	= .				
Desmond St & Mathis	to	2018	140	0	5	08/27/2018
	Totals: 140 s y ft	_				
Desmond St & Roano	to	2018	161	0	5	08/27/2018
	Totals: 161 s y ft					
Dora St	Chandler St to Term N Of Chandler St	2019	611	227	5	06/15/2019
	Totals: 611 s y 227 ft	_				
Duck Creek Ct	Duck Creek Rd to Term E Of Duck Creek Rd	2021	836	227	5	10/18/2021
	Totals: 836 s y 227 ft	_				

Note: Year shown is Program Year.

Street Rehabilitation Program - Final Pave Date Report by Neighborhood

Class Legend: 0: Residential; 1: Expressways/Freeways; 2: Arterial State & Federal Highways; 3: Principal Arterials; 4: Minor Arterials; 5: Collectors

Sunday, January 21, 2024 Page 75 of 179

Madisonville

Lane Miles in this community that have been final paved are approximately 46.5.

Street	Limits			Year	Area (sy)	Length	Class	Final Pave Date
Duck Creek Rd	Red Bank Rd to Red	d Bank Exwy		2020	1,411	185	3	10/21/2021
	Duck Creek Ct to R	ed Bank Rd		2020	1,673	282	3	10/21/2021
	Eastwood Dr to Duc	ck Creek Ct		2020	5,174	787	3	10/21/2021
	Overbrook Pl to Eas	stwood Dr		2020	4,777	1,007	3	10/21/2021
	Strathmore Dr to O	verbrook Pl		2020	3,447	878	3	10/21/2021
	Shawanoe Trl to Str	rathmore Dr		2020	478	121	3	10/21/2021
	Saguin St to Shawar	noe Trl		2020	2,393	607	3	10/21/2021
	Kennedy Av to Sagu	uin St		2020	2,104	465	3	10/21/2021
	Totals:	21,456 s y	4,332 ft					
Duck Creek Rd & Duc	to			2020	445	0	5	10/21/2021
	Totals:	445 s y	ft					
Duck Creek Rd & Eas	to			2020	1,169	0	4	10/21/2021
	Totals:	1,169 s y	ft					
Duck Creek Rd & Oa	to			2020	1,513	0	4	10/21/2021
	Totals:	1,513 s y	ft					
Duck Creek Rd & Red	to			2020	872	0	5	10/21/2021
	Totals:	872 s y	ft					
Duck Creek Rd & Sag	to			2020	484	0	5	10/21/2021
	Totals:	484 s y	ft					
Duck Creek Rd & Sha	to			2020	549	0	5	10/21/2021
<u> </u>	Totals:	549 s y	ft					
East Ledge St	Blaesi St to Camarg	go Rd		2018	664	253	5	08/22/2018
	Jameson St to Blaes	i St		2018	604	232	5	08/22/2018
	Roanoke St to Jame	son St		2018	471	192	5	08/22/2018
	Totals:	1,740 s y	677 ft					
East Ledge St & Jame	to			2018	164	0	5	08/22/2018
	Totals:	164 s y	ft					
Eastwood Dr	Duck Creek Rd to I	Kingsley Dr		2020	7,317	1,331	5	08/05/2021
	Totals:	7,317 s y	1,331 ft					
		-						

Note: Year shown is Program Year.

Street Rehabilitation Program - Final Pave Date Report by Neighborhood

Class Legend: 0: Residential; 1: Expressways/Freeways; 2: Arterial State & Federal Highways; 3: Principal Arterials; 4: Minor Arterials; 5: Collectors

Sunday, January 21, 2024 Page 76 of 179

Madisonville

Lane Miles in this community that have been final paved are approximately 46.5.

Street	Limits	Year		Length		Final Pave Date
2 12 1 1 1	***		` • /		5	
Eastwood Dr & Kings	Totals: 631 s y ft	2018	631	0	5	08/25/2018
Erie Av	Erie Station Ln to Bramble Av	2010	1 240	217	3	05/20/2010
Erie Av		2018	1,349		3	05/28/2019
	Murray Av to Erie Station Ln Totals: 3.542 s v 566 ft	2018	2,193	349	3	05/28/2019
E: 4 0 4 1 DI		2010	(11	0		05/20/2010
Erie Av & Arnsby Pl	to C11	2018	611	0	5	05/28/2019
	Totals: 611 s y ft	****		•		0.7.100.100.10
Erie Av & Brotherton		2018	0	0	4	05/28/2019
	Totals: s y ft					
Erie Av & Murray Av		2018	4,692	0	4	05/28/2019
	Totals: 4,692 s y ft		,			
Erie Av & Whetsel Av	to	2018	743	0	4	10/29/2018
	Totals: 743 s y ft					
Erie Ct	Term Sw Of Brotherton Ct to Brotherton Ct	2018	2,708	615	5	08/24/2018
	Totals: 2,708 s y 615 ft					
Glenshade Av	Prentice St to Madison Rd	2022	690	290	5	10/13/2022
	Madison Rd to Sierra St	2022	775	290	5	10/13/2022
	Sierra St to Unnamed Al	2022	314	128	5	10/13/2022
	Unnamed Al to Desmond St	2022	406	160	5	10/13/2022
	Desmond St to Unnamed Al	2022	302	146	5	10/13/2022
	Unnamed Al to Chandler St	2022	317	156	5	10/13/2022
	Totals: 2,803 s y 1,170 ft					
Grove Av	Cinc Colutp Marmnt Corpline to Palmetto St	2018	302	124	5	08/23/2018
	Palmetto St to Britton Av	2018	615	238	5	08/23/2018
	Totals: 917 s y 362 ft					
Grove Av & Palmetto	to	2018	186	0	5	08/23/2018
	Totals: 186 s y ft	•	,	- !		
Hetzel St	Red Bank Rd to Armada Pl	2022	2,750	1,108	5	09/22/2022
	Totals: 2,750 s y 1,108 ft		, , , , ,	,	-	
-) · · · · · · ·)= · · · ·					

Note: Year shown is Program Year.

Street Rehabilitation Program - Final Pave Date Report by Neighborhood

Class Legend: 0: Residential; 1: Expressways/Freeways; 2: Arterial State & Federal Highways; 3: Principal Arterials; 4: Minor Arterials; 5: Collectors

Sunday, January 21, 2024 Page 77 of 179

Madisonville

Lane Miles in this community that have been final paved are approximately 46.5.

Ct. t	Lane whies in this community to			_		
Street	Limits	Year	Area (sy)			Final Pave Date
Hurd Av	Plainville Rd to CinclColutp Corpline	2022	1,370	469	5	09/22/2022
	Totals: 1,370 s y 469 ft					
Indian Hill Rd	Plainville Rd to Cinc Colutp Indnhl Corpline	2022	1,311	574	4	10/17/2022
	Totals: 1,311 s y 574 ft	I				
Islington Av & Whets		2018	201	0	5	10/29/2018
	Totals: 201 s y ft	T				
Jameson St	East Ledge St to Term N Of East Ledge St	2018	306	130	5	08/22/2018
	Roe St to Buckingham Pl	2020	423	251	5	08/04/2021
	Buckingham Pl to Term N Of Buckingham Pl	2020	206	147	5	08/04/2021
	Madison Rd to East Ledge St	2022	742	282	5	10/13/2022
	Totals: 1,678 s y 810 ft					
Kenmore Av	Cinc Colutp Corpline to Palmetto St	2018	352	124	5	08/27/2018
	Palmetto St to Britton Av	2018	725	251	5	08/27/2018
	Britton Av to Merwin Av	2018	635	220	5	08/27/2018
	Totals: 1,712 s y 595 ft					
Kenmore Av & Britto	to	2018	226	0	5	08/23/2018
	Totals: 226 s y ft					
Kenmore Av & Palme	to	2018	224	0	5	08/22/2018
	Totals: 224 s y ft					
Kingsley Dr	Eastwood Dr to Term Ne Of Eastwood Dr	2018	3,124	1,025	5	08/25/2018
	Term W Of Eastwood Dr to Eastwood Dr	2018	1,672	627	5	08/25/2018
	Totals: 4,795 s y 1,652 ft					
Luhn Av	Ravenna St to Whetsel Av	2022	595	291	5	10/14/2022
	Stewart Av to Ravenna St	2022	2,058	793	5	10/14/2022
	Totals: 2,653 s y 1,084 ft					
Macey Av	Term Nw Of Erie Av to Erie Av	2021	1,168	474	5	11/23/2022
	Totals: 1,168 s y 474 ft					
Madison Rd	Whetsel Av to Ward St	0	1,484	288	2	09/25/2020
	Ravenna St to Whetsel Av	0	1,326	273	2	09/25/2020
	Totals: 2,810 s y 561 ft		<i>j</i>			
-	C D. 1. 1.11.	D	г. 1	D D		NT 1 1 1 1

Note: Year shown is Program Year.

Street Rehabilitation Program - Final Pave Date Report by Neighborhood

Class Legend: 0: Residential; 1: Expressways/Freeways; 2: Arterial State & Federal Highways; 3: Principal Arterials; 4: Minor Arterials; 5: Collectors

Sunday, January 21, 2024 Page 78 of 179

Madisonville

Lane Miles in this community that have been final paved are approximately 46.5.

Street	Limits	Year	Area (sy)	Length	Class	Final Pave Date
Manuel St	Chapman St to Term E Of Chapman St	2018	764	272	5	08/22/2018
	Totals: 764 s y 272 ft					
Mathis St & Prentice	to	2018	111	0	5	08/23/2018
	Totals: 111 s y ft					
Merwin Av	Kenmore Av to Berwick Av	2018	1,933	664	5	08/22/2018
	Plainville Rd to Kenmore Av	2018	2,027	701	5	08/22/2018
	Blaney Av to Plainville Rd	2018	1,697	636	5	08/22/2018
	Marietta St to Blaney Av	2018	1,249	481	5	08/22/2018
	Term W Of Marietta St to Marietta St	2018	952	362	5	08/22/2018
	Totals: 7,858 s y 2,844 ft	_				
Merwin Av & Kenmo	to	2018	221	0	5	08/22/2018
	Totals: 221 s y ft	_				
Monning Pl	Term W Of to Whetsel Av	2022	758	262	5	09/22/2022
	Totals: 758 s y 262 ft					
Normandy Av	Bramble Av to Term N Of Bramble Av	2022	1,743	671	5	10/13/2022
	Totals: 1,743 s y 671 ft					
Oaklawn Dr	Term S Of Madison Rd to Madison Rd	2018	2,201	957	5	08/23/2018
	Totals: 2,201 s y 957 ft					
Orkney Av	Term Se Of Brookstone Dr to Brookstone Dr	2019	1,722	522	5	10/08/2019
	Totals: 1,722 s y 522 ft					
Overbrook Pl	Term S Of Duck Creek Rd to Duck Creek Rd	2022	612	295	5	10/14/2022
	Totals: 612 s y 295 ft					
Palmetto St	Berwick Av to Grove Av	2018	1,621	557	5	08/22/2018
	Kenmore Av to Berwick Av	2018	2,037	665	5	08/22/2018
	Plainville Rd to Kenmore Av	2018	1,569	544	5	08/22/2018
	Blaney Av to Plainville Rd	2020	2,069	789	5	08/04/2021
	Marietta St to Blaney Av	2020	1,399	498	5	08/04/2021
	Term W Of Marietta St to Marietta St	2020	731	356	5	08/04/2021
	Totals: 9,426 s y 3,409 ft					

Note: Year shown is Program Year.

Street Rehabilitation Program - Final Pave Date Report by Neighborhood

Class Legend: 0: Residential; 1: Expressways/Freeways; 2: Arterial State & Federal Highways; 3: Principal Arterials; 4: Minor Arterials; 5: Collectors

Sunday, January 21, 2024 Page 79 of 179

Madisonville

Lane Miles in this community that have been final paved are approximately 46.5.

Street	Limits	Year	Area (sy)	Length	Class	Final Pave Date
Palmetto St & Berwic	to	2018	223	0	5	08/22/2018
	Totals: 223 s y ft					
Peabody Av & Whetse	e to	2018	288	0	5	10/29/2018
	Totals: 288 s y ft					
Prentice St	Simpson Av to Glenshade Av	2018	724	359	5	08/23/2018
	Mathis St to Simpson Av	2018	696	358	5	08/23/2018
	Ward St to Mathis St	2018	572	294	5	08/23/2018
	Whetsel Av to Ward St	2018	586	286	5	08/23/2018
	Totals: 2,578 s y 1,297 ft					
Prentice St & Simpson	to	2018	117	0	5	08/23/2018
	Totals: 117 s y ft					
Prentice St & Ward S	t to	2018	128	0	5	08/23/2018
	Totals: 128 s y ft					
Prentice St & Whetsel	to	2017	317	0	5	11/13/2018
	Totals: 317 s y ft					
Ravenna St	Chandler St to Luhn Av	2022	1,890	887	5	09/23/2022
	Luhn Av to Cinc Colutp Corpline	2022	439	247	5	09/23/2022
	Totals: 2,330 s y 1,134 ft					
Red Bank Exwy	Duck Creek Rd to CinclColutp Corpline	0	7,592		2	10/01/2018
	Duck Creek Rd to CinclColutp Corpline	0	10,587		2	10/01/2018
	Hetzel St to Herringbone Dr	2021	2,133	396	3	11/09/2022
	Red Bank Rd to Madison Rd	2021	3,069	397	2	11/09/2022
	Madison Rd to Duck Creek Rd	2021	5,396	633	2	11/09/2022
	Brotherton Ct to Red Bank Rd	2021	1,546	242	2	11/09/2022
	Red Bank Rd to Madison Rd	2021	1,767	397	2	11/09/2022
	Red Bank Rd to Corsica Pl	2021	5,487	2,095		11/09/2022
	Corsica Pl to Hetzel St	2021	6,217	2,095		11/09/2022
	Red Bank Exwy to Red Bank Rd	2021	1,183	374	2	11/09/2022
	Herringbone Dr to Red Bank Rd	2021	1,151	374	2	11/09/2022
	Totals: 46,126 s y 7,003 ft					

Note: Year shown is Program Year.

Street Rehabilitation Program - Final Pave Date Report by Neighborhood

Class Legend: 0: Residential; 1: Expressways/Freeways; 2: Arterial State & Federal Highways; 3: Principal Arterials; 4: Minor Arterials; 5: Collectors

Sunday, January 21, 2024 Page 80 of 179

Madisonville

Lane Miles in this community that have been final paved are approximately 46.5.

Street	Limits	Year	Area (sy)	Length	Class	Final Pave Date
Red Bank Rd	Red Bank Exwy to Centennial Dr	2018	633	159	5	08/24/2018
	Term S of to Hetzel St	2022	578	348	5	09/22/2022
	Hetzel St to Medpace Wy	2022	1,384	567	5	09/22/2022
	Totals: 2,595 s y 1,074 ft					
Roe St & Whetsel Av	to	2018	405	0	5	10/29/2018
	Totals: 405 s y ft					
Sherwood Av	Arnsby Pl to Bramble Av	2022	973	300	5	09/22/2022
	Totals: 973 s y 300 ft					
Sierra St & Ward St	to	2020	197	0	5	08/04/2021
	Totals: 197 s y ft	_				
Stewart Av	Madison Rd to Chandler St	2022	3,270	1,016	4	09/21/2022
	Totals: 3,270 s y 1,016 ft					
Strathmore Dr	Duck Creek Rd to Sonoma Ct	2020	2,224	748	5	08/05/2021
	Totals: 2,224 s y 748 ft					
Tompkins Av	Vendome Pl to Roe St	2022	577	191	5	09/23/2022
	Butterfield Pl to Vendome Pl	2022	1,982	713	5	09/23/2022
	Red Bank Rd to Butterfield Pl	2022	2,558	969	5	09/23/2022
	Totals: 5,117 s y 1,873 ft	_				
Unnamed Al	Whetsel Av to Ward St	2021	146	128	7	11/02/2022
	Totals: 146 s y 128 ft	_				

Note: Year shown is Program Year.

Street Rehabilitation Program - Final Pave Date Report by Neighborhood

Class Legend: 0: Residential; 1: Expressways/Freeways; 2: Arterial State & Federal Highways; 3: Principal Arterials; 4: Minor Arterials; 5: Collectors

Sunday, January 21, 2024 Page 81 of 179

Madisonville

Lane Miles in this community that have been final paved are approximately 46.5.

Street	Limits	Year	Area (sy)	Length	Class	Final Pave Date
Ward St	Term S Of Prentice St to Prentice St	2018	1,824	608	5	08/22/2018
	Prentice St to Madison Rd	2018	677	294	5	08/22/2018
	Madison Rd to Unnamed Al	2020	390	167	5	08/04/2021
	Unnamed Al to Sierra St	2020	299	127	5	08/04/2021
	Sierra St to Unnamed Al	2020	369	156	5	08/04/2021
	Unnamed Al to Desmond St	2020	311	128	5	08/04/2021
	Desmond St to Unnamed Al	2020	390	161	5	08/04/2021
	Unnamed Al to Chandler St	2020	377	158	5	08/04/2021
	2020	1,234	493	5	08/04/2021	
	Cornish St to Dahlgren St	2020	1,152	466	5	08/04/2021
	Totals: 7,024 s y 2,758 ft					
Ward St & Desmond	to	2020	225	0	5	08/04/2021
	Totals: 225 s y ft					
Watterson St	Watterson Rd to Islington Av	2018	687	249	5	11/06/2018
	Islington Av to Bramble Av	2018	1,779	645	5	11/06/2018
	Bramble Av to Term N Of Bramble Av	2018	1,587	692	5	11/06/2018
	Totals: 4,053 s y 1,586 ft					
Watterson St & Isling	to	2018	159	0	5	11/06/2018
	Totals: 159 s y ft		·			
Weltner St	Chandler St to Alpha St	2020	1,766	687	5	08/04/2021
	Alpha St to Term N Of Alpha St	2020	91	36	5	08/04/2021
	Totals: 1,857 s y 723 ft		·			

Note: Year shown is Program Year.

Street Rehabilitation Program - Final Pave Date Report by Neighborhood

Class Legend: 0: Residential; 1: Expressways/Freeways; 2: Arterial State & Federal Highways; 3: Principal Arterials; 4: Minor Arterials; 5: Collectors

Sunday, January 21, 2024 Page 82 of 179

Madisonville

Lane Miles in this community that have been final paved are approximately 46.5.

Street	Limits	Year	Area (sy)	Length	Class	Final Pave Date
Whetsel Av	Prentice St to Madison Rd	0	1,517	283	5	09/25/2020
	Madison Rd to Sierra St	0	1,384	291	4	09/25/2020
	Term S Of Islington Av to Islington Av	2018	636	232	5	11/13/2018
	Islington Av to Bramble Av	2018	1,713	652	5	11/13/2018
	Bramble Av to Adelphi St	2018	1,619	341	5	11/13/2018
	Adelphi St to Thoburne Ln	2018	811	176	5	11/13/2018
	Thoburne Ln to Roe St	2018	3,620	773	5	11/13/2018
	Roe St to Clephane Av	2018	1,255	254	5	11/13/2018
	Clephane Av to Erie Av Erie Av to Carothers St			216	5	11/13/2018
				57	5	11/13/2018
	Carothers St to Peabody Av	2018	1,130	206	5	11/13/2018
	Peabody Av to Prentice St	2018	2,170	405	5	11/13/2018
	Prentice St to Madison Rd	2018	1,517	283	5	11/13/2018
	Clephane Av to Unnamed Al	2018	668	216	4	11/13/2018
	Unnamed Al to Erie Av	2018	419	216	4	11/13/2018
	Totals: 19,834 s y 4,601 ft					
Whetsel Av & Adelphi	to	2018	324	0	5	11/13/2018
	Totals: 324 s y ft					
Whetsel Av & Clepha	to	2018	266	0	5	11/13/2018
	Totals: 266 s y ft					
Winona Ter	Erie Av to Dalzell St	2022	504	290	5	09/23/2022
-	Dalzell St to Warrick St	2022	432	219	5	09/23/2022
	Totals: 936 s y 509 ft		,			

Major Routes

Lane Miles in this community that have been final paved are approximately 0.7.

Street	Limits	Year	Area (sy)	Length	Class	Final Pave Date
Columbia Pkwy	Columbia Eb Pkwy To Beechmont Ramp to Bridg	2019	3,249	4,651	5	09/27/2019
	Pike St to Columbia Wb Pkwy To I-471 Sb Ramp		1,075	142	2	04/21/2020
	Totals: 4,324 s y 4,793 ft					

Note: Year shown is Program Year.

Street Rehabilitation Program - Final Pave Date Report by Neighborhood

Class Legend: 0: Residential; 1: Expressways/Freeways; 2: Arterial State & Federal Highways; 3: Principal Arterials; 4: Minor Arterials; 5: Collectors

Sunday, January 21, 2024 Page 83 of 179

Millvale

Lane Miles in this community that have been final paved are approximately 4.2.

Street	Limits	Year	Area (sy)	Length	Class	Final Pave Date
Emma Pl	Beekman St to Term W Of Beekman St	2018	865	346	5	08/06/2018
	Totals: 865 s y 346 ft					
Lillie Pl	Beekman St to Term W Of Beekman St	2018	844	346	5	08/03/2018
	Totals: 844 s y 346 ft					
Millvale Ct	Beekman St to Millvale Ct	2019	3,062	745	5	09/24/2019
	Millvale Ct to Millvale Ct	2019	6,649	1,123	5	09/24/2019
	Totals: 9,712 s y 1,868 ft					
Millvale Ct & Millval	to	2019	1,172	0	5	09/24/2019
	Totals: 1,172 s y ft					
Moosewood Av	Term S Of Yonkers Av to Yonkers Av	2018	710	251	5	08/08/2018
	Yonkers Av to Bowling Green Ct	2018	3,662	1,203	5	08/08/2018
	Bowling Green Ct to Beekman St	2018	2,883	744	5	08/08/2018
	Totals: 7,255 s y 2,198 ft					
Moosewood Av & Bo	to	2018	391	0	5	08/08/2018
	Totals: 391 s y ft					
Moosewood Av & Yon	to	2018	271	0	5	08/08/2018
	Totals: 271 s y ft					
Neyer Av	Beekman St to Term W Of Beekman St	2018	1,438	618	5	08/03/2018
	Totals: 1,438 s y 618 ft					
Webman Ct	Beekman St to Term Sw Of Beekman St	2018	2,569	866	5	08/03/2018
	Totals: 2,569 s y 866 ft					

Mt. Airy

Lane Miles in this community that have been final paved are approximately 17.3.

Street	Limits			Year	Area (sy)	Length	Class	Final Pave Date
Allaire Av	Colerain Av to Vo	ogel Rd		2018	2,282	905	5	08/13/2018
	Totals:	2,282 s y	905 ft					
Bluebird Ln	Term Se Of Kirby	y Av to Kirby Av		2022	1,404	453	5	10/19/2022
	Totals:	1,404 s y	453 ft					
Bluebird Ln & Kirby	to			2018	317	0	5	08/13/2018
	Totals:	317 s y	ft					

Note: Year shown is Program Year.

Street Rehabilitation Program - Final Pave Date Report by Neighborhood

Class Legend: 0: Residential; 1: Expressways/Freeways; 2: Arterial State & Federal Highways; 3: Principal Arterials; 4: Minor Arterials; 5: Collectors

Sunday, January 21, 2024 Page 84 of 179

Mt. Airy

Lane Miles in this community that have been final paved are approximately 17.3.

G 1 1	Lane wines in this community t			_		
Street	Limits	Year	Area (sy)			Final Pave Date
Bristolhill Ct	Term Se Of Horizonvue Dr to Horizonvue Dr	2022	841	245	5	09/19/2022
	Totals: 841 s y 245 ft					
Chapelridge Dr	Mission Ln to Stone Chapel Ln	2019	1,742	588	5	10/28/2019
	Stone Chapel Ln to Raeburn Dr	2019	1,750	606	5	10/28/2019
	Term E Of Mission Ln to Mission Ln	2019	693	144	5	10/28/2019
	Totals: 4,184 s y 1,338 ft					
Chapelridge Dr & Mi	s to	2019	366	0	5	10/28/2019
	Totals: 366 s y ft					
Chapelridge Dr & Sto	to to	2019	314	0	5	10/28/2019
	Totals: 314 s y ft					
Cindy Ln	North Bend Rd to Term N Of W North Bend Rd	2018	1,583	522	5	08/11/2018
	Totals: 1,583 s y 522 ft					
Fairhill Dr	Kirby Av to Foxrun Ct	2018	1,353	567	5	08/11/2018
	Foxrun Ct to Fox Rd	2018	706	267	5	08/11/2018
	Fox Rd to Vogel Rd	2018	2,102	878	5	08/11/2018
	Totals: 4,162 s y 1,712 ft					
Flanigan Ct	Term E Of Monfort Hills Av to Monfort Hills Av	2018	1,218	401	5	08/13/2018
	Totals: 1,218 s y 401 ft					
Fox Rd	North Bend Rd to Kirby Av	2018	2,288	892	5	08/13/2018
	Kirby Av to Fairhill Dr	2018	1,434	552	5	08/13/2018
	Fairhill Dr to Gracewood Av	2018	804	310	5	08/13/2018
	Gracewood Av to Mt Airy Av	2018	625	249	5	08/13/2018
	Westonridge Dr to Term N Of	2020	182	69	5	10/27/2020
	Totals: 5,333 s y 2,072 ft					
Fox Rd & Fairhill Dr	to	2018	395	0	5	08/11/2018
	Totals: 395 s y ft					
Fox Rd & Gracewood to			255	0	5	08/13/2018
	Totals: 255 s y ft	•				
Fox Rd & Horizonvu		2020	422	0	5	10/27/2020
	Totals: 422 s y ft	•				
	· · · · · · · · · · · · · · · · · · ·					

Note: Year shown is Program Year.

Street Rehabilitation Program - Final Pave Date Report by Neighborhood

Class Legend: 0: Residential; 1: Expressways/Freeways; 2: Arterial State & Federal Highways; 3: Principal Arterials; 4: Minor Arterials; 5: Collectors

Sunday, January 21, 2024 Page 85 of 179

Mt. Airy

Lane Miles in this community that have been final paved are approximately 17.3.

Street	Limits	Year	Area (sy)			Final Pave Date
Foxrun Ct & Fairhill	to	2018	410	0	5	08/11/2018
Tontun Ct W Tuninin	Totals: 410 s y f		110	U		00/11/2010
Gracewood Av	Fox Rd to Vogel Rd	2018	2,303	871	5	08/14/2018
	Totals: 2,303 s y 871 f	t	, ,	<u> </u>		
Hearthstead Ln	Term E Of Kiplingwood Dr to Kiplingwoo	d Dr 2018	946	270	5	08/14/2018
	Totals: 946 s y 270 f	t				
Hillvista Ln & Kirby	to	2018	337	0	5	08/13/2018
•	Totals: 337 s y f	t				
Horizonvue Dr	Term Sw Of Bristolhill Ct to Bristolhill Ct	2022	721	197	5	09/19/2022
	Bristolhill Ct to Westonridge Dr	2022	1,457	533	5	09/19/2022
	Totals: 2,178 s y 730 f	<u>t </u>				
Hummingbird Ct	Songbird Dr to Term Sw Of Songbird Dr	2022	515	131	5	09/19/2022
	Totals: 515 s y 131 f	t				
Intern Ct	Willowcove Dr to Term Nw Of Willowcove	e Dr 2018	930	240	5	08/14/2018
	Totals: 930 s y 240 f	t				
Kiplingwood Dr	Term Se Of Timbercroft Ct to Timbercroft	t Ct 2018	749	202	5	08/14/2018
	Timbercroft Ct to Hearthstead Ln	2018	690	260	5	08/14/2018
	Hearthstead Ln to Kipling Av	2018	225	86	5	08/14/2018
	Totals: 1,665 s y 548 f	<u>t </u>				
Kiplingwood Dr & He	to	2018	293	0	5	08/14/2018
	Totals: 293 s y f	<u>t </u>				
Kirby Av	Fairhill Dr to Hillvista Ln	2018	174	66	5	08/13/2018
	Hillvista Ln to Bluebird Ln	2018	607	229	5	08/13/2018
	Bluebird Ln to Songbird Dr	2018	624	241	5	08/13/2018
	Songbird Dr to Fox Rd	2018	693	270	5	08/13/2018
	Fox Rd to Ruddy Ct	2018	625	252	5	08/13/2018
	Totals: 2,723 s y 1,058 f	<u>t</u>	<u>, </u>			
Kirby Av & Fairhill D	Kirby Av & Fairhill D to			0	5	08/13/2018
	Totals: 322 s y f	<u>t </u>				

Note: Year shown is Program Year.

Street Rehabilitation Program - Final Pave Date Report by Neighborhood

Class Legend: 0: Residential; 1: Expressways/Freeways; 2: Arterial State & Federal Highways; 3: Principal Arterials; 4: Minor Arterials; 5: Collectors

Sunday, January 21, 2024 Page 86 of 179

Mt. Airy

Lane Miles in this community that have been final paved are approximately 17.3.

				Year	Arca (sy)	Length	Class	Final Pave Date
Kirby Av & Fox Rd	to			2018	386	0	5	08/13/2018
	Totals:	386 s y	ft					
Kirby Av & Ruddy Ct	to			2018	303	0	5	08/11/2018
	Totals:	303 s y	ft					
Kirby Av & Songbird	to			2018	288	0	5	08/13/2018
	Totals:	288 s y	ft					
Little Flower Av	Kirby Av to Van Le	unen Dr		2018	1,149	447	5	08/13/2018
	Van Leunen Dr to H	arrywood Ct		2018	598	234	5	08/13/2018
	Harrywood Ct to W	hitewood Ln		2018	579	228	5	08/13/2018
	Whitewood Ln to Go	oldenrod Dr		2018	1,994	697	5	08/13/2018
	Goldenrod Dr to Ter	rm Nw Of Golde	enrod Dr	2018	1,198	339	5	08/13/2018
	Totals:	5,518 s y	1,945 ft					
Little Flower Av & G	to			2018	344	0	5	08/13/2018
	Totals:	344 s y	ft					
Little Flower Av & H	to			2018	258	0	5	08/13/2018
	Totals:	258 s y	ft					
Mission Ln	Term Sw Of Chapel	ridge Dr to Cha	pelridge Dr	2019	889	264	5	10/28/2019
	Term Sw Of Chapel	ridge Dr to Cha	pelridge Dr	2019	889	264	5	10/29/2019
	Totals:	1,777 s y	528 ft					
Mt Airy Av	Colerain Av to Fox	Rd		2018	309	115	5	08/14/2018
	Fox Rd to Vogel Rd			2018	2,409	926	5	08/14/2018
	Totals:	2,717 s y	1,041 ft					
Mt Airy Av & Fox Rd	to			2018	808	0	5	08/14/2018
	Totals:	808 s y	ft					
North Bend Rd	Colerain Av to Eastl	knoll Ct		2020	4,080	871	2	11/05/2020
	Totals:	4,080 s y	871 ft					
Ponderosa Dr	Term S Of Westonri	idge Dr to West	onridge Dr	2020	1,187	353	5	10/27/2020
	Westonridge Dr to N	North Bend Rd	-	2020	3,055	1,153	5	10/27/2020
_	Totals:	4,242 s y	1,506 ft					

Note: Year shown is Program Year.

Street Rehabilitation Program - Final Pave Date Report by Neighborhood

Class Legend: 0: Residential; 1: Expressways/Freeways; 2: Arterial State & Federal Highways; 3: Principal Arterials; 4: Minor Arterials; 5: Collectors

Sunday, January 21, 2024 Page 87 of 179

Mt. Airy

Lane Miles in this community that have been final paved are approximately 17.3.

Street	Limits Limits	Year	Area (sy)	_		Final Pave Date
Raeburn Dr	Term Sw Of Raeburn Dr to Raeburn Dr	2018	2,367	818	5	08/11/2018
Rucourn Di	Totals: 2,367 s y 818 ft	2010	2,501	010		00/11/2010
Raeburn Ter	Raeburn Dr to Term W Of Raeburn Dr	2018	2,473	900	5	08/11/2018
	Totals: 2,473 s y 900 ft		_,,			33,13,232
Richwill Ct	Term E Of Shadymist Ln to Shadymist Ln	2022	641	171	5	09/19/2022
	Totals: 641 s y 171 ft	-	-		-	
Robers Av	Colerain Av to Wielert Av	2022	685	262	5	09/19/2022
	Wielert Av to CinclGreetp Corpline	2022	2,059	801	5	09/19/2022
	Totals: 2,744 s y 1,063 ft					
Ruddy Ct	Term S Of Kirby Av to Kirby Av	2018	1,743	591	5	08/11/2018
_	Kirby Av to Term N Of Kirby Av	2018	900	272	5	08/11/2018
	Totals: 2,643 s y 863 ft					
Songbird Dr	Term E Of Hummingbird Ct to Hummingbird Ct	2022	1,323	402	5	09/19/2022
	Hummingbird Ct to Kirby Av	2022	904	350	5	09/19/2022
	Totals: 2,228 s y 752 ft					
Stone Chapel Ln	Chapelridge Dr to Term Sw Of Chapelridge Dr	2019	1,540	455	5	10/28/2019
	Totals: 1,540 s y 455 ft					
Timbercroft Ct	Term E Of Kiplingwood Dr to Kiplingwood Dr	2018	937	286	5	08/14/2018
	Totals: 937 s y 286 ft					
Timbercroft Ct & Kip	to	2018	470	0	5	08/14/2018
	Totals: 470 s y ft					
Van Leunen Dr	North Bend Rd to Little Flower Av	2022	2,689	1,053	5	09/19/2022
	Totals: 2,689 s y 1,053 ft					
Van Leunen Dr & Litt	to	2018	280	0	5	08/13/2018
	Totals: 280 s y ft					
W North Bend Rd &	to	2020	503	0	3	11/05/2020
	Totals: 503 s y ft					
West Fork Rd	Colerain Av to Hays Av	2021	2,360	578	2	08/03/2022
	Hays Av to Todd Av	2021	12,525	3,416	2	08/03/2022
	Totals: 14,885 s y 3,994 ft					

Note: Year shown is Program Year.

Street Rehabilitation Program - Final Pave Date Report by Neighborhood

Class Legend: 0: Residential; 1: Expressways/Freeways; 2: Arterial State & Federal Highways; 3: Principal Arterials; 4: Minor Arterials; 5: Collectors

Sunday, January 21, 2024 Page 88 of 179

Mt. Airy

Lane Miles in this community that have been final paved are approximately 17.3.

	Eane whies in this community to	1000 1100 / 0	20011 111101	Purtu uz		
Street	Limits	Year	Area (sy)	Length	Class	Final Pave Date
Westonridge Dr	Ponderosa Dr to Horizonvue Dr	2020	2,053	759	5	10/27/2020
	Horizonvue Dr to Term Sw Of Fox Rd	2020	3,118	1,074	5	10/27/2020
	Totals: 5,171 s y 1,833 ft					
Westonridge Dr & Po	to	2020	318	0	5	10/27/2020
	Totals: 318 s y ft					
Whitewood Ln & Littl	to	2018	375	0	5	08/13/2018
	Totals: 375 s y ft					
Wielert Av	Term S Of Robers Av to Robers Av	2018	633	195	5	08/13/2018
	Robers Av to Term Nw Of Robers Av	2018	1,424	487	5	08/13/2018
	Totals: 2,058 s y 682 ft					
Willowcove Dr	Intern Ct to Term S Of Intern Ct	2018	711	155	5	08/14/2018
	Kipling Av to Intern Ct	2018	1,856	619	5	08/14/2018
	Totals: 2,567 s y 774 ft					
Willowcove Dr & Inte	to	2018	292	0	5	08/14/2018
	Totals: 292 s y ft					

Mt. Auburn

Lane Miles in this community that have been final paved are approximately 9.7.

Street	Limits		Year	Area (sy)	Length	Class	Final Pave Date
Alma St	Term S Of Sycamo	Term S Of Sycamore St to Sycamore St		388	327	5	07/06/2018
	Totals:	388 s y 327 ft	_				

Note: Year shown is Program Year.

Street Rehabilitation Program - Final Pave Date Report by Neighborhood

Class Legend: 0: Residential; 1: Expressways/Freeways; 2: Arterial State & Federal Highways; 3: Principal Arterials; 4: Minor Arterials; 5: Collectors

Sunday, January 21, 2024 Page 89 of 179

Mt. Auburn

Lane Miles in this community that have been final paved are approximately 9.7.

Street	Limits	Year	Area (sy)	Length	Class	Final Pave Dat
Auburn Av	Gilman Av to Albion Pl	0	401	102	2	06/19/2020
	Albion Pl to Mcgregor Av	0	744	191	2	06/19/2020
	Mcgregor Av to Wellington Pl	0	1,396	355	2	06/19/2020
	Wellington Pl to Mccormick Pl	0	345	83	2	06/19/2020
	Mccormick Pl to Hollister St	0	873	226	2	06/19/2020
	Hollister St to Kinsey Av	0	445	113	2	06/19/2020
	Kinsey Av to Mcmillan St	0	1,551	387	2	06/19/2020
	Sycamore St to Estelle St	2022	526	136	2	11/05/2022
	Bodmann Av to Huntington Pl	2022	786	205	2	11/05/2022
	Huntington Pl to Southern Av	2022	622	158	2	11/05/2022
	Southern Av to Earnshaw Av	2022	681	169	2	11/05/2022
	Earnshaw Av to Gilman Av	2022	1,497	317	2	11/05/2022
	Totals: 9,865 s y 2,442 ft					
Auburn Av & Huntin	to	2018	364	0	3	10/03/2018
	Totals: 364 s y ft					
Auburn Av & Sycamo	to	2018	807	0	5	10/05/2018
-	Totals: 807 s y ft					
Audrey Ter	Estelle St to Malvern Pl	2018	180			10/03/2018
<u> </u>	Totals: 180 s y ft					
Channing St	Elijah Al to Highland Av	2018	308	97	5	10/03/2018
	Young St to Elijah Al	2018	1,867	611	5	10/03/2018
	Totals: 2,174 s y 708 ft			,		
Dorsey St	Main St to Sycamore St	2018	1,201	386	5	10/03/2018
	Term Nw Of Dorsey St Split to Main St	2018	1,577	808	5	10/03/2018
	Totals: 2,778 s y 1,194 ft					
Eleanor Pl	Dorchester Av to Malvern Pl	2019	631	199	5	09/26/2019
	Malvern Pl to Gage St	2019	230	70	5	09/26/2019
	Gage St to Huntington Pl	2019	434	134	5	09/26/2019
	Totals: 1,295 s y 403 ft					

Note: Year shown is Program Year.

Street Rehabilitation Program - Final Pave Date Report by Neighborhood

Class Legend: 0: Residential; 1: Expressways/Freeways; 2: Arterial State & Federal Highways; 3: Principal Arterials; 4: Minor Arterials; 5: Collectors

Sunday, January 21, 2024 Page 90 of 179

Mt. Auburn

Lane Miles in this community that have been final paved are approximately 9.7.

Street	Limits	Year	Area (sy)	Length	Class	Final Pave Date
Estelle St	Audrey Ter to Auburn Av	2018	560	379	5	10/03/2018
	Totals: 560 s y 379 ft					
Huntington Pl	Audrey Ter to Auburn Av	2018	1,204	371	5	10/03/2018
	Eleanor Pl to Audrey Ter	2018	1,162	364	5	10/03/2018
	Totals: 2,366 s y 735 ft					
Justis St	Rice St to Term E Of Rice St	2018	1,216	447	5	10/03/2018
	Totals: 1,216 s y 447 ft					
Lang St	Mulberry St to Seitz St	2019	324	90	5	05/23/2019
	Totals: 324 s y 90 ft					
Liberty Hill	Hiram St to City Steps	2020	750	175	4	11/07/2020
	Decker Al to Hiram St	2020	1,074	256	4	11/07/2020
	Young St to Decker Al	2020	895	209	4	11/07/2020
	Catlin Al to Cumber St	2020	410	89	4	11/07/2020
	Broadway to Catlin Al	2020	647	198	4	11/07/2020
	Bunker Al to Broadway	2020	231			11/07/2020
	Cumber St to Liberty Hill	2020	555	253		11/07/2020
	Liberty Hill to Young St	2020	854		4	11/07/2020
	Totals: 5,416 s y 1,180 ft					
Liberty Hill & Broad	to	2020	159	0	5	11/07/2020
	Totals: 159 s y ft					
Liberty Hill & Cumbe	to	2020	246	0	5	11/07/2020
	Totals: 246 s y ft					
Liberty Hill & Young	to	2020	229	0	5	11/07/2020
	Totals: 229 s y ft					
Loth St	Mulberry St to St Joe St	2019	1,781	655	5	09/21/2019
	St Joe St to Thill St	2019	3,382	1,075	5	09/21/2019
	Totals: 5,162 s y 1,730 ft					
Loth St & St Joe St	to	2019	131	0	5	09/21/2019
	Totals: 131 s y ft	_				

Note: Year shown is Program Year.

Street Rehabilitation Program - Final Pave Date Report by Neighborhood

Class Legend: 0: Residential; 1: Expressways/Freeways; 2: Arterial State & Federal Highways; 3: Principal Arterials; 4: Minor Arterials; 5: Collectors

Sunday, January 21, 2024 Page 91 of 179

Mt. Auburn

Lane Miles in this community that have been final paved are approximately 9.7.

	Lane wines in this community			_		
Street	Limits	Year	Area (sy)		Class	Final Pave Dat
Malvern Pl	Eleanor Pl to Audrey Ter	2018	1,060	358	5	10/03/2018
	Totals: 1,060 s y 358 ft					
Malvern Pl & Eleanor	to	2019	187	0	5	09/26/2019
	Totals: 187 s y ft					
Rice St	Mulberry St to Winkler St	2019	2,007	751	5	09/21/2019
	Winkler St to Walsh Al	2019	291	109	5	09/21/2019
	Walsh Al to Gage St	2019	250	93	5	09/21/2019
	Gage St to Justis St	2019	728	357	5	09/21/2019
	Justis St to Valencia St	2019	517	205	5	09/21/2019
	Valencia St to Thill St	2019	870	349	5	09/21/2019
	Mulberry St to St Joe Al	2019	1,862	751	5	09/21/2019
	St Joe Al to Winkler St	2019	229	751	5	09/21/2019
	Totals: 6,753 s y 3,366 ft					_
Rice St & Gage St	to	2019	172	0	5	09/21/2019
	Totals: 172 s y ft					
Rice St & Justis St	to	2019	186	0	5	09/21/2019
-	Totals: 186 s y ft					
St Joe St	East Al to Loth St	2019	178	99	5	09/23/2019
	Vine St to East Al	2019	250	138	5	09/23/2019
	Totals: 428 s y 237 ft	•		,		
Sycamore St	Liberty St to Milton St	2018	1,161	271	3	10/05/2018
•	Milton St to Boal St	2018	339	77	3	10/05/2018
	Boal St to Mulberry St	2018	1,548	349	3	10/05/2018
	Mulberry St to Seitz St	2018	591	132	3	10/05/2018
	Seitz St to Goethe St	2018	533	120	3	10/05/2018
	Goethe St to Dorsey St	2018	529	120	3	10/05/2018
	Dorsey St to Alma St	2018	2,550	555	3	10/05/2018
	Walker St to Auburn Av	2018	352	65	3	10/05/2018
	Alma St to Walker St	2018	660	122	3	10/05/2018
	Totals: 8,264 s y 1,811 ft	•		'		

Note: Year shown is Program Year.

Street Rehabilitation Program - Final Pave Date Report by Neighborhood

Class Legend: 0: Residential; 1: Expressways/Freeways; 2: Arterial State & Federal Highways; 3: Principal Arterials; 4: Minor Arterials; 5: Collectors

Sunday, January 21, 2024 Page 92 of 179

Mt. Auburn

Lane Miles in this community that have been final paved are approximately 9.7.

Street	Limits			Year	Area (sy)	_		Final Pave Date
Sycamore St & Boal S	1			2018	217	0	3	10/05/2018
Sycamore St & Dour S	Totals:	217 s y	ft	2010	217	•		10/05/2010
Sycamore St & Dorse				2018	250	0	3	10/05/2018
V	Totals:	250 s y	ft			· ·		
Sycamore St & Goeth	to	•		2018	278	0	3	10/05/2018
	Totals:	278 s y	ft					
Sycamore St & Milton	to	-		2018	299	0	3	10/05/2018
	Totals:	299 s y	ft					
Sycamore St & Mulbe	to	-		2018	315	0	3	10/05/2018
	Totals:	315 s y	ft					
Sycamore St & Schille	to			2018	200	0	3	10/05/2018
	Totals:	200 s y	ft					
Sycamore St & Seitz S	to			2018	250	0	3	10/05/2018
	Totals:	250 s y	ft					
Sycamore St & Walke	to			2018	231	0	3	10/05/2018
	Totals:	231 s y	ft					
Thill St	Loth St to Rice St			2019	225	91	5	09/23/2019
	East Al to Loth St			2019	240	91	5	09/23/2019
	Vine St to East Al			2019	248	97	5	09/23/2019
	Totals:	713 s y	279 ft					
Thill St & Loth St	to			2019	184	0	5	09/23/2019
	Totals:	184 s y	ft					
Thill St & Rice St	to			2019	94	0	5	09/23/2019
	Totals:	94 s y	ft					
Valencia St & Rice St	to			2019	120	0	5	09/21/2019
	Totals:	120 s y	ft		<u>. </u>			
Walker St	Term S Of Sycamor	e St to Sycam	ore St	2018	2,793	1,079	5	10/02/2018
	Totals:	2,793 s y	1,079 ft					

Note: Year shown is Program Year.

Street Rehabilitation Program - Final Pave Date Report by Neighborhood

Class Legend: 0: Residential; 1: Expressways/Freeways; 2: Arterial State & Federal Highways; 3: Principal Arterials; 4: Minor Arterials; 5: Collectors

Sunday, January 21, 2024 Page 93 of 179

	Lane whies counted from 1/1/2010 to 12/51/2025 are approximately 020.2.
Mt. Auburn	Lane Miles in this community that have been final paved are approximately 9.7.

Street	Limits			Year	Area (sy)	Length	Class	Final Pave Date
Winkler St & Rice St	to			2019	130	0	5	09/21/2019
	Totals:	130 s v	ft					

Mt. Lookout

Lane Miles in this community that have been final paved are approximately 9.1.

Totals: 128 s y ft	02/2019 02/2018 02/2018 02/2018 02/2018 02/2018
Arnold St	02/2018 02/2018 02/2018
Cliff Laine Dr to Healey Ct 2018 160 63 5 08 Richwood Av to Cliff Laine Dr 2018 135 57 5 08 Hayward Av to Richwood Av 2018 1,163 572 5 08 Totals:	02/2018 02/2018 02/2018
Richwood Av to Cliff Laine Dr 2018 135 57 5 08	02/2018 02/2018
Hayward Av to Richwood Av 2018 1,163 572 5 08 Totals: 1,779 s y 844 ft	02/2018
Totals: 1,779 s y 844 ft Arnold St & Cliff Lai to 2018 233 0 5 08 Totals: 233 s y ft Arnold St & Hayward to 2018 150 0 5 08 Totals: 150 s y ft Arnold St & Healey C to 2018 46 0 5 08 Totals: 46 s y ft Arnold St & LeBlond to 2019 219 0 5 10 Totals: 219 s y ft Arnold St & Richwoo to 2018 218 0 5 08 Totals: 218 s y ft Beverly Hill Dr Le Blond Av to Salisbury Dr 2019 2,167 1,029 5 10	
Arnold St & Cliff Lai to 2018 233 0 5 08	02/2018
Totals:	02/2018
Arnold St & Hayward to 2018 150 o 5 08 Totals: 150 s y ft Arnold St & Healey C to 2018 46 s y ft Arnold St & LeBlond to 2019 219 0 5 10 Arnold St & Richwoo to 2018 218 0 5 0 Arnold St & Richwoo to 2018 218 0 5 0 8 Totals: 218 s y ft Beverly Hill Dr Le Blond Av to Salisbury Dr 2019 2,167 1,029 5 10	
Totals: 150 s y ft	
Arnold St & Healey C to 2018 46 0 5 08 Totals: 46 s y ft Arnold St & LeBlond to 2019 219 0 5 10 Arnold St & Richwoo to 2018 218 0 5 08 Totals: 218 s y ft Beverly Hill Dr Le Blond Av to Salisbury Dr 2019 2,167 1,029 5 10	03/2018
Totals: 46 s y ft Arnold St & LeBlond to	·
Arnold St & LeBlond to 2019 219 0 5 10 Totals: 219 s y ft Arnold St & Richwoo to 2018 218 0 5 08 Totals: 218 s y ft Beverly Hill Dr Le Blond Av to Salisbury Dr 2019 2,167 1,029 5 10	02/2018
Totals: 219 s y ft Arnold St & Richwoo to 2018 218 0 5 08 Totals: 218 s y ft Beverly Hill Dr Le Blond Av to Salisbury Dr 2019 2,167 1,029 5 10	
Arnold St & Richwoo to 2018 218 0 5 08 Totals: 218 s y ft Beverly Hill Dr Le Blond Av to Salisbury Dr 2019 2,167 1,029 5 10	03/2019
Totals: 218 s y ft Beverly Hill Dr Le Blond Av to Salisbury Dr 2019 2,167 1,029 5 10	
Beverly Hill Dr Le Blond Av to Salisbury Dr 2019 2,167 1,029 5 10	02/2018
	03/2019
Salisbury Dr to Herschel Av 2019 1,040 299 5 10	03/2019
Totals: 3,207 s y 1,328 ft	
Bouton St & Russell A to 2018 136 0 5 08	02/2018
Totals: 136 s y ft	
Devonshire Dr Wakefield Dr to Term Ne Of Wakefield Dr 2019 1,749 633 5 10	
Totals: 1,749 s y 633 ft	04/2019

Note: Year shown is Program Year.

Street Rehabilitation Program - Final Pave Date Report by Neighborhood

Class Legend: 0: Residential; 1: Expressways/Freeways; 2: Arterial State & Federal Highways; 3: Principal Arterials; 4: Minor Arterials; 5: Collectors

Sunday, January 21, 2024 Page 94 of 179

Mt. Lookout

Lane Miles in this community that have been final paved are approximately 9.1.

Street	Limits		Ţ	Year	Area (sy)	Length	Class	Final Pave Date
Glenshire Av	Earlscourt View to	Tweed Av		2018	1,138	443	5	08/08/2018
	Totals:	1,138 s y	443 ft					
Grand Beech Ln & Gr	to			2018	302	0	5	08/04/2018
	Totals:	302 s y	ft					
Grandin Rd	Grand Beech Ln to	Term Se Of G	rand Beech Ln	2018	632	265	5	08/04/2018
	Tuscany Pl to Gran	d Beech Ln		2018	1,093	516	5	08/04/2018
	Totals:	1,726 s y	781 ft					
Grandin Rd & Tuscul	to			2018	634	0	5	08/04/2018
	Totals:	634 s y	ft					
Hardisty Av	Jerry Ln to Hersche	el Av		2019	406	159	5	10/02/2019
	Delta Av to Jerry L	n		2019	3,080	1,202	5	10/02/2019
	Totals:	3,486 s y	1,361 ft					
Hardisty Av & Jerry	to			2019	212	0	5	10/02/2019
	Totals:	212 s y	ft					
Hayward Av	Arnold St to Princip	oio Av		2018	3,307	1,284	5	08/03/2018
	Totals:	3,307 s y	1,284 ft					
Healey Ct	Arnold St to Term	Ne Of Arnold	St	2018	223	199	5	08/02/2018
	Totals:	223 s y	199 ft					
Herlin Pl	Term Sw Of Looko	ut Dr to Look	out Dr	2018	1,518	640	5	08/03/2018
	Totals:	1,518 s y	640 ft					
Herlin Pl & Lookout	to			2018	405	0	5	08/03/2018
	Totals:	405 s y	ft					
Herschel Av & Hardis	to			2019	1,315	0	4	10/04/2019
	Totals:	1,315 s y	ft					
Jerry Ln	Term S Of Hardisty	Av to Hardis	ty Av	2018	559	247	5	08/03/2018
	Totals:	559 s y	247 ft		·			

Note: Year shown is Program Year.

Street Rehabilitation Program - Final Pave Date Report by Neighborhood

Class Legend: 0: Residential; 1: Expressways/Freeways; 2: Arterial State & Federal Highways; 3: Principal Arterials; 4: Minor Arterials; 5: Collectors

Sunday, January 21, 2024 Page 95 of 179

Mt. Lookout

Lane Miles in this community that have been final paved are approximately 9.1.

	Lane wines in this	community					
Street	Limits		Year	Area (sy)	Length	Class	Final Pave Date
Le Blond Av	Moyer Pl to Heekin Av		2019	101	50	5	10/03/2019
	Arnold St to Moyer Pl		2019	322	151	5	10/03/2019
	Richwood Av to Arnold St		2019	302	149	5	10/03/2019
	Beverly Hill Dr to Richwood Av		2019	1,071	514	5	10/03/2019
	Totals: 1,795 s y	864 ft	_				
LeBlond Av & Moyer	to		2019	122	0	5	10/03/2019
	Totals: 122 s y	ft					
LeBlond Av & Richw	to		2019	323	0	5	10/03/2019
	Totals: 323 s y	ft	_				
Leonard St	Heekin Av to Russell Av		2019	1,129	349	5	10/02/2019
	Russell Av to Archer Av		2019	946	295	5	10/02/2019
	Totals: 2,075 s y	644 ft	_				
Lookout Cir	Lookout Ln to Vandyke Dr		2018	1,663	519	5	08/03/2018
	Totals: 1,663 s y	519 ft					
Lookout Dr	Herlin Pl to Herschel Av		2018	361	161	5	08/03/2018
	Vandyke Dr to Herlin Pl		2018	1,766	792	5	08/03/2018
	Totals: 2,127 s y	953 ft					_
Mannington Av	Earlscourt View to Tweed Av		2018	1,970	771	5	08/08/2018
	Totals: 1,970 s y	771 ft					
Mannington Av & Va	to		2018	67	0	5	08/06/2018
	Totals: 67 s y	ft					
Mowbray Ln	Van Dyke Av to Term Se Of Van D	yke Av	2018	1,184	384	5	08/06/2018
	Totals: 1,184 s y	384 ft					
Mowbray Ln & Van	to		2018	285	0	5	08/06/2018
V	Totals: 285 s y	ft					
Moyer Pl	Le Blond Av to Term Se Of Le Blon		2019	513	361	5	10/03/2019
	Totals: 513 s v	361 ft	1			-	
Nancy Ln	Nash Av to Term N Of Nash Av		2019	792	285	5	10/04/2019
	Totals: 792 s y	285 ft		.,,_	230		10,0 ,, 2015
			-				

Note: Year shown is Program Year.

Street Rehabilitation Program - Final Pave Date Report by Neighborhood

Class Legend: 0: Residential; 1: Expressways/Freeways; 2: Arterial State & Federal Highways; 3: Principal Arterials; 4: Minor Arterials; 5: Collectors

Sunday, January 21, 2024 Page 96 of 179

Mt. Lookout

Lane Miles in this community that have been final paved are approximately 9.1.

Street	Limits	Year	Area (sy)	Length	Class	Final Pave Date
Omar Pl	Lambert Pl to Glengyle Av	2018	507	195	5	08/06/2018
	Totals: 507 s y 195 ft					
Omar Pl & Lambert P	to	2018	363	0	5	08/06/2018
	Totals: 363 s y ft					
Richwood Av	Sheffield Av to Le Blond Av	2018	1,673	755	5	08/03/2018
	Le Blond Av to Arnold St	2018	551	287	5	08/03/2018
	Totals: 2,223 s y 1,042 ft	_				
Richwood Av & Rich	to	2018	330	0	5	08/02/2018
	Totals: 330 s y ft					
Richwood Cir	Term S Of Sheffield Av to Richwood Av	2018	1,464	533	5	08/02/2018
	Totals: 1,464 s y 533 ft					
Royal Pl	Term W Of Herschel Av to Herschel Av	2018	1,144	508	5	08/03/2018
	Totals: 1,144 s y 508 ft					
Russell Av & Leonard	to	2019	256	0	5	10/02/2019
	Totals: 256 s y ft					
Salisbury Dr	Linwood Av to Term N Of	2018	1,303	611	5	08/06/2018
	Totals: 1,303 s y 611 ft					
Shattuc Av	Archer Av to Term E Of Archer Av	2019	1,522	839	5	10/02/2019
	Heekin Av to Archer Av	2019	507	329	5	10/02/2019
	Totals: 2,029 s y 1,168 ft					
Sheffield Av	Linwood Av to Richwood Av	2018	984	594	5	08/02/2018
	Totals: 984 s y 594 ft					
Tuscany Pl & Tusculu	I -	2018	261	0	5	08/04/2018
•	Totals: 261 s y ft					
Tusculum Av & Viney	I -	2018	297	0	5	08/04/2018
	Totals: 297 s y ft		1	'		
Van Dyke Av	Mannington Av to Nash Av	2018	174	102	5	08/06/2018
	Nash Av to Mowbray Ln	2018	1,080	349	5	08/06/2018
	Mowbray Ln to Linwood Av	2018	746	240	5	08/06/2018
L	Totals: 2,000 s y 691 ft			- 1		

Note: Year shown is Program Year.

Street Rehabilitation Program - Final Pave Date Report by Neighborhood

Class Legend: 0: Residential; 1: Expressways/Freeways; 2: Arterial State & Federal Highways; 3: Principal Arterials; 4: Minor Arterials; 5: Collectors

Sunday, January 21, 2024 Page 97 of 179

Mt. Lookout

Lane Miles in this community that have been final paved are approximately 9.1.

	Dun	e mines in tim	3 communic	tilut llu v	C DCCII IIII	ui pu i cu u	n c upp	TOXIIIIately 7.1
Street	Limits			Year	Area (sy)	Length	Class	Final Pave Date
Van Dyke Av & Vand	to			2018	230	0	5	08/06/2018
	Totals:	230 s y	ft					
Van Dyke Dr & Looko	to			2018	297	0	5	08/03/2018
	Totals:	297 s y	ft					
Vineyard Bluff Ln &	to			2018	88	0	5	08/04/2018
	Totals:	88 s y	ft					_
Wakefield Dr	Springhill Ln to I	Devonshire Dr		2018	1,003	384	5	08/06/2018
	Devonshire Dr to	Tweed Av		2018	1,872	709	5	08/06/2018
	Totals:	2,876 s y	1,093 ft					
Wakefield Dr & Devo	to			2018	170	0	5	08/06/2018
	Totals:	170 s y	ft					
Windisch Av	Term W Of Tann	ehill Ln to Tann	ehill Ln	2018	1,080	614	5	08/03/2018
	Totals:	1,080 s y	614 ft					_

Mt. Washington

Lane Miles in this community that have been final paved are approximately 13.2.

Street	Limits			Year	Area (sy)	Length	Class	Final Pave Date
Adena Trl	Eaglesridge Ln to Waysid	le Av		2019	263	90	5	11/01/2019
	Term Nw Of Eaglesridge	Ln to Ea	glesridge Ln	2019	4,719	1,568	5	11/01/2019
	Totals: 4,	982 s y	1,658 ft					
Adena Trl & Eaglerid	to			2019	820	0	5	11/01/2019
	Totals:	820 s y	ft					
Antoinette Av	Sherman Av to Glade Av			2018	1,700	649	5	06/05/2018
	Totals: 1,	700 s y	649 ft	,		•		
Aspenknoll Ct	Eaglesridge Ln to Term N	Ne Of Eag	glesridge Ln	2019	328	134	5	10/30/2019
	Totals:	328 s y	134 ft					
Aspenknoll Ct & Eagl	to			2019	184	0	5	10/28/2019
	Totals:	184 s y	ft					
Autumnhill Ct	Spindlewick Ln to Term	N Of Spir	ndlewick Ln	2019	741	182	5	10/01/2019
	Totals:	741 s y	182 ft					

Note: Year shown is Program Year.

Street Rehabilitation Program - Final Pave Date Report by Neighborhood

Class Legend: 0: Residential; 1: Expressways/Freeways; 2: Arterial State & Federal Highways; 3: Principal Arterials; 4: Minor Arterials; 5: Collectors

Sunday, January 21, 2024 Page 98 of 179

Mt. Washington

Lane Miles in this community that have been final paved are approximately 13.2.

Street	Limits			Year	Area (sy)	Length	Class	Final Pave Date
Autumnhill Ct & Spin	to			2019	338	0	5	10/02/2019
_	Totals:	338 s y	ft					
Beechcrest Pl	Beechmont Av to To	erm E Of Beecl	hmont Av	2020	1,813	695	5	09/15/2020
	Totals:	1,813 s y	695 ft					
Berkshire Club Dr	Andetp Cinc Corpli	ne to Spindlew	ick Ln	2019	631	208	5	10/02/2019
	Spindlewick Ln to (Conlan Ct		2019	217	72	5	10/02/2019
	Conlan Ct to Lyceur	m Ct		2019	635	212	5	10/02/2019
	Lyceum Ct to Lyceu	ım Ct		2019	678	228	5	10/02/2019
	Totals:	2,161 s y	720 ft					
Berkshire Club Dr &	to			2019	111	0	5	10/02/2019
	Totals:	111 s y	ft					
Berkshire Club Dr &	to			2019	129	0	5	10/02/2019
	to			2019	198	0	5	10/02/2019
	Totals:	327 s y	ft					
Berkshire Club Dr &	to			2019	276	0	5	10/02/2019
	Totals:	276 s y	ft					
Beth Ln	Heis Ter to Term N	w Of Heis Ter		2018	1,458	488	5	06/05/2018
	Totals:	1,458 s y	488 ft					
Birchknoll Ct	Term Nw Of Eagles	ridge Ln to Ea	glesridge Ln	2019	167	60	5	10/28/2019
	Totals:	167 s y	60 ft					
Birchknoll Ct & Eagle	to			2019	214	0	5	10/28/2019
	Totals:	214 s y	ft					
Bonnie Dr	Mendova Ln to Way	yward Winds I	Or	2018	3,784	1,411	5	06/06/2018
	Wayward Winds Di	to Term W O	f Wayward Wi	2018	447	95	5	06/06/2018
	Totals:	4,231 s y	1,506 ft			,		
Bonnie Dr & Waywar	to			2018	273	0	5	06/06/2018
	Totals:	273 s y	ft					

Note: Year shown is Program Year.

Street Rehabilitation Program - Final Pave Date Report by Neighborhood

Class Legend: 0: Residential; 1: Expressways/Freeways; 2: Arterial State & Federal Highways; 3: Principal Arterials; 4: Minor Arterials; 5: Collectors

Sunday, January 21, 2024 Page 99 of 179

Mt. Washington

Lane Miles in this community that have been final paved are approximately 13.2.

	•			_		•
Street	Limits	Year	Area (sy)	Length	Class	Final Pave Date
Campus Ln	Eppert Walk to Beechmont Av	2018	504	129	4	06/06/2018
	Oxford Av to Eppert Walk	2018	554	144	4	06/06/2018
	Rebold Ln to Oxford Av	2018	541	137	4	06/06/2018
	Sutton Av to Rebold Ln	2018	494	125	4	06/06/2018
	Totals: 2,093 s y 535 ft					
Campus Ln & Eppert	to	2018	181	0	5	06/06/2018
	Totals: 181 s y ft					
Campus Ln & Oxford	to	2018	323	0	5	06/06/2018
	Totals: 323 s y ft					
Campus Ln & Rebold	to	2018	157	0	5	06/06/2018
	Totals: 157 s y ft					
Claudia Ct	Term S Of Raytee Ter to Raytee Ter	2018	1,879	646	5	06/05/2018
	Totals: 1,879 s y 646 ft					
Coffey St	Kenlee Dr to Rainbow Ln	2021	812	353	5	11/29/2022
	Sussex Av to Kenlee Dr	2021	585	284	5	11/29/2022
	Suffolk St to Sussex Av	2021	887	547	5	11/29/2022
	Totals: 2,283 s y 1,184 ft					
Colter Av	Term Of Public to Sutton Av	2018	942	603		06/05/2018
	Totals: 942 s y 603 ft					
Cristway Ct	Wayside Ct to Term Nw Of Wayside Ct	2018	1,093	337	5	06/04/2018
	Totals: 1,093 s y 337 ft					
Eagleridge Ln & Eagl	to	2019	265	0	5	10/28/2019
	Totals: 265 s y ft					
Eagleridge Ln & Eagl	to	2019	296	0	5	10/28/2019
	Totals: 296 s y ft	•				
-						

Note: Year shown is Program Year.

Street Rehabilitation Program - Final Pave Date Report by Neighborhood

Class Legend: 0: Residential; 1: Expressways/Freeways; 2: Arterial State & Federal Highways; 3: Principal Arterials; 4: Minor Arterials; 5: Collectors

Sunday, January 21, 2024 Page 100 of 179

Mt. Washington

Lane Miles in this community that have been final paved are approximately 13.2.

Street	Limits	Year	Area (sy)	Length	Class	Final Pave Dat
Eaglesridge Ln	Adena Trl to Birchknoll Ct	2019	382	194	5	10/28/2019
	Birchknoll Ct to Aspenknoll Ct	2019	567	195	5	10/28/2019
	Aspenknoll Ct to Eaglesview Ct	2019	835	285	5	10/28/2019
	Eaglesview Ct to Eagleswatch Ct	2019	613	197	5	10/28/2019
	Eagleswatch Ct to Term Nw Of Eagleswatch Ct	2019	2,455	714	5	10/28/2019
	Totals: 4,852 s y 1,585 ft					
Eaglesview Ct	Eaglesridge Ln to Term Ne Of Eaglesridge Ln	2019	564	238	5	10/28/2019
	Totals: 564 s y 238 ft					
Eagleswatch Ct	Eaglesridge Ln to Term E Of Eaglesridge Ln	2019	2,273	670	5	10/28/2019
	Totals: 2,273 s y 670 ft					
Elstun Rd	Spindlehill Dr to Andetp Cinc Corpline	2021	165	67	5	11/22/2022
	Reserve Cir to Spindlehill Dr	2021	336	108	5	11/22/2022
	Cinc Andetp Corpline to Reserve Cir	2021	464	108	5	11/22/2022
	Cinc Andetp Corpline to Cinc Andetp Corpline	2021	1,256	108	5	11/22/2022
	Cinc Andetp Corpline to Cinc Andetp Corpline	2021	1,542	108	5	11/22/2022
	Totals: 3,763 s y 499 ft					
Elstun Rd & Spindlehi	to	2021	319	0	5	11/22/2022
	Totals: 319 s y ft					
Hokel Ln	Term W Of Wayward Winds Dr to Wayward Wi	2018	342	126	5	06/06/2018
	Totals: 342 s y 126 ft					
Hokel Ln & Wayward	to	2018	271	0	5	06/06/2018
-	Totals: 271 s y ft					
Lockard Av	Winchester Av to Sutton Av	2018	371	267	5	06/13/2018
	Stanhill Ct to Winchester Av	2018	451	364	5	06/13/2018
	Parnell Av to Stanhill Ct	2018	159	104	5	06/13/2018
	Longbourne St to Parnell Av	2018	326	221	5	06/13/2018
	Bloomingdale Av to Longbourne St	2018	200	172	5	06/13/2018
	Totals: 1,507 s y 1,128 ft					

Note: Year shown is Program Year.

Street Rehabilitation Program - Final Pave Date Report by Neighborhood

Class Legend: 0: Residential; 1: Expressways/Freeways; 2: Arterial State & Federal Highways; 3: Principal Arterials; 4: Minor Arterials; 5: Collectors

Sunday, January 21, 2024 Page 101 of 179

Mt. Washington

Lane Miles in this community that have been final paved are approximately 13.2.

Street	Limits	Year	Area (sy)	Length	Class	Final Pave Date
Lockard Av & Longb	to	2018	161	0	5	06/13/2018
	to	2018	151	0	5	06/13/2018
	Totals: 312 s y ft					
Lockard Av & Parnell	to	2018	98	0	5	06/13/2018
	Totals: 98 s y ft					
Lockard Av & Stanhil	to	2018	113	0	5	06/13/2018
	Totals: 113 s y ft					
Lockard Av & Winch	to	2018	134	0	5	06/13/2018
	Totals: 134 s y ft					
Moonkist Ct	Term E Of Wayside Ct to Wayside Ct	2018	733	207	5	06/04/2018
	Wayside Ct to Term Nw Of Wayside Ct	2018	1,397	455	5	06/04/2018
	Totals: 2,130 s y 662 ft					
Old Timber Pl	Trailwood Dr to Term Se Of Trailwood Dr	2019	1,297	365	5	10/01/2019
	Totals: 1,297 s y 365 ft					
Old Timber Pl & Spin	to	2019	469	0	5	10/01/2019
	Totals: 469 s y ft					
Plaza Av	Oxford Av to Beechmont Av	2018	280	214	5	04/19/2018
	Totals: 280 s y 214 ft					
Putnam Rd	Salem Rd to Salem Hills Ln	2018	1,020	408	5	08/03/2018
	Totals: 1,020 s y 408 ft					
Putnam Rd & Salem	to	2018	273	0	5	08/03/2018
	Totals: 273 s y ft					
Salem Hills Ln	Term W Of Putnam Rd to Putnam Rd	2018	3,521	1,342	5	08/03/2018
	Totals: 3,521 s y 1,342 ft					
Salem Rd	AndetplCinc Corpline to Wayside Av	2018	1,791	582	3	06/08/2018
	Putnam Rd to AndetplCinc Corpline	2018	1,562	511	3	06/08/2018
	Moon Valley Ln to Putnam Rd	2018	3,001	1,046	4	06/08/2018
	Putnam Rd to AndetplCinc Corpline	2019	1,562	511	3	10/01/2019
	Moon Valley Ln to Putnam Rd	2019	3,001	1,046	4	10/01/2019
	Totals: 10,917 s y 3,696 ft					

Note: Year shown is Program Year.

Street Rehabilitation Program - Final Pave Date Report by Neighborhood

Class Legend: 0: Residential; 1: Expressways/Freeways; 2: Arterial State & Federal Highways; 3: Principal Arterials; 4: Minor Arterials; 5: Collectors

Sunday, January 21, 2024 Page 102 of 179

Mt. Washington

Lane Miles in this community that have been final paved are approximately 13.2.

Street	Limits		,	Year	Area (sy)	Length	Class	Final Pave Date
Salem Rd & Putnam	to			2018	273	0	5	06/08/2018
	Totals:	273 s y	ft					
Salem Rd & Wayside	to			2018	401	0	3	06/08/2018
	Totals:	401 s y	ft					
Spindlewick Ln	Autumnhill Ct to Berl	shire Club	Dr	2019	1,920	650	5	10/02/2019
	Trailwood Dr to Autu	mnhill Ct		2019	552	188	5	10/02/2019
	Old Timber Pl to Trai	lwood Dr		2019	3,694	1,220	5	10/02/2019
	Totals:	6,166 s y	2,058 ft	_				
Spindlewick Ln & Tra	to			2019	329	0	5	10/02/2019
	Totals:	329 s y	ft	_				
Suffolk St	Corbly St to Coffey St	,		2021	1,681	985	5	11/29/2022
	Totals:	1,681 s y	985 ft					
Sussex Av	Corbly St to Coffey St	,		2021	1,395	811	5	11/29/2022
	Totals:	1,395 s y	811 ft					
Trailwood Dr	Spindlewick Ln to Old	l Timber Pl		2019	1,988	672	5	10/02/2019
	Totals:	1,988 s y	672 ft	_				
Wayward Winds Dr	Hokel Ln to Bonnie D	r		2018	846	317	5	06/06/2018
	Totals:	846 s y	317 ft	_				

North Avondale

Lane Miles in this community that have been final paved are approximately 13.0.

Street	Limits	Year	Area (sy)	Length	Class	Final Pave Date
Abington Av	Term S Of Ardmore Av to Ardmore Av	2020	1,706	676	5	10/31/2020
	Totals: 1,706 s y 676 ft					
Ardmore Av	Term S Of Abington Av to Abington Av	2020	1,305	528	5	10/31/2020
	Abington Av to Redwood Ter	2020	686	262	5	10/31/2020
	Totals: 1,991 s y 790 ft					
Avon Fields Ln	Avon Fields Pl to Red Bud Av	2018	1,695	664	5	07/09/2018
	Rose Hill Av to Avon Fields Pl	2018	1,238	482	5	07/09/2018
	Cinc Stbrnd Corpline to Rose Hill Av	2018	302	113	5	07/09/2018
	Totals: 3,234 s y 1,259 ft					

Note: Year shown is Program Year.

Street Rehabilitation Program - Final Pave Date Report by Neighborhood

Class Legend: 0: Residential; 1: Expressways/Freeways; 2: Arterial State & Federal Highways; 3: Principal Arterials; 4: Minor Arterials; 5: Collectors

Sunday, January 21, 2024 Page 103 of 179

North Avondale

Lane Miles in this community that have been final paved are approximately 13.0.

	Edite When in the	ns community ti	iut iiu i c	Deen iiia	parca ai	c uppi	Ommutery 15.0
Street	Limits		Year	Area (sy)	Length	Class	Final Pave Date
Avon Fields Pl	Red Bud Av to Avon Fields Lr	1	2018	912	348	5	06/29/2018
	Totals: 912 s	y 348 ft					
Avon Fields Pl & Avo	to	_	2018	418	0	5	07/09/2018
	Totals: 418 s	y ft					
Beechwood Av	Rose Hill Av to Rose Hill Ln	_	2018	2,188	776	5	07/09/2018
	Rose Hill Ln to Rose Hill Av		2018	2,576	899	5	07/09/2018
	Totals: 4,765 s	y 1,675 ft					
Beechwood Av & Ros	to		2018	895	0	5	07/09/2018
	Totals: 895 s	y ft					
Betula Av	Rose Hill Av to Rose Hill Av		2020	2,105	805	5	10/01/2020
	Totals: 2,105 s	y 805 ft					
Burton Woods Ln	Clinton Springs Av to Red Bu	d Av	2020	3,735	1,328	5	10/01/2020
	Totals: 3,735 s	y 1,328 ft					
Clearbrook Dr	Springmeadow Dr to Barbara	Pl	2018	380	142	5	07/09/2018
	Term Nw Of Springmeadow D	r to Springmeadow	2018	955	286	5	07/09/2018
	Totals: 1,335 s	y 428 ft					
Clearbrook Dr & Spri	to		2018	262	0	5	07/09/2018
	Totals: 262 s	y ft					
Dakota Av	Marion Av to Valley Ln		2018	664	174	5	07/02/2018
	Valley Ln to Redway Av		2018	1,148	298	5	07/02/2018
	Totals: 1,812 s	y 472 ft					
Dakota Av & Redway	to		2018	250	0	5	07/10/2018
	Totals: 250 s	y ft					
Dakota Av & Valley L	to		2018	230	0	5	07/02/2018
	Totals: 230 s	y ft					
Egan Hills Dr	Term W Of Paddock Rd to Pa	ddock Rd	2018	2,515	845	5	07/10/2018
	Totals: 2,515 s	y 845 ft					
Glen Lyon Av & Red	to		2018	200	0	5	07/10/2018
	Totals: 200 s	y ft					

Note: Year shown is Program Year.

Street Rehabilitation Program - Final Pave Date Report by Neighborhood

Class Legend: 0: Residential; 1: Expressways/Freeways; 2: Arterial State & Federal Highways; 3: Principal Arterials; 4: Minor Arterials; 5: Collectors

Sunday, January 21, 2024 Page 104 of 179

North Avondale

Lane Miles in this community that have been final paved are approximately 13.0.

Totals: 887 s y 328 ft Lenox Ln & Lenox P to	Street	Limits	Year	Area (sy)	Length	Class	Final Pave Date
Totals: 887 s y 328 ft Lenox Ln & Lenox Pl to	Kessler Av	Mitchell Av to Wuest St	2018	887	328	5	06/30/2018
Totals: 619 s y ft		Totals: 887 s y 328 ft					
Lenox Pl	Lenox Ln & Lenox Pl	to	2018	619	0	5	07/10/2018
Totals: 748 s y 270 ft Leyman Dr & Red Bu to		Totals: 619 s y ft					
Leyman Dr & Red Bu to	Lenox Pl	Reading Rd to Lenox Ln	2018	748	270	5	07/10/2018
Totals:		Totals: 748 s y 270 ft					
Lowry Av	Leyman Dr & Red Bu	to	2018	246	0	5	07/10/2018
Totals:		Totals: 246 s y ft					
Parker Pl	Lowry Av	Wedgewood Av to Mitchell Av	2018	1,838	648	5	06/29/2018
Totals: 1,810 s y 647 ft		Totals: 1,838 s y 648 ft					
Red Bud Av	Parker Pl	Wedgewood Av to Mitchell Av	2018	1,810	647	5	06/29/2018
Leyman Dr to Burton Woods Ln 2018 469 176 5 07/10/ Burton Woods Ln to Mitchell Av 2018 1,338 517 5 07/10/ Mitchell Av to Rose Hill Av 2018 811 299 5 07/10/ Rose Hill Av to Red Bud Pl 2018 856 303 5 07/10/ Red Bud Pl to Avon Fields Pl 2018 711 297 5 07/10/ Avon Fields Pl to Avon Fields Ln 2018 645 295 5 07/10/ Avon Fields Ln to Rose Hill Av 2018 1,348 565 5 07/10/ Totals: 8,145 s y 3,223 ft Red Bud Av & Avon to 2018 379 0 5 07/10/ Totals: 379 s y ft Red Bud Av & Burton to 2018 356 0 5 07/10/ Red Bud Av & Burton to 2018 356 0 5 07/10/ Red Bud Av & Burton to 2018 356 0 5 07/10/ Red Bud Av & Burton to 2018 356 0 5 07/10/ Red Bud Av & Burton to 2018 356 0 5 07/10/ Red Bud Av & Burton to 2018 356 0 5 07/10/ Red Bud Av & Burton to 2018 356 0 5 07/10/ Red Bud Av & Burton to 2018 356 0 5 07/10/ Red Bud Av & Burton to 2018 356 0 5 07/10/		Totals: 1,810 s y 647 ft					
Burton Woods Ln to Mitchell Av 2018 1,338 517 5 07/10/ Mitchell Av to Rose Hill Av 2018 811 299 5 07/10/ Rose Hill Av to Red Bud Pl 2018 856 303 5 07/10/ Red Bud Pl to Avon Fields Pl 2018 711 297 5 07/10/ Avon Fields Pl to Avon Fields Ln 2018 645 295 5 07/10/ Avon Fields Ln to Rose Hill Av 2018 1,348 565 5 07/10/ Totals: 8,145 s y 3,223 ft Red Bud Av & Avon to 2018 379 0 5 07/10/ Totals: 379 s y ft Red Bud Av & Avon to 2018 190 0 5 07/10/ Totals: 190 s y ft Red Bud Av & Burton to 2018 356 0 5 07/10/ Red Bud Av & Burton to	Red Bud Av	Clinton Springs Av to Leyman Dr	2018	1,968	771	5	07/10/2018
Mitchell Av to Rose Hill Av 2018 811 299 5 07/10/ Rose Hill Av to Red Bud Pl 2018 856 303 5 07/10/ Red Bud Pl to Avon Fields Pl 2018 711 297 5 07/10/ Avon Fields Pl to Avon Fields Ln 2018 645 295 5 07/10/ Avon Fields Ln to Rose Hill Av 2018 1,348 565 5 07/10/ Totals: 8,145 s y 3,223 ft Red Bud Av & Avon to 2018 379 0 5 07/10/ Totals: 379 s y ft Red Bud Av & Avon to 2018 190 0 5 07/10/ Totals: 190 s y ft Red Bud Av & Burton to 2018 356 0 5 07/10/ Red Bud Av & Burton to 2018 356 0 5 07/10/ Red Bud Av & Burton to 2018 356 0 5 07/10/ Red Bud Av & Burton to 2018 356 0 5 07/10/ Red Bud Av & Burton to 2018 356 0 5 07/10/ Red Bud Av & Burton to 2018 356 0 5 07/10/ Red Bud Av & Burton to 2018 356 0 5 07/10/ Red Bud Av & Burton to 2018 356 0 5 07/10/		Leyman Dr to Burton Woods Ln	2018	469	176	5	07/10/2018
Rose Hill Av to Red Bud Pl 2018 856 303 5 07/10/ Red Bud Pl to Avon Fields Pl 2018 711 297 5 07/10/ Avon Fields Pl to Avon Fields Ln 2018 645 295 5 07/10/ Avon Fields Ln to Rose Hill Av 2018 1,348 565 5 07/10/ Totals: 8,145 s y 3,223 ft Red Bud Av & Avon to 2018 379 0 5 07/10/ Totals: 379 s y ft Red Bud Av & Avon to 2018 190 0 5 07/10/ Totals: 190 s y ft Red Bud Av & Burton to 2018 356 0 5 07/10/ Red Bud Av & Burton to 2018 356 0		Burton Woods Ln to Mitchell Av	2018	1,338	517	5	07/10/2018
Red Bud Pl to Avon Fields Pl 2018 711 297 5 07/10/ Avon Fields Pl to Avon Fields Ln 2018 645 295 5 07/10/ Avon Fields Ln to Rose Hill Av 2018 1,348 565 5 07/10/ Totals: 8,145 s y 3,223 ft Red Bud Av & Avon to 2018 379 0 5 07/10/ Totals: 379 s y ft Red Bud Av & Avon to 2018 190 0 5 07/10/ Totals: 190 s y ft Red Bud Av & Burton to 2018 356 0 5 07/10/ Red Bud Av & Burton to 2018 356 0 5		Mitchell Av to Rose Hill Av	2018	811	299	5	07/10/2018
Avon Fields Pl to Avon Fields Ln 2018 645 295 5 07/10/ Avon Fields Ln to Rose Hill Av 2018 1,348 565 5 07/10/ Totals: 8,145 s y 3,223 ft Red Bud Av & Avon to 2018 379 0 5 07/10/ Totals: 379 s y ft Red Bud Av & Avon to 2018 190 0 5 07/10/ Totals: 190 s y ft Red Bud Av & Burton to 2018 356 0 5 07/10/ Red Bud Av & Burton to 2018 356 0 5 07/10/ Red Bud Av & Burton to 2018 356 0 5 07/10/		Rose Hill Av to Red Bud Pl	2018	856	303	5	07/10/2018
Avon Fields Ln to Rose Hill Av 2018 1,348 565 5 07/10/ Totals: 8,145 s y 3,223 ft Red Bud Av & Avon to 2018 379 0 5 07/10/ Totals: 379 s y ft Red Bud Av & Avon to 2018 190 0 5 07/10/ Totals: 190 s y ft Red Bud Av & Burton to 2018 356 0 5 07/10/		Red Bud Pl to Avon Fields Pl	2018	711	297	5	07/10/2018
Totals: 8,145 s y 3,223 ft Red Bud Av & Avon to 2018 379 0 5 07/10/ Totals: 379 s y ft Red Bud Av & Avon to 2018 190 0 5 07/10/ Totals: 190 s y ft Red Bud Av & Burton to 2018 356 0 5 07/10/		Avon Fields Pl to Avon Fields Ln	2018	645	295	5	07/10/2018
Red Bud Av & Avon to 2018 379 0 5 07/10/ to 2018 190 0 5 07/10/ to 2018 190 0 5 07/10/ to 2018 356 0 5 07/10/		Avon Fields Ln to Rose Hill Av	2018	1,348	565	5	07/10/2018
Totals: 379 s y ft Red Bud Av & Avon to 2018 190 0 5 07/10/ Totals: 190 s y ft Red Bud Av & Burton to 2018 356 0 5 07/10/		Totals: 8,145 s y 3,223 ft					
Red Bud Av & Avon to 2018 190 0 5 07/10/ Totals: 190 s y ft Red Bud Av & Burton to 2018 356 0 5 07/10/	Red Bud Av & Avon	to	2018	379	0	5	07/10/2018
Totals: 190 s y ft Red Bud Av & Burton to 2018 356 0 5 07/10/		Totals: 379 s y ft	_,				
Red Bud Av & Burton to 2018 356 0 5 07/10/	Red Bud Av & Avon	to	2018	190	0	5	07/10/2018
		Totals: 190 s y ft	_,				
Totals: 356 s y ft	Red Bud Av & Burton	to	2018	356	0	5	07/10/2018
• • • • • • • • • • • • • • • • • • • •		Totals: 356 s y ft					
Red Bud Av & Rose H to 2018 617 0 5 07/10/	Red Bud Av & Rose H	to	2018	617	0	5	07/10/2018
Totals: 617 s y ft		Totals: 617 s y ft	_				

Note: Year shown is Program Year.

Street Rehabilitation Program - Final Pave Date Report by Neighborhood

Class Legend: 0: Residential; 1: Expressways/Freeways; 2: Arterial State & Federal Highways; 3: Principal Arterials; 4: Minor Arterials; 5: Collectors

Sunday, January 21, 2024 Page 105 of 179

North Avondale

Lane Miles in this community that have been final paved are approximately 13.0.

Street	Limits	Year		Length		Final Pave Date
			` • /			1
Red Bud Pl & Red Bu		2018	205	0	5	07/10/2018
	Totals: 205 s y ft		2.42			07/10/2010
Red Bud Pl & Rose Hi		2018	342	0	5	07/10/2018
<u> </u>	Totals: 342 s y ft					T
Redway Av	Glen Lyon Av to Winding Wy	2018	2,373	605	5	07/10/2018
	Dakota Av to Glen Lyon Av	2018	594	153	5	07/10/2018
	Lenox Pl to Dakota Av	2018	2,077	529	5	07/10/2018
	Totals: 5,044 s y 1,287 ft		1			
Rose Hill Av	Clinton Springs Av to Rose Hill Av	2018	362	93	5	07/10/2018
	Beechwood Av to Rose Hill Ln	2018	2,827	1,007	5	07/10/2018
	Rose Hill Ln to Rose Hill Ln	2018	856	307	5	07/10/2018
	Rose Hill Ln to Red Bud Av	2018	2,478	872	5	07/10/2018
	Red Bud Av to Beechwood Av	2018	311	111	5	07/10/2018
	Beechwood Av to Betula Av	2018	1,339	489	5	07/10/2018
	Betula Av to Red Bud Av	2018	893	331	5	07/10/2018
	Red Bud Av to Red Bud Pl	2018	1,296	486	5	07/10/2018
	Red Bud Pl to Avon Fields Ln	2018	510	192	5	07/10/2018
	Rose Hill Av to Beechwood Av	2018	473			07/10/2018
	Totals: 11,343 s y 3,888 ft					
Rose Hill Av & Avon	to	2018	341	0	5	07/10/2018
	Totals: 341 s y ft					
Rose Hill Av & Beech	to	2018	880	0	5	07/10/2018
	Totals: 880 s y ft					
Rose Hill Av & Betula	to	2018	455	0	5	07/10/2018
	Totals: 455 s y ft	,				
Rose Hill Av & Red B	v	2018	809	0	5	07/10/2018
	Totals: 809 s y ft			<u> </u>	-	
Rose Hill Av & Rose	to	2018	1,212	0	5	07/10/2018
	Totals: 1,212 s v ft		-,-12	U		0.,10,2010

Note: Year shown is Program Year.

Street Rehabilitation Program - Final Pave Date Report by Neighborhood

Class Legend: 0: Residential; 1: Expressways/Freeways; 2: Arterial State & Federal Highways; 3: Principal Arterials; 4: Minor Arterials; 5: Collectors

Sunday, January 21, 2024 Page 106 of 179

North Avondale

Lane Miles in this community that have been final paved are approximately 13.0.

Street	Limits			Year	Area (sy)	Length	Class	Final Pave Date
Sturgis Av	Term W Of Dickson A	Av to Dickson	Av	2020	3,322	807	5	10/01/2020
	Totals:	3,322 s y	807 ft					
Sunnyslope Dr	Sunnyslope Ter to Pa	ddock Rd		2018	1,330	480	5	07/09/2018
	Term W Of Sunnyslo	pe Ter to Sun	nyslope Ter	2018	624	152	5	07/09/2018
	Totals:	1,954 s y	632 ft					
Sunnyslope Dr & Sun	to			2018	261	0	5	07/09/2018
	Totals:	261 s y	ft					
Sunnyslope Ter	Sunnyslope Dr to Ter	m N Of Sunn	yslope Dr	2018	502	134	5	07/09/2018
	Totals:	502 s y	134 ft					
Valley Ln	Dakota Av to Winding	g Wy		2018	2,559	724	5	07/09/2018
	Totals:	2,559 s y	724 ft					
Wedgewood Av	Lowry Av to Dickson	Av		2018	821	296	5	06/30/2018
	Parker Pl to Lowry A	v		2018	834	305	5	06/30/2018
	Glencross Av to Park	er Pl		2018	849	303	5	06/30/2018
	Totals:	2,504 s y	904 ft					
Wedgewood Av & Gle	to			2018	133	0	5	06/30/2018
	Totals:	133 s y	ft					
Wedgewood Av & Lo	to			2018	160	0	5	06/30/2018
	Totals:	160 s y	ft					
Wedgewood Av & Par	to			2018	174	0	5	06/30/2018
	Totals:	174 s y	ft					
Wuest St	Vine St to Kessler Av			2018	1,798	545	5	06/29/2018
	Totals:	1,798 s y	545 ft					

North Fairmount

Lane Miles in this community that have been final paved are approximately 5.7.

Street	Limits			Year	Area (sy)	Length	Class	Final Pave Date
Arthur Pl	Brestel Rd to Term	Nw Of Brestel I	Rd	2020	273	209	5	10/31/2020
	Totals:	273 s y	209 ft					
Atlin Av	Costello Av to Cava	anaugh Av		2020	385	205	5	10/31/2020
	Totals:	385 s y	205 ft	_				

Note: Year shown is Program Year.

Street Rehabilitation Program - Final Pave Date Report by Neighborhood

Class Legend: 0: Residential; 1: Expressways/Freeways; 2: Arterial State & Federal Highways; 3: Principal Arterials; 4: Minor Arterials; 5: Collectors

Sunday, January 21, 2024 Page 107 of 179

North Fairmount

Lane Miles in this community that have been final paved are approximately 5.7.

C44	Lane wines in this co	ommunity			_		-
Street	Limits		Year	Area (sy)			Final Pave Date
Brestel Rd	Arthur Pl to Baltimore Av		2020	494	206	5	10/31/2020
	<u> </u>	206 ft	T				
Carll St	Cummins St to Beekman St		2021	833	209	3	11/23/2022
	· · · · · · · · · · · · · · · · · · ·	209 ft		,			
Costello Av	Hitchens Av to Term N Of Hitchens A	Av	2020	2,246	917	5	10/31/2020
	Term S Of Atlin Av to Atlin Av		2020	506	228	5	10/05/2020
	Totals: 2,753 s y 1	,145 ft					
Cummins St	Beekman St to Dempsey St		2021	3,345	917	3	11/23/2022
	Dempsey St to Carll St		2021	2,864	789	3	11/23/2022
	Totals: 6,210 s y 1	,706 ft					
Dempsey St	Cummins St to Beekman St		2020	569	266	5	10/31/2020
	Beekman St to Liddell St		2020	626	187	5	10/31/2020
	Totals: 1,195 s y	453 ft					
Denham St	Beekman St to Linden St		2019	2,300	688	5	09/24/2019
	Linden St to Seegar Av		2019	3,600	1,105	5	09/24/2019
	Seegar Av to Casper St		2019	3,156	972	5	09/23/2019
	Totals: 9,056 s y 2	,765 ft					
Denham St & Seegar	to		2019	265	0	5	09/23/2019
•	Totals: 265 s y	ft					
Grove St	Liddell St to Linden St		2019	675	202	5	09/24/2019
	Totals: 675 s y	202 ft					
Hitchens Av	Ruberg Av to Costello Av		2020	169	60	5	10/31/2020
	Totals: 169 s y	60 ft	•		'		
Liddell St	Fairmount Av to Vinton St		2019	939	471	5	09/24/2019
	Vinton St to Dempsey St		2019	1,020	508	5	09/24/2019
	Dempsey St to Grove St		2019	722	378	5	09/24/2019
	Grove St to Baltimore Av		2019	513	275	5	09/24/2019
		,632 ft		210	2,0		V2.22013
Liddell St & Dempsey		,	2019	180	0	5	09/24/2019
Zidden St et Dempsey	Totals: 180 s y	ft	-01/	100	· ·		U)/2 1/201)
-	2000 j						

Note: Year shown is Program Year.

Street Rehabilitation Program - Final Pave Date Report by Neighborhood

Class Legend: 0: Residential; 1: Expressways/Freeways; 2: Arterial State & Federal Highways; 3: Principal Arterials; 4: Minor Arterials; 5: Collectors

Sunday, January 21, 2024 Page 108 of 179

North Fairmount

Lane Miles in this community that have been final paved are approximately 5.7.

	Lanc IVI		community	mat may	c been iiii	ai pavcu a	ու աբբ	of Oximately 3.7
Street	Limits			Year	Area (sy)	Length	Class	Final Pave Date
Liddell St & Fairmou	to			2019	169	0	5	09/24/2019
	Totals:	169 s y	ft					
Liddell St & Grove St	to			2019	256	0	5	09/24/2019
	Totals:	256 s y	ft					
Linden St & Denham	to			2019	275	0	5	09/24/2019
	Totals:	275 s y	ft					
Queen City Av	Term E Of Beekman S	t to Beekma	ın St	2021	1,994	471	5	11/10/2021
	Totals:	1,994 s y	471 ft					
St Leo Pl	Casper St to Baltimore	e Av		2020	1,647	513	5	10/06/2020
	Term Sw Of Casper St	to Casper S	St	2021	665	457	5	08/18/2021
	Totals:	2,312 s y	970 ft					
Trevor Pl	Vinton St to Baltimore	Av		2020	2,509	1,195	5	10/01/2020
	Totals:	2,509 s y	1,195 ft					

Northside

Lane Miles in this community that have been final paved are approximately 24.4.

		•					•
Street	Limits		Year	Area (sy)	Length	Class	Final Pave Date
Anthony Av	Frederick Av to Philomena Av		2018	583	216	5	07/13/2018
	Philomena Av to Otte Av		2018	543	208	5	07/13/2018
	Totals: 1,125 s y 424 ft						
Anthony Av & Otte A	to		2018	336	0	5	07/13/2018
	Totals: 336 s y ft						
Apjones St	Dane Av to Chambers St		2021	1,285	353	5	12/06/2021
	Chambers St to Mad Anthony St		2021	1,385	357	5	12/06/2021
	Mad Anthony St to Fergus St		2021	415	106	5	12/06/2021
	Totals: 3,084 s y 816 ft						
Badgeley St	Term S Of Martha Av to Martha Av		2022	475	252	5	09/19/2022
	Totals: 475 s y 252 ft						
Beech Hill Av	Pullan Av to Langland St		2021	2,563	801	5	12/09/2021
	Totals: 2,563 s y 801 ft						

Note: Year shown is Program Year.

Street Rehabilitation Program - Final Pave Date Report by Neighborhood

Class Legend: 0: Residential; 1: Expressways/Freeways; 2: Arterial State & Federal Highways; 3: Principal Arterials; 4: Minor Arterials; 5: Collectors

Sunday, January 21, 2024

Page 109 of 179

Northside

Lane Miles in this community that have been final paved are approximately 24.4.

Street	Limits	Year	Area (sy)	Length	Class	Final Pave Date
Beech Hill Av & Pulla	to	2018	310	0	5	08/03/2018
	Totals: 310 s y ft					
Borden Pl	Term S Of Hoffner St to Hoffner St	2018	1,330	629	5	07/13/2018
	Totals: 1,330 s y 629 ft					
Borden Pl & Hoffner	to	2018	231	0	5	08/08/2018
	Totals: 231 s y ft					
Boyd St	Dane Av to Chambers St	2021	877	354	5	12/04/2021
	Chambers St to Mad Anthony St	2021	861	354	5	12/04/2021
	Totals: 1,738 s y 708 ft					
Brookside Av	Chase Av to Hobart Av	2020	432	136	5	11/05/2020
	Hobart Av to Pullan Av	2020	2,008	622	5	11/05/2020
	Totals: 2,440 s y 758 ft					
Brookside Av & Hoba	to	2020	204	0	5	11/05/2020
	Totals: 204 s y ft					
Bruce Av	Hamilton Av to Innes Av	2020	3,603	918	5	11/06/2020
	Innes Av to Kirby Av	2020	1,024	255	5	11/06/2020
	Totals: 4,627 s y 1,173 ft					
Bruce Av & Innes Av	to	2020	547	0	5	11/05/2020
	Totals: 547 s y ft					
Burgoyne St	Spring Grove Av to Cherry St	2018	1,047	555	5	07/13/2018
	Cherry St to Colerain Av	2018	95	51	5	07/13/2018
	Totals: 1,142 s y 606 ft					
Chambers St	Spring Grove Av to Boyd St	2021	751	234	5	12/04/2021
	Boyd St to Knowlton St	2021	784	252	5	12/04/2021
	Knowlton St to Ludlow Pl	2021	1,048	325	5	12/04/2021
	Ludlow Pl to Shale Al	2021	318	98	5	12/04/2021
	Shale Al to Chase Av	2021	420	128	5	12/04/2021
	Chase Av to Apjones St	2021	1,857	600	5	12/04/2021
	Apjones St to Pullan Av	2021	926	292	5	12/04/2021
	Totals: 6,104 s y 1,929 ft					

Note: Year shown is Program Year.

Street Rehabilitation Program - Final Pave Date Report by Neighborhood

Class Legend: 0: Residential; 1: Expressways/Freeways; 2: Arterial State & Federal Highways; 3: Principal Arterials; 4: Minor Arterials; 5: Collectors

Sunday, January 21, 2024 Page 110 of 179

Northside

Lane Miles in this community that have been final paved are approximately 24.4.

Street	Limits	Year	Area (sy)	Length	Class	Final Pave Date
Chambers St & Pullar	n to	2018	259	0	5	08/03/2018
	Totals: 259 s y	ft				
Chase Av & Langland	l to	2018	358	0	5	07/13/2018
_	Totals: 358 s y	ft				
Cherry St	Burgoyne St to Powers St	2018	413	159	5	07/13/2018
•	Powers St to Cooper St	2018	714	264	5	07/13/2018
	Cooper St to Hoffner St	2018	646	244	5	07/13/2018
	Totals: 1,773 s y 667	ft				
Cherry St & Burgoyn	to	2018	119	0	5	07/13/2018
	Totals: 119 s y	ft				
Cooper St & Cherry S	5 to	2018	164	0	5	07/13/2018
		ft				
Delaney St	Chase Av to Ella St	0	531	203	5	05/26/2023
	Ella St to Pullan Av	0	914	346	5	05/26/2023
	Totals: 1,445 s y 549	ft				
Delaney St & Pullan A	\ to	2018	186	0	5	08/03/2018
	Totals: 186 s y	ft				
Donaldson Pl	Langland St to Haight Av	2021	1,629	510	5	12/04/2021
	Totals: 1,629 s y 510	ft				
Dovetail Ln & Rockfo	to	2018	278	0	5	07/13/2018
	Totals: 278 s y	ft				
Ella St	Delaney St to Pitts Av	0	1,364	513	5	05/26/2023
	Totals: 1,364 s y 513	ft				
Elmore Ct	Colerain Av to Term W Of Colerain Av	2020	340		5	11/03/2020
	Totals: 340 s y	ft				
Fergus St	Pullan Av to Weipul Al	2021	348	132	5	12/06/2021
	Weipul Al to Weigold Av	2021	360	170	5	12/06/2021
	Totals: 708 s y 302	ft				
Fergus St & Pullan A	v to	2018	350	0	5	08/03/2018
	Totals: 350 s y	ft				
	•					

Note: Year shown is Program Year.

Street Rehabilitation Program - Final Pave Date Report by Neighborhood

Class Legend: 0: Residential; 1: Expressways/Freeways; 2: Arterial State & Federal Highways; 3: Principal Arterials; 4: Minor Arterials; 5: Collectors

Sunday, January 21, 2024 Page 111 of 179

Northside

Lane Miles in this community that have been final paved are approximately 24.4.

Street	Limits	Year	Area (sy)	Length	Class	Final Pave Date
Florida Av	Colerain Av to Hanfield St	0	928	282	5	05/26/2023
	Hanfield St to Looker Al	0	371	117	5	05/26/2023
	Looker Al to Gorham Al	0	520	162	5	05/26/2023
	Gorham Al to Chase Av	0	349	109	5	05/26/2023
	Chase Av to Bruce Av	0	3,184	964	5	05/26/2023
	Totals: 5,351 s y 1,634 ft					
Georgia Av	Hanfield St to Looker Al	0	397	119	5	05/26/2023
	Looker Al to Gorham Al	0	544	162	5	05/26/2023
	Gorham Al to Chase Av	0	354	108	5	05/26/2023
	Totals: 1,295 s y 389 ft					
Glen Armand Av	Janet St to Hamilton Av	2018	549	266	5	07/13/2018
	Totals: 549 s y 266 ft					
Glen Parker Av	Hamilton Av to Term W Of Hamilton Av	0	679	299	5	05/26/2023
	Innes Av to Kirby Av	2018	606	330	5	08/06/2018
	Langland St to Thompson Heights Av	2021	4,329	1,127	5	12/03/2021
	Thompson Heights Av to Hamilton Av	2021	1,996	493	5	12/03/2021
	Totals: 7,610 s y 2,249 ft					
Gordon St	Howland Pl to Pell St	0	265	80	5	05/26/2023
	Totals: 265 s y 80 ft					
Gulow St	Hoffner St to Vandalia Av	2020	888	362	5	11/04/2020
	Totals: 888 s y 362 ft					
Haight Av	Pullan Av to Donaldson Pl	2021	780	239	5	12/03/2021
	Donaldson Pl to Addingham Pl	2021	577	178	5	12/03/2021
	Addingham Pl to Bruce Av	2021	753	233	5	12/03/2021
	Bruce Av to Hamilton Av	2021	2,879	1,247	5	12/03/2021
	Totals: 4,988 s y 1,897 ft					
Hanfield St	Kirby Av to Florida Av	0	992	249	5	05/26/2023
	Florida Av to Georgia Av	0	807	202	5	05/26/2023
	Georgia Av to Jerome Av	0	792	200	5	05/26/2023
	Totals: 2,592 s y 651 ft	•				· · · · · · · · · · · · · · · · · · ·

Note: Year shown is Program Year.

Street Rehabilitation Program - Final Pave Date Report by Neighborhood

Class Legend: 0: Residential; 1: Expressways/Freeways; 2: Arterial State & Federal Highways; 3: Principal Arterials; 4: Minor Arterials; 5: Collectors

Sunday, January 21, 2024 Page 112 of 179

Northside

Lane Miles in this community that have been final paved are approximately 24.4.

Street	Limits		Year	Area (sy)	Length	Class	Final Pave Date
Highhollow Ln & Roc	to		2018	292	0	5	07/13/2018
	Totals: 292 s y	ft					
Hobart Av	Brookside Av to Hamilton Av		2021	425	248	5	11/16/2021
	Totals: 425 s y 24	48 ft					
Hoffner St	Colerain Av to Weber Pl		2018	1,287	384	5	08/08/2018
	Weber Pl to King Pl		2018	674	203	5	08/08/2018
	King Pl to Borden Pl		2018	670	207	5	08/08/2018
	Borden Pl to Llewellyn Av		2018	744	224	5	08/08/2018
	Llewellyn Av to Term W Of Llewellyn	Av	2018	522	153	5	08/08/2018
	Totals: 3,896 s y 1,17	71 ft					
Hoffner St & Llewelly	to		2018	215	0	5	08/08/2018
	Totals: 215 s y	ft					
Howard Av & Rockfo	to		2018	147	0	5	07/13/2018
	Totals: 147 s y	ft					
Howland Pl	Pitts Av to Gordon St		0	831	252	5	05/26/2023
	Totals: 831 s y 25	52 ft					
Innes Av	Bruce Av to Glen Parker Av		2021	3,190	959	5	12/09/2021
	Glen Parker Av to Schneider Av		2021	832	253	5	12/09/2021
	Schneider Av to Frederick Av		2021	758	234	5	12/09/2021
	Frederick Av to Philomena Av		2021	705	220	5	12/09/2021
	Philomena Av to Otte Av		2021	667	221	5	12/09/2021
	Totals: 6,152 s y 1,88	87 ft					
Innes Av & Otte Av	to		2018	194	0	5	08/03/2018
	Totals: 194 s y	ft					
Janet St	Term S Of Glen Armand Av to Glen Ar	rmand Av	2018	744	317	5	07/13/2018
	Totals: 744 s y 31	17 ft					
Jerome Av	Term S Of Hanfield St to Hanfield St		0	933	311	5	05/26/2023
	Hanfield St to Chase Av		0	1,248	387	5	05/26/2023
	Totals: 2,181 s y 69	98 ft		·	<u> </u>		

Note: Year shown is Program Year.

Street Rehabilitation Program - Final Pave Date Report by Neighborhood

Class Legend: 0: Residential; 1: Expressways/Freeways; 2: Arterial State & Federal Highways; 3: Principal Arterials; 4: Minor Arterials; 5: Collectors

Sunday, January 21, 2024 Page 113 of 179

Northside

Lane Miles in this community that have been final paved are approximately 24.4.

Street	Limits	Year	Area (sy)	Length	Class	Final Pave Date
King Pl	Borden St to Unnamed Al	2018	49	21	5	07/11/2018
	Powers Pl to Hoffner St	2018	1,057	475	5	07/11/2018
	Totals: 1,106 s y 496 ft					
King Pl & Hoffner S	St to	2018	172	0	5	08/08/2018
	Totals: 172 s y ft					
Langland St	Knowlton St to Medill Al	2018	419	130	5	07/13/2018
	Medill Al to Lingo St	2018	437	134	5	07/13/2018
	Lingo St to Pope Al	2018	418	134	5	07/13/2018
	Pope Al to Chase Av	2018	421	132	5	07/13/2018
	Chase Av to Coates Al	2018	445	140	5	07/13/2018
	Coates Al to Pullan Av	2018	2,237	712	5	07/13/2018
	Glen Parker Av to Thompson Heights Av	2021	1,044	333	5	12/03/2021
	Totals: 5,421 s y 1,715 ft					
Langland St & Pulla	an to	2018	407	0	5	07/13/2018
	Totals: 407 s y ft					
Lingo St & Langlan	d to	2018	235	0	5	07/13/2018
	Totals: 235 s y ft					
Llewellyn Av	Term S Of Hoffner St to Hoffner St	2018	591	151	5	08/08/2018
	Totals: 591 s y 151 ft					
Mad Anthony St	Spring Grove Av to Boyd St	2020	527	165	5	11/04/2020
	Boyd St to Knowlton St	2020	795	255	5	11/04/2020
	Knowlton St to Ludlow Pl	2020	1,002	319	5	11/04/2020
	Ludlow Pl to Shale Al	2020	315	101	5	11/04/2020
	Shale Al to Chase Av	2020	397	126	5	11/04/2020
	Chase Av to Apjones St	2020	1,948	604	5	11/04/2020
	Totals: 4,982 s y 1,570 ft					
Mad Anthony St &	Bo to	2020	146	0	5	11/04/2020
	Totals: 146 s y ft					
Mad Anthony St &	Lu to	2020	192	0	5	11/04/2020
	Totals: 192 s y ft					<u></u>
	*	_				

Note: Year shown is Program Year.

Street Rehabilitation Program - Final Pave Date Report by Neighborhood

Class Legend: 0: Residential; 1: Expressways/Freeways; 2: Arterial State & Federal Highways; 3: Principal Arterials; 4: Minor Arterials; 5: Collectors

Sunday, January 21, 2024 Page 114 of 179

Northside

Lane Miles in this community that have been final paved are approximately 24.4.

Street	Limits		Year	Area (sy)	Length	Class	Final Pave Date
Marble St	Delaney St to Jo Williams St		2020	614	389	5	11/03/2020
	Totals: 614 s y	389 ft					
Martha Av	Kirby Av to Coppice Ln		2022	473	193	5	10/05/2022
	Coppice Ln to Badgeley St		2022	228	94	5	10/05/2022
	Totals: 701 s y	287 ft					
Northview Av	Term E Of Stanford Dr to Stanford	Dr	2022	1,799	687	5	09/19/2022
	Totals: 1,799 s y	687 ft					
Otte Av	Hamilton Av to Innes Av		2018	1,212	487	5	08/03/2018
	Innes Av to Anthony Av		2018	738	285	5	08/03/2018
	Totals: 1,951 s y	772 ft					
Palm Av	Hamilton Av to Apple St		2018	1,111	357	5	08/11/2018
	Totals: 1,111 s y	357 ft					
Pell St	Gordon St to Kirby Av		0	673	205	5	05/26/2023
	Totals: 673 s y	205 ft					
Philomena Av	Innes Av to Anthony Av		2018	645	298	5	07/13/2018
	Totals: 645 s y	298 ft					
Philomena Av & Anth	to		2018	162	0	5	07/13/2018
	Totals: 162 s y	ft					
Pitts Av	Howland Pl to Westmoreland Av		2020	385	117	5	11/05/2020
	Westmoreland Av to Bruce Av		2020	1,214	362	5	11/05/2020
	Totals: 1,598 s y	479 ft					
Pitts Av & Westmorel	to		2020	233	0	5	11/06/2020
	Totals: 233 s y	ft					
Powers Pl	Prang St to King Pl		2018	2,141	779	5	07/13/2018
	Colerain Av to Prang St		2018	529	54	5	07/13/2018
	Totals: 2,670 s y	833 ft					
Powers Pl & King Pl	to		2018	374	0	5	07/13/2018
	Totals: 374 s y	ft	•		,		

Note: Year shown is Program Year.

Street Rehabilitation Program - Final Pave Date Report by Neighborhood

Class Legend: 0: Residential; 1: Expressways/Freeways; 2: Arterial State & Federal Highways; 3: Principal Arterials; 4: Minor Arterials; 5: Collectors

Sunday, January 21, 2024 Page 115 of 179

Northside

Lane Miles in this community that have been final paved are approximately 24.4.

Street	Limits		Year	Area (sy)	Length	Class	Final Pave Date
Powers St	Spring Grove Av to Apple St		2018	302	116	4	08/08/2018
	Apple St to Turrill St		2018	512	197	4	08/08/2018
	Turrill St to Cherry St		2018	514	197	4	08/08/2018
	Cherry St to Colerain Av		2018	266	102	4	08/08/2018
	Totals: 1,594 s y 61	12 ft					
Powers St & Apple St	to		2018	146	0	5	08/08/2018
	Totals: 146 s y	ft					
Powers St & Cherry S	to		2018	133	0	5	07/13/2018
	Totals: 133 s y	ft					
Powers St & Turrill S	to		2018	164	0	5	08/08/2018
	Totals: 164 s y	ft					
Prang St	Elmore St to Townsend Pl		2018	559	208	5	07/13/2018
	Townsend Pl to Powers Pl		2018	578	207	5	07/13/2018
	Totals: 1,137 s y 41	15 ft					
Prang St & Townsend	to		2018	246	0	5	07/13/2018
	Totals: 246 s y	ft					
Pullan Av	Dane Av to Chambers St		2018	1,241	352	4	08/03/2018
	Chambers St to Fergus St		2018	1,632	440	4	08/03/2018
	Fergus St to Beech Hill Av		2018	313	86	4	08/03/2018
	Beech Hill Av to Williamson Pl		2018	216	57	4	08/03/2018
	Williamson Pl to Carrie Al		2018	368	98	4	08/03/2018
	Carrie Al to Langland St		2018	380	102	4	08/03/2018
	Langland St to Brookside Av		2018	819	219	4	08/03/2018
	Brookside Av to Haight Av		2018	395	104	4	08/03/2018
	Haight Av to Hamilton Av		2018	1,184	304	4	08/03/2018
	Hamilton Av to Turrill St		2018	335	88	5	08/03/2018
	Turrill St to Cherry St		2018	787	197	5	08/03/2018
	Cherry St to Delaney St		2018	920	223	5	08/03/2018
	Delaney St to Pitts Av		2018	1,803	449	5	08/03/2018
	Totals: 10,391 s y 2,71	19 ft					

Note: Year shown is Program Year.

Street Rehabilitation Program - Final Pave Date Report by Neighborhood

Class Legend: 0: Residential; 1: Expressways/Freeways; 2: Arterial State & Federal Highways; 3: Principal Arterials; 4: Minor Arterials; 5: Collectors

Sunday, January 21, 2024 Page 116 of 179

Northside

Lane Miles in this community that have been final paved are approximately 24.4.

Street	Limits		Year	Area (sy)	Length	Class	Final Pave Date
Pullan Av & Brooksid	to		2018	332	0	5	08/03/2018
	Totals:	332 s y ft					
Pullan Av & Cherry S	to		2018	225	0	5	08/03/2018
	Totals:	225 s y ft					_
Pullan Av & Haight A	to		2018	318	0	5	08/03/2018
	Totals:	318 s y ft					
Pullan Av & Turrill S	t to		2018	174	0	5	08/03/2018
	Totals:	174 s y ft					
Pullan Av & Williams	to	·	2018	317	0	5	08/03/2018
	Totals:	317 s y ft					
Robinson Cir	Hamilton Av to To	erm W Of Hamilton Av	2018	1,505	565	5	07/13/2018
	Totals:	1,505 s y 565 ft					
Rockford Pl	Highhollow Ln to	Dovetail Ln	2018	387	146	5	07/13/2018
	Hart Av to Howar	d Av	2018	605	286	5	07/13/2018
	Howard Av to Ha	milton Av	2018	410	185	5	07/13/2018
	Dovetail Ln to Ha	rt Av	2018	1,593	663	5	07/13/2018
	Totals:	2,995 s y 1,280 ft					
Rockford Pl & Hart A	to		2018	123	0	5	07/13/2018
	Totals:	123 s y ft					
Saxon Av	Howard Av to Ha	milton Av	2020	736	289	5	11/06/2020
	Totals:	736 s y 289 ft					
Schneider Av	Innes Av to Term	W Of Innes Av	2018	453	247	5	07/13/2018
	Totals:	453 s y 247 ft					
Thompson Heights Av	Term E Of Langla	and St to Langland St	2018	1,397	622	5	08/06/2018
	Term E Of Westv	iew Av to Westview Av	2022	332	610		09/19/2022
	Westview Av to G	len Parker Av	2022	1,024	610		09/19/2022
	Totals:	2,752 s v 1,842 ft					

Note: Year shown is Program Year.

Street Rehabilitation Program - Final Pave Date Report by Neighborhood

Class Legend: 0: Residential; 1: Expressways/Freeways; 2: Arterial State & Federal Highways; 3: Principal Arterials; 4: Minor Arterials; 5: Collectors

Sunday, January 21, 2024 Page 117 of 179

Northside

Lane Miles in this community that have been final paved are approximately 24.4.

Street	Limits		Year	Area (sy)	_		Final Pave Date
Vandalia Av	Hamilton Av to Cluxton Al		2020	218	117	5	11/03/2020
Y MITCHING TEY	Cluxton Al to Gulow St		2020	248	115	5	11/03/2020
	Gulow St to Apple St		2020	336	150	5	11/03/2020
	Apple St to Hoffner St		2020	1,050	472	5	11/03/2020
	Totals: 1,853 s y	854 ft		-,,,,,			
Vandalia Av & Gulow			2020	139	0	5	11/03/2020
	Totals: 139 s y	ft			-		
Virginia Av	Chase Av to Washburn St		2020	1,507	472	2	09/10/2020
	Washburn St to Kentucky Av		2020	1,063	326	2	09/10/2020
	Kentucky Av to Bruce Av		2020	273	85	2	09/10/2020
	Bruce Av to Kirby Av		2020	4,015	1,197	2	09/10/2020
	Totals: 6,858 s y	2,080 ft	<u> </u>	,	,		
Virginia Av & Bruce	to		2020	245	0	3	09/10/2020
	Totals: 245 s y	ft	<u> </u>	,			
Virginia Av & Kentuc	to		2020	168	0	3	09/10/2020
	Totals: 168 s y	ft					
Virginia Av & Washb	to		2020	201	0	3	09/10/2020
	Totals: 201 s y	ft					
Weber Pl	Unnamed Al to Hoffner St		2018	1,011	460	5	07/11/2018
	Totals: 1,011 s y	460 ft					
Weber Pl & Hoffner S	to		2018	216	0	5	08/08/2018
	Totals: 216 s y	ft					
Weigold Av	Dane Av to Fergus St		2021	2,129	814	5	12/06/2021
	Totals: 2,129 s y	814 ft					
Westmoreland Av	Hamilton Av to Pitts Av		0	4,047	1,007	5	05/26/2023
	Totals: 4,047 s y	1,007 ft	<u> </u>		,		
Williamson Pl	Chase Av to Coates Al	-	0	364	111	5	05/26/2023
	Coates Al to Pullan Av		0	2,413	761	5	05/26/2023
	Coates Al to Coates Al	-	0	113	34	5	05/26/2023
	Totals: 2,890 s y	906 ft					

Note: Year shown is Program Year.

Street Rehabilitation Program - Final Pave Date Report by Neighborhood

Class Legend: 0: Residential; 1: Expressways/Freeways; 2: Arterial State & Federal Highways; 3: Principal Arterials; 4: Minor Arterials; 5: Collectors

Sunday, January 21, 2024 Page 118 of 179

Oakley

Lane Miles in this community that have been final paved are approximately 27.5.

Street	Limits	Year	Area (sy)	Length	Class	Final Pave Date
28th St	Minot Av to Alberts Ct	2022	915	278	5	10/11/2022
	Alberts Ct to Robertson Av	2022	2,744	907	5	10/11/2022
	Totals: 3,659 s y 1,185 ft					
34th Av	Minot Av to Robertson Av	2022	3,362	1,014	5	09/21/2022
	Totals: 3,362 s y 1,014 ft	-				
Alberts Ct	Term W Of 28th St to 28th St	2022	590	227	5	10/11/2022
	Totals: 590 s y 227 ft	<u>.</u>				
Alicemont Av	Term W Of Marburg Av to Marburg Av	2018	1,123	495	5	08/29/2018
	Totals: 1,123 s y 495 ft	<u>.</u>				
Allendale Dr	Term S Of Brotherton Rd to Brotherton Rd	2018	1,565	605	5	08/24/2018
	Totals: 1,565 s y 605 ft					
Allendorf Dr	Brotherton Rd to Term Ne Of Brotherton Rd	2018	1,122	426	5	08/24/2018
	Totals: 1,122 s y 426 ft					
Ameliamont Av	Term W Of Marburg Av to Marburg Av	2018	1,136	518	5	08/29/2018
	Totals: 1,136 s y 518 ft					
Bach Av & Ballard Av	to	2018	234	0	5	08/28/2018
	Totals: 234 s y ft					
Ballard Av	Paxton Av to Berwyn Pl	2018	1,551	484	5	08/28/2018
	Berwyn Pl to Bach Av	2018	1,735	546	5	08/28/2018
	Bach Av to Brotherton Rd	2018	1,125	359	5	08/28/2018
	Totals: 4,411 s y 1,389 ft					
Ballard Av & Berwyn	to	2018	166	0	5	08/28/2018
	Totals: 166 s y ft					
Berwyn Pl	Ballard Av to Berwyn Pl	2018	1,958	684	5	08/27/2018
	Totals: 1,958 s y 684 ft					
Brightonmanor Ln &	to	2018	159	0	5	08/28/2018
	Totals: 159 s y ft					

Note: Year shown is Program Year.

Street Rehabilitation Program - Final Pave Date Report by Neighborhood

Class Legend: 0: Residential; 1: Expressways/Freeways; 2: Arterial State & Federal Highways; 3: Principal Arterials; 4: Minor Arterials; 5: Collectors

Sunday, January 21, 2024 Page 119 of 179

Oakley

Lane Miles in this community that have been final paved are approximately 27.5.

Count Broad Broad Broad Bright T Broadview Dr & Broa to T Broadview Dr & Broa to T Brookstone Dr & Ork to T Brownway Av Madis Rober Dee A Minot	Av to Country Club Pl	Year	Area (sy)			Final Pave Date
Count Broad Broad Broad Bright T Broadview Dr & Broa to T Broadview Dr & Broa to T Brookstone Dr & Ork to T Brownway Av Madis Rober Dee A Minot		2018	1,380	570	5	08/28/2018
Broad Broad Broad Broad Bright T Broadview Dr & Broa to T Broadview Dr & Broa to T Brookstone Dr & Ork to T Brownway Av Madis Rober Dee A Minot T	try Club Pl to Broadview Pl	2018	393	195	5	08/28/2018
Broad Bright T Broadview Dr & Broa to T Broadview Dr & Broa to T Brookstone Dr & Ork to T Brownway Av Madis Rober Dee A Minot	lyiew Pl to Broadyiew Dr	2018	134	57	5	08/28/2018
Bright T Broadview Dr & Broa to T Broadview Dr & Broa to T Brookstone Dr & Ork to T Brownway Av Madis Rober Dee A Minot T	lyiew Dr to Brightonmanor Ln	2018	1,099	588	5	08/28/2018
Broadview Dr & Broa to T Broadview Dr & Broa to T Broadview Dr & Broa to T Brookstone Dr & Ork to T Brownway Av Madis Rober Dee A Minot T	tonmanor Ln to Broadview Dr	2018	1,174	662	5	08/28/2018
Broadview Dr & Broa to T Brookstone Dr & Ork to T Brownway Av Madis Rober Dee A Minot T	Totals: 4,179 s y 2,072 ft		_,			
Broadview Dr & Broa to T Brookstone Dr & Ork to T Brownway Av Madis Rober Dee A Minot	, ,	2018	273	0	5	08/28/2018
Brookstone Dr & Ork to T Brownway Av Madis Rober Dee A Minot T	Totals: 273 s y ft	Ш	1	\		
Brookstone Dr & Ork to T Brownway Av Madis Rober Dee A Minot T	·	2018	27	0	5	08/28/2018
Brownway Av Madis Rober Dee A Minot	Totals: 27 s y ft	Ш	1	\		
Brownway Av Madis Rober Dee A Minot	v	2020	427	0	5	10/13/2020
Rober Dee A Minot	Totals: 427 s y ft	11	1			
Rober Dee A Minot	son Rd to Minot Av	2020	1,076	318	5	11/13/2020
Dee A Minot	rtson Av to Enyart Av	2020	1,517	472	5	11/13/2020
T	l to Robertson Av	2020	1,301	403	5	11/13/2020
	t Av to Dee Al	2020	175	49	5	11/13/2020
Cadillac Av Isabel	Totals: 4,069 s y 1,242 ft					
	la Av to Mt Vernon Av	2020	867	277	5	11/13/2020
Drake	ewood Dr to Isabella Av	2020	954	296	5	11/13/2020
Drake	e Av to Drakewood Dr	2020	1,177	368	5	11/13/2020
T	Totals: 2,998 s y 941 ft					
Cadillac Av & Drake to		2020	335	0	5	11/13/2020
Т	Totals: 335 s y ft					
Cadillac Av & Mt Ver to		2020	141	0	5	11/13/2020
Т	Totals: 141 s y ft					
Camberwell Rd Harro	ow Av to Madison Park Av	2020	891	337	5	11/13/2020
Term	Se Of Harrow Av to Harrow Av	2020	714	218	5	11/13/2020
T	Totals: 1,605 s y 555 ft			<u></u>		
Camberwell Rd & Ha to		2020	243	0	5	10/13/2020
T	Totals: 243 s y ft					

Note: Year shown is Program Year.

Street Rehabilitation Program - Final Pave Date Report by Neighborhood

Class Legend: 0: Residential; 1: Expressways/Freeways; 2: Arterial State & Federal Highways; 3: Principal Arterials; 4: Minor Arterials; 5: Collectors

Sunday, January 21, 2024 Page 120 of 179

Oakley

Lane Miles in this community that have been final paved are approximately 27.5.

Street	Limits	Year	Area (sy)	Length	Class	Final Pave Date
Cardiff Av	Marburg Av to Ridge Av	2018	1,973	592	5	08/27/2018
	Totals: 1,973 s y 592 ft					
Celeron Av	Term W Of Sagola Pl to Sagola Pl	2018	384	157	5	08/28/2018
	Gilmore Av to Term E Of Gilmore Av	2022	744	288	5	10/17/2022
	Term W Of Gilmore Av to Gilmore Av	2022	698	263	5	10/17/2022
	Totals: 1,825 s y 708 ft	_				
Celeron Av & Gilmor	to	2018	215	0	5	08/28/2018
	Totals: 215 s y ft	_				
Claramont Av	Kilbourne Av to Marburg Av	2018	1,543	660	5	08/29/2018
	Totals: 1,543 s y 660 ft	_				
Claramont Av & Kilb	to	2018	239	0	5	09/06/2018
	Totals: 239 s y ft					
Club View Dr	Paxton Av to Brotherton Rd	2022	2,505	968	5	10/12/2022
	Totals: 2,505 s y 968 ft					
Country Club Pl	Term W Of Broadview Dr to Broadview Dr	2018	2,254	1,111	5	08/28/2018
	Totals: 2,254 s y 1,111 ft					
Country Club Pl & Br	to	2018	451	0	5	08/28/2018
	Totals: 451 s y ft					
Dee Al	Verne Av to Brownway Av	2019	409	306	7	09/17/2019
	Totals: 409 s y 306 ft					
Drake Av	Wasson Rd to Cadillac Av	2022	4,603	1,052	5	09/21/2022
	Cadillac Av to Madison Rd	2022	3,409	759	5	09/21/2022
	Totals: 8,012 s y 1,811 ft					
Drakewood Dr	Wasson Rd to Cadillac Av	2022	3,998	1,018	5	09/21/2022
	Cadillac Av to Madison Rd	2022	3,397	1,263	5	09/21/2022
	Totals: 7,395 s y 2,281 ft					
Duramed Dr	Rr Overpass to Highland Dr	2020	302	324	5	10/31/2020
	Totals: 302 s y 324 ft		·			

Note: Year shown is Program Year.

Street Rehabilitation Program - Final Pave Date Report by Neighborhood

Class Legend: 0: Residential; 1: Expressways/Freeways; 2: Arterial State & Federal Highways; 3: Principal Arterials; 4: Minor Arterials; 5: Collectors

Sunday, January 21, 2024 Page 121 of 179

Oakley

Lane Miles in this community that have been final paved are approximately 27.5.

Limits	Year	Area (sy)	Length	Class	Final Pave Date
Markbreit Av to Minot Av	2020	850	264	5	11/13/2020
Minot Av to Robertson Av	2020	3,545	1,100	5	11/13/2020
Totals: 4,395 s y 1,364 ft					
Term W Of Marburg Av to Marburg Av	2018	1,215	490	5	08/28/2018
Totals: 1,215 s y 490 ft					
Paxton Av to Term N Of Paxton Av	2022	2,147	815	5	09/22/2022
Totals: 2,147 s y 815 ft					
Celeron Av to Markbreit Av	2018	692	264	5	08/25/2018
Totals: 692 s y 264 ft					
Term W Of Marburg Av to Marburg Av	2018	1,110	495	5	08/28/2018
Totals: 1,110 s y 495 ft					
Orkney Av to Camberwell Rd	2022	2,500	968	5	10/12/2022
Totals: 2,500 s y 968 ft					
to	2020	263	0	5	10/13/2020
Totals: 263 s y ft					
Wasson Rd to Madison Rd	2022	4,635	1,440	5	10/10/2022
Totals: 4,635 s y 1,440 ft					
Wasson Rd to Cadillac Av	2022	3,006	876	4	09/22/2022
Cadillac Av to Seal St	2022	2,190	684	4	09/22/2022
Seal St to Markbreit Av	2022	2,574	774	4	09/22/2022
Totals: 7,769 s y 2,334 ft					
Paxton Av to Brotherton Rd	2022	2,413	934	5	09/22/2022
Totals: 2,413 s y 934 ft					
Claramont Av to Unnamed R/W	2018	523	203	5	09/06/2018
Unnamed R/W to Term N Of Kilbourne Av Split	2018	505	177	5	09/06/2018
Totals: 1,028 s y 380 ft					
Term S Of Brotherton Rd to Brotherton Rd	2018	1,339	468	5	08/24/2018
Totals: 1,339 s y 468 ft					
	Markbreit Av to Minot Av Minot Av to Robertson Av Totals: 4,395 s y 1,364 ft Term W Of Marburg Av to Marburg Av Totals: 1,215 s y 490 ft Paxton Av to Term N Of Paxton Av Totals: 2,147 s y 815 ft Celeron Av to Markbreit Av Totals: 692 s y 264 ft Term W Of Marburg Av to Marburg Av Totals: 1,110 s y 495 ft Orkney Av to Camberwell Rd Totals: 2,500 s y 968 ft to Totals: 263 s y ft Wasson Rd to Madison Rd Totals: 4,635 s y 1,440 ft Wasson Rd to Cadillac Av Cadillac Av to Seal St Seal St to Markbreit Av Totals: 7,769 s y 2,334 ft Paxton Av to Brotherton Rd Totals: 2,413 s y 934 ft Claramont Av to Unnamed R/W Unnamed R/W to Term N Of Kilbourne Av Split Totals: 1,028 s y 380 ft Term S Of Brotherton Rd to Brotherton Rd	Markbreit Av to Minot Av 2020 Minot Av to Robertson Av 2020 Totals: 4,395 s y 1,364 ft Term W Of Marburg Av to Marburg Av 2018 Totals: 1,215 s y 490 ft Paxton Av to Term N Of Paxton Av 2022 Totals: 2,147 s y 815 ft Celeron Av to Markbreit Av 2018 Totals: 692 s y 264 ft Term W Of Marburg Av to Marburg Av 2018 Totals: 1,110 s y 495 ft Orkney Av to Camberwell Rd 2022 Totals: 2,500 s y 968 ft to 2020 Totals: 2,500 s y 968 ft to 2020 Totals: 2,500 s y 968 ft to 2020 Totals: 2,63 s y ft Wasson Rd to Madison Rd 2022 Totals: 4,635 s y 1,440 ft Wasson Rd to Cadillac Av 2022 Seal St to Markbreit Av 2022 Totals: 7,769 s y 2,334 ft Paxton Av to Brotherton Rd 2022 Totals: 2,413 s y 934	Markbreit Av to Minot Av 2020 850 Minot Av to Robertson Av 2020 3,545 Totals: 4,395 s y 1,364 ft 1,215 Term W Of Marburg Av to Marburg Av 2018 1,215 Totals: 1,215 s y 490 ft 2022 2,147 Paxton Av to Term N Of Paxton Av 2022 2,147 Totals: 2,147 s y 815 ft 2018 692 Celeron Av to Markbreit Av 2018 692 2018 1,110 Totals: 692 s y 264 ft 2018 1,110	Markbreit Av to Minot Av	Markbreit Av to Minot Av 2020 850 264 5 Minot Av to Robertson Av 2020 3,545 1,100 5 Totals: 4,395 s y 1,364 ft Term W Of Marburg Av to Marburg Av 2018 1,215 490 5 Totals: 1,215 s y 490 ft 815 5 Paxton Av to Term N Of Paxton Av 2022 2,147 815 5 Totals: 2,147 s y 815 ft 815 ft 815 5 Celeron Av to Markbreit Av 2018 692 264 5 5 5 692 s y 264 ft 815 5 692 264 5 5 692 s y 264 ft 815 5 692 s y 264 ft 815 5 692 s y 264 ft 815 5 5 5 692 s y 264 ft 5 692 s y 264 ft 5 692 s y 264 ft 5 692 s y 268 ft 5 692 s y 268 ft 5 688 ft 5 688 ft </td

Note: Year shown is Program Year.

Street Rehabilitation Program - Final Pave Date Report by Neighborhood

Class Legend: 0: Residential; 1: Expressways/Freeways; 2: Arterial State & Federal Highways; 3: Principal Arterials; 4: Minor Arterials; 5: Collectors

Sunday, January 21, 2024 Page 122 of 179

Oakley

Lane Miles in this community that have been final paved are approximately 27.5.

Street	Limits	Year	Area (sy)	Length	Class	Final Pave Date
Madison Park Av	Orkney Av to Camberwell Rd	2022	2,102	791	5	10/12/2022
	Term W Of Orkney Av to Orkney Av	2022	218	82	5	10/12/2022
	Totals: 2,321 s y 873 ft					
Maplecrest Pl	Term W Of Marburg Av to Marburg Av	2018	1,368	531	5	08/28/2018
	Totals: 1,368 s y 531 ft					
Markbreit Av	Eileen Dr to Madison Rd	2018	5,067	1,355	4	08/29/2018
	Millsbrae Av to Eileen Dr	2018	1,070	273	4	08/29/2018
	Briggs Pl to Millsbrae Av	2018	1,719	444	4	08/29/2018
	Edwards Rd to Briggs Pl	2018	1,201	310	4	08/29/2018
	Sagola Pl to Taylor Av	2022	258	97	5	10/17/2022
	Gilmore Av to Sagola Pl	2022	1,138	438	5	10/17/2022
	Isabella Av to Gilmore Av	2022	2,381	846	5	10/17/2022
	Totals: 12,834 s y 3,763 ft					
Markbreit Av & Brig	g to	2018	223	0	5	08/29/2018
	Totals: 223 s y ft					
Markbreit Av & Eile	ee to	2018	286	0	5	08/29/2018
	Totals: 286 s y ft					
Markbreit Av & Mil	ls to	2018	324	0	5	08/29/2018
	Totals: 324 s y ft					
Michigan Av	Wasson Rd to Madison Rd	2018	1,210	453	5	08/31/2018
	Totals: 1,210 s y 453 ft					
Mt Vernon Av	Seal St to Term N Of Seal St	2019	1,802	488	5	05/15/2019
	Paxton Av to Cadillac Av	2020	2,160	666	5	11/13/2020
	Cadillac Av to Seal St	2020	2,207	682	5	11/13/2020
	Seal St to Term N Of Seal St	2020	1,802	488	5	11/13/2020
	Totals: 7,971 s y 2,324 ft					
Mt Vernon Av & Sea	al to	2020	179	0	5	11/13/2020
	Totals: 179 s y ft					
Oak Ln	Marburg Av to Term E Of Marburg Av	2018	1,296	509	5	08/28/2018
	Totals: 1,296 s y 509 ft					

Note: Year shown is Program Year.

Street Rehabilitation Program - Final Pave Date Report by Neighborhood

Class Legend: 0: Residential; 1: Expressways/Freeways; 2: Arterial State & Federal Highways; 3: Principal Arterials; 4: Minor Arterials; 5: Collectors

Sunday, January 21, 2024 Page 123 of 179

Oakley

Lane Miles in this community that have been final paved are approximately 27.5.

Street	Limits	Year	Area (sy)	Length	Class	Final Pave Da
Oak View Pl	Marburg Av to Term E Of Marburg Av	2018	1,117	483	5	08/29/2018
	Totals: 1,117 s y 483 ft					
Orkney Av	Orkney Ln to Harrow Av	2020	443	173	5	11/13/2020
	Harrow Av to Madison Park Av	2020	513	194	5	11/13/2020
	Totals: 957 s y 367 ft					
Orkney Ln	Ridge Av to Orkney Av	2020	236	74	5	11/13/2020
	Totals: 236 s y 74 ft					
Paxton Av	Isabella Av to Mt Vernon Av	2022	1,540	271	3	10/17/2023
	Mt Vernon Av to Ferdinand Pl	2022	2,532	445	3	10/17/2023
	Ferdinand Pl to Oak Park Pl	2022	5,880	1,123	3	10/17/2023
	Oak Park Pl to Taylor Av	2022	1,632	497	3	10/17/2023
	Taylor Av to Ballard Av	2022	1,082	330	3	10/17/2023
	Ballard Av to Marburg Av	2022	3,004	933	3	10/17/2023
	Marburg Av to Sherel Ln	2022	1,170	298	5	09/22/2022
	Sherel Ln to Pillars Dr	2022	739	186	5	09/22/2022
	Pillars Dr to Jora Ln	2022	764	192	5	09/22/2022
	Jora Ln to Club View Dr	2022	650	165	5	09/22/2022
	Club View Dr to Paxton Woods Dr	2022	825	264	5	09/22/2022
	Totals: 19,817 s y 4,704 ft					
Paxton Woods Dr	Paxton Av to Paxton Woods Ln	2022	1,402	536	5	09/22/2022
	Paxton Woods Ln to Term Ne Of Paxton Woods	2022	1,045	329	5	09/22/2022
	Totals: 2,446 s y 865 ft					
Paxton Woods Ln	Paxton Woods Dr to Brotherton Rd	2022	1,125	439	5	09/22/2022
	Totals: 1,125 s y 439 ft					
Pillars Dr	Paxton Av to Brotherton Rd	2022	2,446	898	5	10/11/2022
	Totals: 2,446 s y 898 ft					
Romana Pl	Eileen Dr to Madison Rd	2020	1,800	881		11/13/2020
	Totals: 1,800 s y 881 ft					
Sagola Pl	Celeron Av to Markbreit Av	2018	679	256	5	08/28/2018
	Totals: 679 s y 256 ft		<u> </u>			

Note: Year shown is Program Year.

Street Rehabilitation Program - Final Pave Date Report by Neighborhood

Class Legend: 0: Residential; 1: Expressways/Freeways; 2: Arterial State & Federal Highways; 3: Principal Arterials; 4: Minor Arterials; 5: Collectors

Sunday, January 21, 2024

Page 124 of 179

Oakley

Lane Miles in this community that have been final paved are approximately 27.5.

Street	Limits	Year	Area (sy)	Length	Class	Final Pave Date
Sherel Cir	Term W Of Sherel Ln to Sherel Ln	2022	362	154	5	10/11/2022
	Totals: 362 s y 154 ft					
Sherel Ln	Paxton Av to Sherel Cir	2022	1,592	613	5	10/17/2022
	Sherel Cir to Brotherton Rd	2022	508	190	5	10/17/2022
	Totals: 2,100 s y 803 ft					
Sterling Wy	Sterling Wy to Marburg Av	2018	1,180	517	5	08/28/2018
	Sterling Wy to Marburg Av	2018	1,166	510	5	08/28/2018
	Totals: 2,346 s y 1,027 ft					
Taylor Av	Paxton Av to Markbreit Av	2018	1,077	331	5	08/27/2018
	Markbreit Av to Madison Rd	2018	3,558	1,120	5	08/27/2018
	Totals: 4,635 s y 1,451 ft					
Taylor Av & Marl	kbre to	2018	367	0	5	08/27/2018
	Totals: 367 s y ft					
Woodland Av	Wasson Rd to Madison Rd	2022	2,244	698	5	09/21/2022
	Totals: 2,244 s y 698 ft					

Over-the-Rhine

Lane Miles in this community that have been final paved are approximately 9.2.

Street	Limits	Year	Area (sy)	Length	Class	Final Pave Date
13th St	Coral Al to Main St	2019	385	98	4	06/29/2020
	Clay St to Coral Al	2019	318	82	4	06/29/2020
	Brackett Al to Clay St	2019	305	82	4	06/29/2020
	Walnut St to Brackett Al	2019	356	95	4	06/29/2020
	Rodney Al to Walnut St	2019	385	106	4	06/29/2020
	Jackson St to Rodney Al	2019	234	66	4	06/29/2020
	Boots Al to Jackson St	2019	247	67	4	06/29/2020
	Vine St to Boots Al	2019	384	103	4	06/29/2020
	Vine St to Republic St	2019	554	175	4	06/29/2020
	Republic St to Baldwin Al	2019	263	78	4	06/29/2020
	Baldwin Al to Race St	2019	328	98	4	06/29/2020
	Totals: 3.758 s v 1.050		020	,,,	-	00/2//202

Note: Year shown is Program Year.

Street Rehabilitation Program - Final Pave Date Report by Neighborhood

Class Legend: 0: Residential; 1: Expressways/Freeways; 2: Arterial State & Federal Highways; 3: Principal Arterials; 4: Minor Arterials; 5: Collectors

Sunday, January 21, 2024

Page 125 of 179

Over-the-Rhine

Lane Miles in this community that have been final paved are approximately 9.2.

Street	Limits	Year	Area (sy)	Length	Class	Final Pave Date
14th St	Clay St to Main St	2018	334	177	5	10/25/2018
	Walnut St to Clay St	2018	367	176	5	10/25/2018
	Rodney Al to Walnut St	2018	231	107	5	10/25/2018
	Boots Al to Rodney Al	2018	385	181	5	10/25/2018
	Vine St to Boots Al	2019	220	109	5	10/25/2018
	Totals: 1,536 s y 750 ft					
15th St	Vine St to Parvis Al	0	332	97	5	06/15/2021
	Parvis Al to Republic St	0	272	81	5	06/15/2021
	Republic St to Goose Al	0	263	77	5	06/15/2021
	Goose Al to Race St	0	309	92	5	06/15/2021
	Race St to Comers Al	0	318	99	5	06/15/2021
	Comers Al to Pleasant St	0	246	72	5	06/15/2021
	Pleasant St to Osborn Al	0	240	71	5	06/15/2021
	Osborn Al to Elm St	0	366	106	5	06/15/2021
	Totals: 2,346 s y 695 ft					
Antique St & Main St	to	2019	457	0	5	09/23/2019
	Totals: 457 s y ft					
Atlas Al	Term E Of Freeman Av to Freeman Av	2018	360	291	7	07/06/2018
	Totals: 360 s v 291 ft	<u> </u>				
Central Pkwy & W Li	to	0	5,349	0	2	04/12/2018
	Totals: 5,349 s y ft		- ,	7		
Clay St	Central Pkwy to Wilkymacky Al	2019	512	238	7	06/29/2020
City St	Wilkymacky Al to 12th St	2019	142	76	7	06/29/2020
	Totals: 654 s y 314 ft				<u> </u>	
Clay St & E 14th St	to	2018	153	0	5	10/25/2018
	Totals: 153 s y ft	2010	100	· ·		10/20/2010
Cogswell Al	Orchard St to Plough Al	2019	84	118	7	08/25/2020
cogswell in	Totals: 84 s y 118 ft	2017	0.1	110		00/20/2020
E 12th St & Main St	to	0	188	0	5	11/07/2018
Lizardi & Manigi		v	100	U		11/0//2010
	Totals: 188 s y ft	_				

Note: Year shown is Program Year.

Street Rehabilitation Program - Final Pave Date Report by Neighborhood

Class Legend: 0: Residential; 1: Expressways/Freeways; 2: Arterial State & Federal Highways; 3: Principal Arterials; 4: Minor Arterials; 5: Collectors

Sunday, January 21, 2024 Page 126 of 179

Over-the-Rhine

Lane Miles in this community that have been final paved are approximately 9.2.

		ires iii tiiis	community	12200	C SCCII IIII	ar parta t	.r c upp	oximately >12
Street	Limits			Year	Area (sy)	Length	Class	Final Pave Date
E 13th St & Clay St	to			2019	236	0	5	06/29/2020
	Totals:	236 s y	ft	_				
E 13th St & Jackson S	to			2019	244	0	5	06/29/2020
	Totals:	244 s y	ft					
E 13th St & Main St	to			0	482	0	3	11/07/2018
	Totals:	482 s y	ft	_				
Freeman Av	Mcmicken Av to Atlas	Al		2018	114	50	5	07/06/2018
	Totals:	114 s y	50 ft	_				
Goetz Al	Orchard St to Plough	Al		2019	90	119	7	08/25/2020
	Totals:	90 s y	119 ft					
Green St	Race St to Pleasant St			0	610	182	5	07/20/2022
	Pleasant St to Clymer	Al		0	272	86	5	07/20/2022
	Clymer Al to Elm St			0	302	100	5	07/20/2022
	Totals:	1,183 s y	368 ft					
Hust Al	Frintz St to Sharp Al			0	738	319	7	05/17/2023
	Totals:	738 s y	319 ft	_				
Lang St & Mulberry	to			2019	339	0	5	09/23/2019
	Totals:	339 s y	ft		·	·		
Levi Al	Race St to Pleasant St		-	2020	162	205	7	05/12/2020
	Totals:	162 s y	205 ft	_				

Note: Year shown is Program Year.

Street Rehabilitation Program - Final Pave Date Report by Neighborhood

Class Legend: 0: Residential; 1: Expressways/Freeways; 2: Arterial State & Federal Highways; 3: Principal Arterials; 4: Minor Arterials; 5: Collectors

Sunday, January 21, 2024 Page 127 of 179

Over-the-Rhine

Lane Miles in this community that have been final paved are approximately 9.2.

Street	Limits	Year	Area (sy)	Length	Class	Final Pave Dat
Liberty St	Cogswell Al to Sycamore St	2020	715	92	2	04/26/2021
	Hughes St to Cogswell Al	2020	536	70	2	04/26/2021
	Moth Al to Hughes St	2020	562	72	2	04/26/2021
	Mcmicken Av to Moth Al	2020	578			04/26/2021
	Walnut St to Mcmicken Av	2020	2,950	372	2	04/26/2021
	Moore St to Walnut St	2020	1,611	203	2	04/26/2021
	Vine St to Moore St	2020	342	44	2	04/26/2021
	Parvis Al to Republic St	2020	200	24	2	04/12/2021
	Republic St to Goose Al	2020	481	63	2	04/12/2021
	Goose Al to Race St	2020	652	82	2	04/12/2021
	Race St to Pleasant St	2020	1,223	153	2	04/12/2021
	Pleasant St to Elm St	2020	1,060	133	2	04/12/2021
	Elm St to Logan St	2020	1,651	212	2	10/24/2020
	Vine St to Parvis Al	2020	623	75	2	04/12/2021
	Totals: 13,184 s y 1,595 ft					
Loth St & Mulberry S	to	2019	284	0	5	09/23/2019
	Totals: 284 s y ft					
Main St	12th St to Grear Al	0	414	99	3	11/07/2018
	Grear Al to 13th St	0	382	95	3	11/07/2018
	13th St to Woodward St	0	694	162	3	11/07/2018
	Woodward St to 14th St	0	860	192	3	11/07/2018
	14th St to Orchard St	0	506	110	3	11/07/2018
	Orchard St to Melindy St	0	410	88	3	11/07/2018
	Melindy St to Liberty St	0	408	60	4	11/07/2018
	Mcmicken Av to Schiller St	0	840	233	4	06/15/2018
	Clifton Av to Peete St	0	459	133	5	06/15/2018
	Peete St to Antique St	0	305	91	5	06/15/2018
	Totals: 5,278 s y 1,263 ft					
Main St & E 14th St	to	0	725	0	5	11/07/2018
	Totals: 725 s y ft	·				

Note: Year shown is Program Year.

Street Rehabilitation Program - Final Pave Date Report by Neighborhood

Class Legend: 0: Residential; 1: Expressways/Freeways; 2: Arterial State & Federal Highways; 3: Principal Arterials; 4: Minor Arterials; 5: Collectors

Sunday, January 21, 2024 Page 128 of 179

Over-the-Rhine

Lane Miles in this community that have been final paved are approximately 9.2.

Street	Limits			Year	Area (sv)	Length	Class	Final Pave Date
Main St & Melindy St	to			0	150	0	5	11/07/2018
	Totals:	150 s y	ft	, ,		-		
Main St & Orchard St	to			0	307	0	5	11/07/2018
	Totals:	307 s y	ft		1			
Main St & Woodward	to			0	269	0	5	11/07/2018
	Totals:	269 s y	ft					
Mulberry St	Antique St to Sycamor	e St		2019	1,385	364	5	09/23/2019
	Lang St to Antique St			2019	813	288	5	09/23/2019
	Sharp Al to Lang St			2019	1,293	300	5	09/23/2019
	Frintz St to Sharp Al			2019	1,489	331	5	09/23/2019
	Rice St to Frintz St			2019	3,227	721	5	09/23/2019
	Loth St to Rice St			2019	785	179	5	09/23/2019
	Vine St to Loth St			2019	754	173	5	09/23/2019
	Totals:	9,746 s y	2,356 ft					
Mulberry St & Rice S	to			2019	266	0	5	09/23/2019
	Totals:	266 s y	ft					
Pleasant St	14th St to 15th St			0	722	380	5	06/15/2021
	15th St to Liberty St			0	991	526	5	06/15/2021
	Liberty St to Levi Al			0	317	167	5	06/15/2021
	Levi Al to Green St			0	263	140	5	06/15/2021
	Green St to Glass Al			0	524	273	5	06/15/2021
	Glass Al to Elder St			0	178	89	5	06/15/2021
	Totals:	2,994 s y	1,575 ft					
Plough Al	Goetz Al to Cogswell	Al		2019	366	193	7	08/25/2020
	Totals:	366 s y	193 ft					
Vine St	15th St to Liberty St			0	879	200	2	05/19/2022
	Totals:	879 s y	200 ft					
W 13th St & Republic	to			2019	183	0	5	06/29/2020
	Totals:	183 s y	ft					

Note: Year shown is Program Year.

Street Rehabilitation Program - Final Pave Date Report by Neighborhood

Class Legend: 0: Residential; 1: Expressways/Freeways; 2: Arterial State & Federal Highways; 3: Principal Arterials; 4: Minor Arterials; 5: Collectors

Sunday, January 21, 2024 Page 129 of 179

Lane Miles in this community that have been final paved are approximately 9.2.

Street	Limits			Year	Area (sy)	Length	Class	Final Pave Date
W Liberty St & Logan	to			2020	620	0	5	10/24/2020
	Totals	620 s v	ft					

Paddock Hills

Lane Miles in this community that have been final paved are approximately 3.1.

Street	Limits	Year	Area (sy)	Length	Class	Final Pave Date
Avon Dr	Reading Ln to Reading Rd	2020	691	331	5	10/01/2020
,	Paddock Hills Dr to Reading Ln	2020	1,514	697	5	10/01/2020
	Term Nw Of Paddock Hills Dr to Paddock Hills D	2020	2,089	920	5	10/01/2020
	Totals: 4,294 s y 1,948 ft					
Avon Dr & Paddock	to	2019	229	0	5	08/13/2020
	Totals: 229 s y ft					
Barbara Pl	Clearbrook Dr to Term N Of Clearbrook Dr	2018	479	110	5	07/09/2018
	Totals: 479 s y 110 ft					
Barbara Pl & Clearbr	to	2018	324	0	5	07/09/2018
·	Totals: 324 s y ft					
Bristol Ln	Westminster Dr to Term N Of Westminster Dr	2018	1,486	611	5	07/10/2018
	Totals: 1,486 s y 611 ft					
Clearbrook Dr	Barbara Pl to Paddock Rd	2018	1,735	614	5	07/09/2018
	Totals: 1,735 s y 614 ft					
Egan Ct	Term W Of Paddock Rd to Paddock Rd	2018	923	307	5	07/09/2018
	Totals: 923 s y 307 ft					
Mcneil Av	CinclNor Corpline to Term N Of Corpline	2018	1,011	442	5	07/10/2018
·	Totals: 1,011 s y 442 ft					
Paddock Hills Av	Paddock Hills Dr to Term E Of Paddock Hills Dr	2020	1,204	328	5	10/15/2020
	Paddock Ln to Paddock Hills Dr	2020	2,027	764	5	10/15/2020
	Paddock Rd to Paddock Ln	2020	503	152	5	10/15/2020
	Totals: 3,734 s y 1,244 ft					
Paddock Hills Dr	Paddock Hills Av to Avon Dr	2019	623	276	5	08/13/2020
	Avon Dr to Westminster Dr	2019	591	258	5	08/13/2020
	Totals: 1,213 s y 534 ft					

Note: Year shown is Program Year.

Street Rehabilitation Program - Final Pave Date Report by Neighborhood

Class Legend: 0: Residential; 1: Expressways/Freeways; 2: Arterial State & Federal Highways; 3: Principal Arterials; 4: Minor Arterials; 5: Collectors

Sunday, January 21, 2024 Page 130 of 179

Paddock Hills

Lane Miles in this community that have been final paved are approximately 3.1.

			0 20011 1111	m purou i	F	101111111111111111111111111111111111111
Street	Limits	Year	Area (sy)	Length	Class	Final Pave Date
Perth Ln	Westminster Dr to Term N Of Westminste	r Dr 2018	956	374	5	07/10/2018
	Totals: 956 s y 374 f	t				
Reading Ln	Avon Dr to Term N Of Avon Dr	2019	979	329	5	08/13/2020
	Totals: 979 s y 329 f	t				
Stratford Pl	Paddock Rd to Term E Of Paddock Rd	2020	1,058	388	5	10/01/2020
	Totals: 1,058 s y 388 f	t				

Pendleton

Lane Miles in this community that have been final paved are approximately 2.5.

Street	Limits	Year	Area (sy)	Length	Class	Final Pave Date
Broadway & E Libert	to	2020	354	0		11/09/2020
	Totals: 354 s y ft					
E Liberty St & Sycam	to	2018	1,404	0	3	10/05/2018
	Totals: 1,404 s y ft					
Liberty Hill	Liberty St to Liberty Hill	2020	489	253		11/09/2020
	Totals: 489 s y 253 ft					
Liberty Hill & Mansfi	to	2020	461	0	3	11/07/2020
	Totals: 461 s y ft					
Liberty St	Von Seggern Al to Mansfield St	2020	841	107	2	11/09/2020
	Sycamore St to Von Seggern Al	2020	306	39	2	11/09/2020
	Mansfield St to Liberty St	2020	745			11/09/2020
	Mansfield St to Bunker Al	2020	417			11/09/2020
	Bunker Al to Liberty St	2020	276			11/09/2020
	Liberty St to Liberty Hill	2020	2,406	1,367	2	11/09/2020
	Liberty Hill to Turn Accs	2020	295		2	11/09/2020
	Liberty Hill to Turn Accs	2020	289		2	11/09/2020
	Turn Accs to Turn Accs	2020	458	1,367	2	11/09/2020
	Turn Accs to Turn Accs	2020	468	1,367	2	11/09/2020
	Turn Accs to Reading Rd	2020	2,463	1,367	2	11/09/2020
	Turn Accs to Reading Rd	2020	2,730	1,367	2	11/09/2020
	Totals: 11,695 s y 6,981 ft					

Note: Year shown is Program Year.

Street Rehabilitation Program - Final Pave Date Report by Neighborhood

Class Legend: 0: Residential; 1: Expressways/Freeways; 2: Arterial State & Federal Highways; 3: Principal Arterials; 4: Minor Arterials; 5: Collectors

Sunday, January 21, 2024 Page 131 of 179

Pleasant Ridge

Lane Miles in this community that have been final paved are approximately 21.1.

Street	Limits	Year	Area (sy)	Length	Class	Final Pave Date
Abbottsford Av	Knight Av to Term Ne Of Knight Av	2020	459	189	5	10/02/2020
110000001014111	Term Sw Of Knight Av to Knight Av	2020	640	263	5	10/02/2020
	Totals: 1,098 s y 452 ft	2020	0.0	200		10/02/2020
Abelia Ct	Ashwood Dr to Term Nw Of Ashwood Dr	2018	483	111	5	09/06/2018
	Totals: 483 s y 111 ft				-	
Abelia Ct & Ashwood	to	2018	251	0	5	09/06/2018
	Totals: 251 s y ft			<u> </u>		
Arrow Av	Grand Vista Av to Dryden Av	2020	1,042	394	5	10/02/2020
	Woodmont Av to Grand Vista Av	2020	1,686	619	5	10/02/2020
	Totals: 2,728 s y 1,013 ft					
Ashwood Dr	Abelia Ct to Pandora Av	2018	817	295	5	09/06/2018
	Pandora Av to Abelia Ct	2018	2,498	1,022	5	09/07/2018
	Totals: 3,315 s y 1,317 ft					_
Ashwood Dr & Pando	to	2018	693	0	5	09/07/2018
	Totals: 693 s y ft					
Beredith Pl	Delphos Av to Kincaid Rd	2020	1,195	499	5	10/31/2020
	Ridge Av to Delphos Av	2020	1,254	530	5	10/31/2020
	Totals: 2,449 s y 1,029 ft					
Carthage Ct	Seymour Av to Term N Of Seymour Av	2019	4,337	1,051	5	09/20/2019
	Totals: 4,337 s y 1,051 ft					
Delphos Av	Harvest Av to Beredith Pl	2020	1,206	447	5	10/31/2020
	Totals: 1,206 s y 447 ft					
Douglas Ter	Marmion Ln to Lester Rd	2020	506	191	4	10/15/2020
	Doerger Ln to Marmion Ln	2020	869	329	4	10/15/2020
	Glengate Ln to Doerger Ln	2020	213	78	4	10/15/2020
	Langdon Farm Rd to Glengate Ln	2020	473	177	4	10/15/2020
	Totals: 2,060 s y 775 ft					

Note: Year shown is Program Year.

Street Rehabilitation Program - Final Pave Date Report by Neighborhood

Class Legend: 0: Residential; 1: Expressways/Freeways; 2: Arterial State & Federal Highways; 3: Principal Arterials; 4: Minor Arterials; 5: Collectors

Sunday, January 21, 2024 Page 132 of 179

Pleasant Ridge

Lane Miles in this community that have been final paved are approximately 21.1.

Street	Limits	Year	Area (sy)	Length	Class	Final Pave Date	
Dryden Av	Woodford Rd to Orion Av	2020	916	351	5	10/02/2020	
	Orion Av to Arrow Av	2020	786	303	5	10/02/2020	
	Arrow Av to Grand Vista Av	2020	2,822	1,146	5	10/02/2020	
	Totals: 4,523 s y 1,800 ft	_					
Grand Vista Av	Montgomery Rd to Parkman Pl	2020	1,176	359	5	10/02/2020	
	Parkman Pl to Term N Of Parkman Pl	2020	7,795	2,948	5	10/02/2020	
	Totals: 8,972 s y 3,307 ft						
Harvest Av	Delphos Av to Kincaid Rd	2020	1,049	420	5	10/31/2020	
	Ridge Av to Delphos Av	2020	763	296	5	10/31/2020	
	Totals: 1,812 s y 716 ft						
Kincaid Rd	Montgomery Rd to Harvest Av	2020	3,021	924	5	10/31/2020	
	Harvest Av to Beredith Pl	2020	1,485	455	5	10/31/2020	
	Beredith Pl to Ambr Cinc Corpline	2020	307	117	5	10/31/2020	
	Totals: 4,812 s y 1,496 ft	_					
Knight Av	Abbottsford Av to Montgomery Rd	2020	596	235	5	10/02/2020	
	Term N Of Abbottsford Av to Abbottsford Av	2020	2,368	935	5	10/02/2020	
	Totals: 2,965 s y 1,170 ft						
Langdon Farm Rd	Fairway Dr to Montgomery Rd	2021	4,471	1,031	2	08/29/2022	
	Tulane Rd to Fairway Dr	2021	1,021	240	2	08/29/2022	
	Fernview Av to Tulane Rd	2021	3,613	832	2	08/29/2022	
	Ridgeacres Dr to Fernview Av	2021	3,106	718	2	08/29/2022	
	Yosemite Dr to Ridgeacres Dr	2021	984	226	2	08/29/2022	
	Hammel Av to Yosemite Dr	2021	1,093	252	2	08/29/2022	
	Graceland Av to Hammel Av	2021	1,212	278	2	08/29/2022	
	Mayflower Av to Graceland Av	2021	1,284	291	2	08/29/2022	
	Elbrook Av to Mayflower Av	2021	1,197	271	2	08/29/2022	
	Farmdale Rd to Elbrook Av	2021	1,493	336	2	08/29/2022	
	Wiehe Rd to Farmdale Rd	2021	1,630	341	2	08/29/2022	
	Totals: 21,103 s y 4,816 ft	=					

Note: Year shown is Program Year.

Street Rehabilitation Program - Final Pave Date Report by Neighborhood

Class Legend: 0: Residential; 1: Expressways/Freeways; 2: Arterial State & Federal Highways; 3: Principal Arterials; 4: Minor Arterials; 5: Collectors

Sunday, January 21, 2024 Page 133 of 179

Pleasant Ridge

Lane Miles in this community that have been final paved are approximately 21.1.

Langdon Farm Rd & to 2019 659 Totals: 659 s y ft	0 5 32 2 01 2	11/29/2019
		11/29/2019
Montgomery Rd Cypress Wy to Bosworth Pl 2019 1,014 1	11 2	11/2//201/
Bosworth Pl to Grover Hill Av 2019 2,136 3	1 4	11/29/2019
Grover Hill Av to Lysle Ln 2019 931 1	70 2	11/29/2019
Lysle Ln to Knight Av 2019 1,781 3	27 2	11/29/2019
Knight Av to Lawndale Av 2019 446	32 2	11/29/2019
Lawndale Av to Oakleaf Av 2019 1,388 2	58 2	11/29/2019
Oakleaf Av to Colonial Ridge Ct 2019 1,542 2	32 2	11/29/2019
Colonial Ridge Ct to Tulane Rd 2019 1,315 2	10 2	11/29/2019
Tulane Rd to Fairway Dr 2019 1,271 2	29 2	11/29/2019
Fairway Dr to Douglas Ter 2019 1,277 2	31 2	11/29/2019
	77 2	11/29/2019
Lester Rd to Losantiville Av 2019 3,916 7	25 2	04/27/2020
Losantiville Av to Ridge Av 2019 2,060 3	32 2	04/27/2020
Ridge Av to Webbland Pl 2019 1,485 2	57 2	04/27/2020
Webbland Pl to Kincaid Rd 2019 1,457 2	66 2	04/27/2020
Kincaid Rd to Woodmont Av 2019 931 1	70 2	04/27/2020
Woodmont Av to Grand Vista Av 2019 2,442 4	17 2	04/27/2020
Grand Vista Av to Orchard Ln 2019 4,975 9	12 2	04/27/2020
Totals: 35,119 s y 6,438 ft		
Montgomery Rd & Bo to 2019 555	0 2	11/29/2019
Totals: 555 s y ft		
Montgomery Rd & Cy to 2019 441	0 2	11/29/2019
Totals: 441 s y ft		
Montgomery Rd & Do to 2019 407	0 5	11/29/2019
Totals: 407 s y ft		
Montgomery Rd & Fa to 2019 451	0 5	11/29/2019
Totals: 451 s y ft		

Note: Year shown is Program Year.

Street Rehabilitation Program - Final Pave Date Report by Neighborhood

Class Legend: 0: Residential; 1: Expressways/Freeways; 2: Arterial State & Federal Highways; 3: Principal Arterials; 4: Minor Arterials; 5: Collectors

Sunday, January 21, 2024 Page 134 of 179

Pleasant Ridge

Lane Miles in this community that have been final paved are approximately 21.1.

Street I	Limits	ie Miles ili tilis col		Year		Length		Final Pave Date
						Ü		
Montgomery Rd & Gr		266	e,	2019	366	0	5	04/27/2020
77 . 710.0	Totals:	366 s y	ft	2010				11/00/0010
Montgomery Rd & Gr				2019	327	0	5	11/29/2019
	Totals:	327 s y	ft					
Montgomery Rd & Ki				2019	469	0	5	04/27/2020
	Totals:	469 s y	ft		, ,			
Montgomery Rd & K	to			2019	386	0	5	11/11/2019
	Totals:	386 s y	ft					
Montgomery Rd & La	to			2019	391	0	5	11/29/2019
	Totals:	391 s y	ft					
Montgomery Rd & Le	to			2019	756	0	5	04/27/2020
	Totals:	756 s y	ft					
Montgomery Rd & Lo	to			2019	657	0	4	04/27/2020
	Totals:	657 s y	ft					
Montgomery Rd & Ly	to	•		2019	541	0	5	11/29/2019
	Totals:	541 s y	ft	II.	1			
Montgomery Rd & Oa	to	<u>, </u>		2019	428	0	5	11/29/2019
	Totals:	428 s y	ft			<u> </u>		
Montgomery Rd & Ri				2019	1,051	0	2	04/27/2020
nionigomory ita ev ita	Totals:	1,051 s y	ft		1,001	- U		V 112112020
Montgomery Rd & Sil		1,001 0 3		2019	743	0	5	11/29/2019
wonigonici y ita ee sii	Totals:	743 s v	ft	2017	740	V		11/2//201/
Montgomery Rd & S	to	740 5 3	10	2019	527	0	5	11/29/2019
Wontgomery Ru & S	Totals:	527 s y	ft	2017	321	U		11/2//2017
Montgomery Rd & Tu		341 S Y	п	2019	458	0	5	11/29/2019
Monigonici y Ku & Tu	Totals:	459 c v	ft	2019	430	U	3	11/29/2019
M D.1.0 XX		458 s y	11	2010	215			04/25/2020
Montgomery Rd & W		215	C4	2019	315	0	5	04/27/2020
	Totals:	315 s y	ft					

Note: Year shown is Program Year.

Street Rehabilitation Program - Final Pave Date Report by Neighborhood

Class Legend: 0: Residential; 1: Expressways/Freeways; 2: Arterial State & Federal Highways; 3: Principal Arterials; 4: Minor Arterials; 5: Collectors

Sunday, January 21, 2024 Page 135 of 179

Pleasant Ridge

Lane Miles in this community that have been final paved are approximately 21.1.

	Lane wines in this community to			_		
Street	Limits	Year	Area (sy)	Length	Class	Final Pave Date
Montgomery Rd & W	to	2019	297	0	5	04/27/2020
	Totals: 297 s y ft					
Norham Av & Pandor	to	2018	214	0	5	09/07/2018
	Totals: 214 s y ft					
Orion Av	Grand Vista Av to Dryden Av	2020	1,087	391	5	10/02/2020
	Woodmont Av to Grand Vista Av	2020	1,576	593	5	10/02/2020
	Ridge Av to Woodmont Av	2020	2,140	804	5	10/02/2020
	Totals: 4,803 s y 1,788 ft					
Orion Av & Woodmo	to	2018	223	0	5	09/06/2018
	Totals: 223 s y ft					
Pandora Av	Ashwood Dr to Ashwood Dr	2018	1,554	560	5	09/07/2018
	Ashwood Dr to Norham Av	2018	1,003	346	5	09/07/2018
	Norham Av to Woodford Rd	2018	2,696	1,059	5	09/07/2018
	Totals: 5,253 s y 1,965 ft					
Ridge Av	Corp Line to Acomb Av	0	148	0	2	09/30/2019
	Totals: 148 s y ft					
Ridgeacres Dr	Langdon Farm Rd to CinclGolfmn Corpline	2020	498	193	5	10/02/2020
	Totals: 498 s y 193 ft					
Tanner Av	Marryat Av to Delmar Av	2020	1,072	495	5	10/02/2020
	Delmar Av to Term N Of Delmar Av	2020	496	226	5	10/02/2020
	Totals: 1,568 s y 721 ft					
Woodmont Av	Woodford Rd to Orion Av	2018	886	346	5	09/06/2018
	Orion Av to Arrow Av	2018	761	303	5	09/06/2018
	Arrow Av to Montgomery Rd	2018	760	291	5	09/06/2018
	Totals: 2,407 s y 940 ft					
Woodmont Av & Arro	to	2018	157	0	5	09/06/2018
	Totals: 157 s y ft					
Yosemite Dr	Langdon Farm Rd to Cinc Golfmn Corpline	2020	450	178	5	10/02/2020
	Totals: 450 s y 178 ft		<u> </u>			
	•					

Note: Year shown is Program Year.

Street Rehabilitation Program - Final Pave Date Report by Neighborhood

Class Legend: 0: Residential; 1: Expressways/Freeways; 2: Arterial State & Federal Highways; 3: Principal Arterials; 4: Minor Arterials; 5: Collectors

Sunday, January 21, 2024 Page 136 of 179

Queensgate

Lane Miles in this community that have been final paved are approximately 18.3.

Street	Limits	Year	Area (sy)	Length	Class	Final Pave Da
6th St	Ft Wshngtn Wb To W 6th Wb St Ramp to 6th W	2019	3,144	562	2	04/28/2020
	Totals: 3,144 s y 562 ft					
8th St	Linn St to Freeman Av	2019	8,834	763	2	06/23/2020
	Freeman Av to Carr St	2019	3,567	285	2	06/23/2020
	Carr St to Dalton Av	2019	4,383	419	2	06/23/2020
	Dalton Av to Mclean Av	2019	5,375	487	2	06/23/2020
	8th St To I-75 Sb Exwy Ramp to Linn St	2019	2,149	554	2	06/23/202
	Totals: 24,308 s y 2,508 ft					
Freeman Av	Mehring Wy to Sargent St	2019	779	109	3	07/02/202
	Sargent St to Freeman Av to W 6th EB St Ramp	2019	3,083	474	3	07/02/202
	6th Wb St to 8th St	2019	3,657	454	3	07/02/202
	8th St to Gest St	2019	8,257	754	3	07/02/202
	Sargent St to 6th Eb St To Freeman Av Ramp	2019	1,581	474	3	07/02/202
	Freeman Av To W 6th Eb St Ramp to Freeman A	2019	1,585	474	3	07/02/202
	Totals: 18,942 s y 2,739 ft					
Freeman Av & Sa	argen to	2019	820	0	3	07/02/202
	Totals: 820 s y ft					
Gest Eb St	Gest Wb St to Gest Eb St To Linn St Ramp	2019	4,128	1,629	3	07/01/202
	Totals: 4,128 s y 1,629 ft					
Gest Eb St To Lin	nn St Gest Eb St to Gest Wb St To Linn St Ramp	2019	666	341	6	07/01/202
	Totals: 666 s y 341 ft					
Gest St	Linn St to 5th St	2019	2,084	352	3	07/01/202
	5th St to 6th St	2019	2,258	388	3	07/01/202
	6th St To Gest St Ramp to 8th St To Gest St Ram	2019	2,853	304	3	07/01/202
	Gest Eb St to Winchell Av	2019	3,660	447	3	07/01/202
	I-75 Sb Exwy To Gest St Ramp to Western Av	2019	674	72	3	07/01/202
	Western Av to Dalton Av	2019	5,870	913	3	07/01/202
	6th St to 6th St To Gest St Ramp	2019	1,140	104	3	07/01/202
	Totals: 18,539 s y 2,580 ft					

Note: Year shown is Program Year.

Street Rehabilitation Program - Final Pave Date Report by Neighborhood

Class Legend: 0: Residential; 1: Expressways/Freeways; 2: Arterial State & Federal Highways; 3: Principal Arterials; 4: Minor Arterials; 5: Collectors

Sunday, January 21, 2024 Page 137 of 179

Queensgate

Lane Miles in this community that have been final paved are approximately 18.3.

Street	Limits			Year	Area (sy)	Length	Class	Final Pave Date
Gest St & Linn St	to			2019	3,272	0	4	07/01/2020
	Totals:	3,272 s y	ft					
Gest St & W 3rd St	to			2019	351	0	4	07/01/2020
-	Totals:	351 s y	ft					
Gest St & W 5th St	to			2019	902	0	5	07/01/2020
	Totals:	902 s y	ft					
Gest St & W 6th St	to			2019	949	0	5	07/01/2020
	Totals:	949 s y	ft					
Gest St To W 7th St R	Gest St to W 7th St			2019	1,173	526	2	04/28/2020
	Totals:	1,173 s y	526 ft					
Gest Wb St	Gest Eb St to Gest W	b St To Linn	St Ramp	2019	1,639	541	3	07/01/2020
	Gest Eb St to Gest Eb	St		2019	2,848	1,035	3	07/01/2020
	Totals:	4,487 s y	1,576 ft					
Gest Wb St To Linn S	Gest St to Linn St			2019	901	443	6	07/01/2020
	Totals:	901 s y	443 ft	_				
Liberty St	Winchell Av to Weste	rn Av		2020	1,643	66	2	10/21/2020
	Western Av to Dalton	Av		2020	5,454	881	3	10/21/2020
	Totals:	7,097 s y	947 ft	<u> </u>				
Linn St	Dalton Av to 8th St			2019	6,330	639	3	06/29/2020
	Gest St to Court St			2019	2,565	141	3	06/29/2020
	Totals:	8,895 s y	780 ft					
Mehring Wy	Carr St to Harriet St			2019	1,948	537	5	07/01/2020
	Totals:	1,948 s y	537 ft					
W 6th St To Gest St R	6th St to Gest St Ram	р		2019	2,029	664	6	07/01/2020
	Totals:	2,029 s y	664 ft					
W 7th St	W 7th St to Gest St R	amp to 8th S	t	2019	2,890	1,053	6	04/28/2020
	Totals:	2,890 s y	1,053 ft					
W Mehring Wy & Ha	to			2019	428	0	5	07/01/2020
	Totals:	428 s y	ft					

Note: Year shown is Program Year.

Street Rehabilitation Program - Final Pave Date Report by Neighborhood

Class Legend: 0: Residential; 1: Expressways/Freeways; 2: Arterial State & Federal Highways; 3: Principal Arterials; 4: Minor Arterials; 5: Collectors

Sunday, January 21, 2024 Page 138 of 179

	170	ine mines cou	inica moni	1/1/2010	10 12/3	1/2023 6	ire appi	UAIII	1attly 020.2.	
Queensgate	Lane Miles in this community that have been final paved are approximately 18.3									
	Street	Limits			Year	Area (sy)	Length	Class	Final Pave Date	
	Western Av & Gest St	to			2019	1,480	0	3	07/01/2020	
		Totals:	1,480 s y	ft						
Riverside	Lane Miles in this community that have been final paved are approximately 32.7.									
	Street	Limits			Year	Area (sy)	Length	Class	Final Pave Date	
	Maag St	River Rd to Baum	er St		2020	196	101	5	10/23/2020	
		Totals:	196 s y	101 ft	_ .					
	Mcwilliams St & Rive	to			2022	539	0	2	11/04/2022	
		Totals:	539 s y	ft	_					
	Pattison Av	Tyler St to Bowdit	tch St		2020	729	429	5	10/23/2020	
		Bowditch St to Te	rm W Of Pattiso	n Av Split	2020	548	278	5	10/23/2020	
		Totals:	1,277 s y	707 ft	_					

Note: Year shown is Program Year.

Street Rehabilitation Program - Final Pave Date Report by Neighborhood

Class Legend: 0: Residential; 1: Expressways/Freeways; 2: Arterial State & Federal Highways; 3: Principal Arterials; 4: Minor Arterials; 5: Collectors

Sunday, January 21, 2024

Page 139 of 179

Riverside

Lane Miles in this community that have been final paved are approximately 32.7.

	Lane Miles in this comr	munity th	nat have	been final	paved ar	e appr	oximately 32.7
Street	Limits		Year	Area (sy)	Length	Class	Final Pave Date
River Rd	Mt Echo Dr to River Rd		2018	1,878	2,373	5	09/07/2018
	Ingalls St to Lilienthal St		2022	2,169	409	2	11/04/2022
	Lilienthal St to Idaho St		2022	2,636	441	2	11/04/2022
	Idaho St to Leland Av		2022	2,494	466	2	11/04/2022
	Leland Av to Wisconsin Av		2022	1,352	219	2	11/04/2022
	Wisconsin Av to Baurichter St		2022	2,497	440	2	11/04/2022
	Baurichter St to Edgar St		2022	8,276	1,497	2	11/04/2022
	Edgar St to Mcginnis Av	2022	5,829	1,058	2	11/04/2022	
	Barkley Av to Access Rd	2022	7,222	1,281	2	11/04/2022	
	Access Rd to Maag St	2022	2,220	410	2	11/04/2022	
	Maag St to Anderson Ferry Rd	2022	19,671	3,343	2	11/04/2022	
	Hillside Av to Ingalls St	2022	4,837	874	2	11/04/2022	
	Illinois Av to Hillside Av		2022	12,707	2,682	2	11/04/2022
	Mcginnis Av to River Road Accs		2022	721	1,435	2	11/04/2022
	River Road Accs to Tyler St		2022	3,557	1,435	2	11/04/2022
	Tyler St to Barkley Av		2022	1,668	1,435	2	11/04/2022
	Fairbanks Av to Stefan Cremer Ln	nks Av to Stefan Cremer Ln			897	2	11/04/2022
	Stefan Cremer Ln to Illinois Av		2022	537	897	2	11/04/2022
	Anderson Ferry Rd to Cathcart St	2023	3,070	573	2	11/09/2023	
	Cathcart St to Fenimore St	2023	4,326	786	2	11/09/2023	
	Fenimore St to Stille Dr	2023	38,307	6,715	2	11/09/2023	
	Stille Dr to Wocher Av		2023	14,125	2,597	2	11/09/2023
	Darby Rd to Bender Rd		2023	26,828	4,775	2	11/09/2023
	Totals: 171,963 s y 37,03	8 ft					·
River Rd & Access Rd	to		2022	387	0	2	11/04/2022
	Totals: 387 s y	ft		· '			
River Rd & Anderson	=		2022	1,286	0	2	11/04/2022
	Totals: 1,286 s y	ft	,	, , , , , , , ,	- 1		
River Rd & Barkley A	, , , , , , , , , , , , , , , , , , ,		2022	1,408	0	2	11/04/2022
	Totals: 1,408 s y	ft		_,	· ·		· v
	_, _, _, _, _, _,						

Note: Year shown is Program Year.

Street Rehabilitation Program - Final Pave Date Report by Neighborhood

Class Legend: 0: Residential; 1: Expressways/Freeways; 2: Arterial State & Federal Highways; 3: Principal Arterials; 4: Minor Arterials; 5: Collectors

Sunday, January 21, 2024 Page 140 of 179

Riverside

Lane Miles in this community that have been final paved are approximately 32.7.

S		Lane Mines in this	Commun	-		_		
Street I	Limits			Year	Area (sy)	Length	Class	Final Pave Date
River Rd & Bender R 1	to			2023	891	0	2	11/09/2023
	Totals	: 891 s y	ft					
River Rd & Cathcart 1	to			2023	559	0	5	11/09/2023
	Totals	: 559 s y	ft					
River Rd & Darby Rd	to			2023	2,264	4,775	2	11/09/2023
	Totals	: 2,264 s y	4,775 ft					
River Rd & Edgar St	to			2022	562	0	2	11/04/2022
	Totals	: 562 s y	ft					
River Rd & Fenimore t	to			2023	289	0	5	11/09/2023
	Totals	: 289 s y	ft					
River Rd & Hillside A 1	to			2022	715	0	2	11/04/2022
	Totals	715 s y	ft					
River Rd & Idaho St	to			2022	527	0	2	11/04/2022
	Totals	527 s y	ft	·				
River Rd & Illinois Av 1	to	•		2022	299	0	2	11/04/2022
	Totals	: 299 s y	ft					
River Rd & Ingalls St	to	*		2022	507	0	2	11/04/2022
	Totals	: 507 s y	ft					
River Rd & Leland A	to	•		2022	561	0	2	11/04/2022
	Totals	561 s y	ft					
River Rd & Lilienthal	to	•		2022	826	0	2	11/04/2022
	Totals	: 826 s y	ft					
River Rd & Maag St	to	•		2022	469	0	2	11/04/2022
	Totals	: 469 s y	ft					
River Rd & River Rd	to			2022	1,331			11/04/2022
	Totals	: 1,331 s y	ft	, 	, , , , , ,			
River Rd & River Roa		, V	-	2022	1,117			11/04/2022
	Totals	: 1,117 s y	ft					
-		-, 5 3						

Note: Year shown is Program Year.

Street Rehabilitation Program - Final Pave Date Report by Neighborhood

Class Legend: 0: Residential; 1: Expressways/Freeways; 2: Arterial State & Federal Highways; 3: Principal Arterials; 4: Minor Arterials; 5: Collectors

Sunday, January 21, 2024 Page 141 of 179

Riverside

Lane Miles in this community that have been final paved are approximately 32.7.

	244	ile ivilles ill tills co		U11000 1100 7 C	20011 1111W	purcu uz	· uppi	ommunity e_v/
Street	Limits			Year	Area (sy)	Length	Class	Final Pave Date
River Rd & Stefan Cr	to			2022	1,028			11/04/2022
	Totals:	1,028 s y	ft					
River Rd & Stille Dr	to			2023	1,046	0	2	11/09/2023
	Totals:	1,046 s y	ft					
River Rd & Tyler St	to			2022	476			11/04/2022
	Totals:	476 s y	ft					
River Rd & Wisconsin	to			2022	448	0	2	11/04/2022
	Totals:	448 s y	ft					
River Rd & Wocher A	to			2023	603	0	2	11/09/2023
	Totals:	603 s y	ft					

Roselawn

Lane Miles in this community that have been final paved are approximately 8.6.

				•		-		•
Street	Limits			Year	Area (sy)	Length	Class	Final Pave Date
Amberlawn Av	Reading Rd to I	Production Dr		2018	961	371	5	10/19/2018
	Totals:	961 s y	371 ft					
Amberlawn Av & Pro	to			2018	391	0	5	10/19/2018
	Totals:	391 s y	ft					
Blackstone Pl	Brookcrest Dr t	o Term E Of Brook	crest Dr	2019	1,850	645	5	09/20/2019
	Totals:	1,850 s y	645 ft					
Blackstone Pl & Broo	to			2019	473	0	5	09/20/2019
	Totals:	473 s y	ft					
Bluefield Pl	Brookcrest Dr t	o Term E Of Brook	crest Dr	2019	1,680	615	5	09/20/2019
	Totals:	1,680 s y	615 ft					
Bluefield Pl & Brookc	to			2019	406	0	5	09/20/2019
	Totals:	406 s y	ft					

Note: Year shown is Program Year.

Street Rehabilitation Program - Final Pave Date Report by Neighborhood

Class Legend: 0: Residential; 1: Expressways/Freeways; 2: Arterial State & Federal Highways; 3: Principal Arterials; 4: Minor Arterials; 5: Collectors

Sunday, January 21, 2024 Page 142 of 179

Roselawn

Lane Miles in this community that have been final paved are approximately 8.6.

Street	Limits	Year	Area (sy)	Length	Class	Final Pave Date
Brookcrest Dr	Losantiville Av to Bluefield Pl	2019	715	272	5	09/20/2019
	Bluefield Pl to Larchwood Pl	2019	586	224	5	09/20/2019
	Larchwood Pl to Service Rd	2019	532	199	5	09/20/2019
	Service Rd to Glendon Pl	2019	596	223	5	09/20/2019
	Glendon Pl to Blackstone Pl	2019	575	216	5	09/20/2019
	Blackstone Pl to Section Rd	2019	834	224	5	09/20/2019
	Totals: 3,838 s y 1,358 ft	_				
Brookcrest Dr & Glen	to	2019	439	0	5	09/20/2019
	Totals: 439 s y ft					
Brookcrest Dr & Gree	to	2019	530	0	5	09/20/2019
	Totals: 530 s y ft					
Brookcrest Dr & Larc	to	2019	404	0	5	09/20/2019
	Totals: 404 s y ft					
Castleton Pl	Section Rd to Northwood Dr	2019	665	288	5	09/20/2019
	Northwood Dr to Term N Of Northwood Dr	2019	1,794	684	5	09/20/2019
	Totals: 2,459 s y 972 ft					
Castleton Pl & North	to	2019	348	0	5	09/20/2019
	Totals: 348 s y ft					
Crest Hill Av	Sunfield Dr to Term E Of Sunfield Dr	2018	931	281	5	10/19/2018
	Stillwell Rd to Sunfield Dr	2018	549	211	5	10/19/2018
	Newbedford Av to Stillwell Rd	2018	597	218	5	10/19/2018
	Greenland Pl to Newbedford Av	2018	1,405	537	5	10/19/2018
	Dawn Rd to Greenland Pl	2018	687	241	5	10/19/2018
	Totals: 4,168 s y 1,488 ft					
Crest Hill Av & Green	to	2018	456	0	5	10/19/2018
	to	2018	277	0	5	10/19/2018
	Totals: 733 s y ft					
Crest Hill Av & Newb	to	2018	365	0	5	10/19/2018
	Totals: 365 s y ft		,			

Note: Year shown is Program Year.

Street Rehabilitation Program - Final Pave Date Report by Neighborhood

Class Legend: 0: Residential; 1: Expressways/Freeways; 2: Arterial State & Federal Highways; 3: Principal Arterials; 4: Minor Arterials; 5: Collectors

Sunday, January 21, 2024 Page 143 of 179

Roselawn

Lane Miles in this community that have been final paved are approximately 8.6.

		ite ivilies in time	Community	titut iiu i				TOXIIIIately 0.0
Street	Limits			Year	Area (sy)	Length	Class	Final Pave Date
Crest Hill Av & Stillw	to			2018	590	0	5	10/19/2018
	Totals:	590 s y	ft					
Crest Hill Av & Sunfi	to			2018	269	0	5	10/19/2018
	Totals:	269 s y	ft					
Dawn Rd	Crest Hill Av to	Term N Of Crest	Hill Av	2018	2,306	868	5	10/12/2018
	Totals:	2,306 s y	868 ft					
Debonair Ct & Stillwe	to			2018	252	0	5	10/18/2018
	Totals:	252 s y	ft					
Don Rich Ct & Stillwe	to			2018	249	0	5	10/18/2018
	Totals:	249 s y	ft					
Edgemont Rd	Section Rd to E	lgemont Rd		2018	329	155	4	08/31/2018
	Totals:	329 s y	155 ft					
Griffin Dr	Section Rd to To	erm N Of Section 1	Rd	2019	470	188	5	09/20/2019
	Totals:	470 s y	188 ft					
Losantiville Av	Eastlawn Dr to	Cinc Golfmn Corp	oline	2018	2,325	674	4	10/19/2018
	Service Rd to Bi	rookcrest Dr		2018	965	155	3	10/19/2018
	Hirsch Dr to Ea	stlawn Dr		2018	2,547	694	3	10/19/2018
	Brookcrest Dr to	Hirsch Dr		2018	1,075	201	3	10/19/2018
	Reading Rd to S	ervice Rd		2018	625	99	3	10/19/2018
	Totals:	7,536 s y	1,823 ft					
Losantiville Av & Bro	to			2018	583	0	5	10/19/2018
	Totals:	583 s y	ft					
Losantiville Av & Eas	to			2018	571	0	5	10/19/2018
	Totals:	571 s y	ft					
Losantiville Av & Hir	to			2018	819	0	5	10/19/2018
	Totals:	819 s y	ft					
Losantiville Av & Ser	to			2018	453	0	5	10/19/2018
	Totals:	453 s y	ft					
	-							

Note: Year shown is Program Year.

Street Rehabilitation Program - Final Pave Date Report by Neighborhood

Class Legend: 0: Residential; 1: Expressways/Freeways; 2: Arterial State & Federal Highways; 3: Principal Arterials; 4: Minor Arterials; 5: Collectors

Sunday, January 21, 2024 Page 144 of 179

Roselawn

Lane Miles in this community that have been final paved are approximately 8.6.

Street	Limits	Year	Area (sy)	Length	Class	Final Pave Date
Newbedford Av	Summit Rd to Pelham Pl	2018	1,372	529	5	10/18/2018
	Pelham Pl to Crest Hill Av	2018	578	223	5	10/18/2018
	Crest Hill Av to Sparkle Dr	2018	978	386	5	10/18/2018
	Sparkle Dr to Term N Of Sparkle Dr	2018	810	242	5	10/18/2018
	Totals: 3,737 s y 1,380 ft					
Newbedford Av & Pel	to	2018	240	0	5	10/18/2018
	Totals: 240 s y ft					
Newbedford Av & Sp	to	2018	249	0	5	10/18/2018
	Totals: 249 s y ft					
Northwood Dr	Greenland Pl to Reading Rd	2021	1,936	696	5	08/25/2022
	Yorkshire Pl to Greenland Pl	2021	761	287	5	08/25/2022
	Castleton Pl to Yorkshire Pl	2021	750	282	5	08/25/2022
	Totals: 3,446 s y 1,265 ft					
Pelham Pl	Term W Of Newbedford Av to Newbedford Av	2018	993	294	5	10/18/2018
	Totals: 993 s y 294 ft					
Stillwell Rd	Summit Rd to Crest Hill Av	2018	2,128	832	5	10/18/2018
	Debonair Ct to Don Rich Ct	2018	2,111	811	5	10/18/2018
	Don Rich Ct to Term N Of Don Rich Ct	2018	366	135	5	10/18/2018
	Crest Hill Av to Debonair Ct	2018	2,088	794	5	10/18/2018
	Totals: 6,692 s y 2,572 ft					
Yorkshire Pl	Northwood Dr to North Term	2021	1,705	650	5	08/25/2022
	Totals: 1,705 s y 650 ft					

Sayler Park

Lane Miles in this community that have been final paved are approximately 10.6.

Street	Limits	Year	Area (sy)	Length	Class	Final Pave Date
Berea St	Hillside Av to Ottawa St	2020	227	145	5	10/23/2020
	Totals: 227 s y 145 ft					
Bradford Ct	Cinc Delhtp Corpline to Term Nw Of Bradford C	2018	2,853	887	5	09/10/2018
	Term W Of Bradford Ct Split to CinclDelhtp Cor	2018	2,162	638	5	09/10/2018
	Totals: 5,015 s y 1,525 ft					

Note: Year shown is Program Year.

Street Rehabilitation Program - Final Pave Date Report by Neighborhood

Class Legend: 0: Residential; 1: Expressways/Freeways; 2: Arterial State & Federal Highways; 3: Principal Arterials; 4: Minor Arterials; 5: Collectors

Sunday, January 21, 2024

Page 145 of 179

Sayler Park

Lane Miles in this community that have been final paved are approximately 10.6.

Street	Limits	Year	Area (sy)	Length	Class	Final Pave Date
Catalpa Rd	Gracely Dr to Topinabee Rd	2020	836	688	5	10/24/2020
	Gracely Dr to Over Ln	2020	497	242	5	10/24/2020
	Over Ln to Fernbank Av	2020	390	221	5	10/24/2020
	Fernbank Av to Overcliff Rd	2020	288	238	5	10/24/2020
	Totals: 2,010 s y 1,389 ft					
Catalpa Rd & Over L	to	2020	163	0	5	10/24/2020
	Totals: 163 s y ft					
Chelsea Pl	Revere Av to Hillside Av	2018	1,438	763	5	09/12/2018
	Totals: 1,438 s y 763 ft					
Cist St	Hillside Av to Ottawa St	2020	143	99	5	10/23/2020
	Totals: 143 s y 99 ft					
Dart St	River Rd to Hillside Av	2018	363	263	5	09/12/2018
	Totals: 363 s y 263 ft					_
Forbes Rd	Thornton Av to Term Nw Of Thornton Av	2020	1,915	1,095	5	10/24/2020
	Totals: 1,915 s y 1,095 ft					_
Goodrich Ln	Home City Av to Sayler Av	2018	677	265	5	09/10/2018
	Sayler Av to Term Ne Of Sayler Av	2018	1,193	389	5	09/10/2018
	Totals: 1,870 s y 654 ft					_
Hovan Al	Ivanhoe Av to Twain Av	2019	303	368	7	08/19/2019
	Twain Av to Vere Al	2020	262	201	7	10/26/2020
	Totals: 565 s y 569 ft					
Indian Ln	Parkland Av to Jersey Av	2019	293	290	7	09/04/2019
	Totals: 293 s y 290 ft					
Ivanhoe Av	Term Sw Of Monihoe Al to Monihoe Al	2018	407	112	5	09/12/2018
	Monihoe Al to Gracely Dr	2018	468	127	5	09/12/2018
	Home City Av to Hillside Av	2018	853	544	5	09/12/2018
	Totals: 1,727 s y 783 ft					
Jersey Av	Term Se Of Elco St to Elco St	2020	415	348	5	11/13/2020
	Indian Ln to Term Nw Of Indian Ln	2021	309	184	5	10/06/2021
	Totals: 724 s y 532 ft					

Note: Year shown is Program Year.

Street Rehabilitation Program - Final Pave Date Report by Neighborhood

Class Legend: 0: Residential; 1: Expressways/Freeways; 2: Arterial State & Federal Highways; 3: Principal Arterials; 4: Minor Arterials; 5: Collectors

Sunday, January 21, 2024 Page 146 of 179

Sayler Park

Lane Miles in this community that have been final paved are approximately 10.6.

Ct. 4	T · ·	3 7	A ()	T 41	CI	E' ID D
Street	Limits	Year		Length	Class	Final Pave Date
Kentford Ct	Cinc Delhtp Corpline to Term W Of Kentford Ct	2018	1,503	363	5	09/10/2018
	Totals: 1,503 s y 363 ft					
Laura Ln	Term Sw Of Gracely Dr to Gracely Dr	2018	221	136	5	09/11/2018
	Gracely Dr to Parkland Av	2018	531	299	5	09/11/2018
	Totals: 752 s y 435 ft					
Lurline Pl & Parkland	l to	2018	177	0	5	09/12/2018
	Totals: 177 s y ft					_
Mackenzie Av	Revere Av to Term Ne Of Revere Av	2021	378	280	5	10/11/2021
	Totals: 378 s y 280 ft					
Meridian St	Gracely Dr to Prescott St	2018	1,403	543	5	09/10/2018
	Prescott St to Hillside Av	2018	1,406	529	5	09/10/2018
	Totals: 2,809 s y 1,072 ft					
New St	Fernbank Av to Over Ln	2020	241	215	5	10/26/2020
	Totals: 241 s y 215 ft		1	· ·		
New St & Over Ln	to	2020	76	0	5	10/24/2020
	Totals: 76 s y ft					
Ottawa St	Berea St to Cist St	2020	574	456	5	10/23/2020
	Totals: 574 s y 456 ft					
Ottawa St & Cist St	to	2020	131	0	5	10/23/2020
	Totals: 131 s y ft					
Over Ln	Term Se Of New St to New St	2020	153	133	5	10/24/2020
	New St to Catalpa Rd	2020	367	346	5	10/24/2020
	Catalpa Rd to Term N Of Catalpa Rd	2020	220	200	5	10/24/2020
	Overcliff Rd to Term S Of Overcliff Rd	2020	581	567	5	10/26/2020
	Totals: 1,321 s y 1,246 ft		,			
Over Ln & Overcliff	to	2020	75	0	5	10/24/2020
	Totals: 75 s y ft		,			
	-					

Note: Year shown is Program Year.

Street Rehabilitation Program - Final Pave Date Report by Neighborhood

Class Legend: 0: Residential; 1: Expressways/Freeways; 2: Arterial State & Federal Highways; 3: Principal Arterials; 4: Minor Arterials; 5: Collectors

Sunday, January 21, 2024 Page 147 of 179

Sayler Park

Lane Miles in this community that have been final paved are approximately 10.6.

Street	Limits		Year	Area (sy)	Length	Class	Final Pave Date
Overcliff Rd	Gracely Dr to Over Ln		2020	618	301	5	10/24/2020
	Over Ln to Fernbank Av		2020	356	185	5	10/24/2020
	Catalpa Rd to Term N Of Catalpa Rd		2020	378	349	5	10/24/2020
	Totals: 1,352 s y 835	ft					
Parkland Av	Ivanhoe Av to Twain Av		2018	1,365	355	5	09/12/2018
	Twain Av to Vere Al		2018	764	195	5	09/12/2018
	Vere Al to Monitor Av		2018	520	133	5	09/12/2018
	Monitor Av to Thelma Av		2018	1,395	361	5	09/12/2018
	Thelma Av to Elco St		2018	1,223	318	5	09/12/2018
	Elco St to Lurline Pl		2018	999	323	5	09/12/2018
	Lurline Pl to Cherokee Av		2018	1,074	335	5	09/12/2018
	Cherokee Av to Indian Ln		2018	1,248	399	5	09/12/2018
	Indian Ln to Laura Ln		2018	596	189	5	09/12/2018
	Totals: 9,184 s y 2,608	ft					
Parkland Av & Chero	to		2018	228	0	5	09/12/2018
	Totals: 228 s y	ft					
Parkland Av & Elco S	to		2018	353	0	5	09/12/2018
	Totals: 353 s y	ft					
Parkland Av & Indian	to		2018	79	0	7	09/12/2018
	Totals: 79 s y	ft					
Parkland Av & Thelm	to		2018	279	0	5	09/12/2018
	Totals: 279 s y	ft					
Prescott St & Meridia			2018	231	0	5	09/10/2018
	Totals: 231 s y	ft					
Rapid Run Rd	Cinc Delhtp Corpline to Ottawa St		2018	1,004	491	4	09/10/2018
	Ottawa St to Hillside Av		2018	303	153	4	09/10/2018
	Totals: 1,306 s y 644	ft		"	'		
Rapid Run Rd & Otta	, , , , , , , , , , , , , , , , , , ,		2018	170	0	5	09/10/2018
		ft		- 1	- 1		,
	v						

Note: Year shown is Program Year.

Street Rehabilitation Program - Final Pave Date Report by Neighborhood

Class Legend: 0: Residential; 1: Expressways/Freeways; 2: Arterial State & Federal Highways; 3: Principal Arterials; 4: Minor Arterials; 5: Collectors

Sunday, January 21, 2024 Page 148 of 179

Sayler Park

Lane Miles in this community that have been final paved are approximately 10.6.

Street	Limits	Year	Area (sy)	Length	Class	Final Pave Date
Richardson Pl	Revere Av to Hillside Av	2018	1,131	762	5	09/10/2018
	Totals: 1,131 s y 762 ft					
River Rd	Bender Rd to Dart St	2023	16,779	3,067	2	11/09/2023
	Totals: 16,779 s y 3,067 ft					
Sayler Av	Goodrich Ln to Term Nw Of Goodrich Ln	2020	535	132	5	10/26/2020
	Term Se Of to Goodrich Ln	2020	1,557	1,033	5	10/26/2020
	Cherokee Av to Term Nw Of	2020	705	1,033	5	10/26/2020
	Totals: 2,797 s y 2,198 ft					
Sayler Av & Goodrich	to	2018	404	0	5	09/10/2018
	Totals: 404 s y ft					
Topinabee Rd	Gracely Dr to Catalpa Rd	2020	392	272	5	10/24/2020
	Totals: 392 s y 272 ft					
Twain Av & Parkland	to	2018	313	0	5	09/12/2018
	Totals: 313 s y ft					
Vere Al	Hovan Al to Parkland Av	2021	145	145	7	09/02/2021
	Gracely Dr to Hovan Al	2021	116	132	7	09/02/2021
	Totals: 260 s y 277 ft					
Wilk Ln	Term Se Of Unnamed Private Rd to Unnamed Pri	2021	52	48	5	08/05/2021
	Unnamed Private Rd to Wilkens Short Rd	2021	379	346	5	08/05/2021
	Totals: 431 s y 394 ft					
Wynne Pl	Gracely Dr to Term Nw Of Gracely Dr	2020	531	229	5	10/24/2020
	Totals: 531 s y 229 ft					
Zinn Pl	Gracely Dr to Revere Av	2018	1,326	562	5	09/10/2018
	Totals: 1,326 s y 562 ft					

Sedamsville

Lane Miles in this community that have been final paved are approximately 2.7.

Street	Limits			Year	Area (sy)	Length	Class	Final Pave Date
Edwin Av	Term E Of Fairbanks Av to Fairbanks Av			2020	234	177	5	10/23/2020
	Totals:	234 s y	177 ft	_				

Note: Year shown is Program Year.

Street Rehabilitation Program - Final Pave Date Report by Neighborhood

Class Legend: 0: Residential; 1: Expressways/Freeways; 2: Arterial State & Federal Highways; 3: Principal Arterials; 4: Minor Arterials; 5: Collectors

Sunday, January 21, 2024 Page 149 of 179

Sedamsville

Lane Miles in this community that have been final paved are approximately 2.7.

		'		-		•
Street	Limits	Year	Area (sy)	Length	Class	Final Pave Date
Fairbanks Av	Sedam St to Halsey Av	2023	2,267	506	2	11/10/2023
	Halsey Av to Eatondale Dr	2023	5,479	1,211	2	11/10/2023
	Eatondale Dr to Delhi Av	2023	659	111	2	11/10/2023
	River Rd to Sedam St	2023	1,118	244	2	11/10/2023
	Totals: 9,523 s y 2,072 ft					
Steiner Av	River Rd to Hartman St	2018	3,089	1,104	5	09/07/2018
	Hartman St to Term Nw Of Steiner Av Split	2018	2,726	971	5	09/07/2018
	Totals: 5,815 s y 2,075 ft					

South Cumminsville

Lane Miles in this community that have been final paved are approximately 4.0.

		•			-		•
Street	Limits		Year	Area (sy)	Length	Class	Final Pave Date
Agnes St	Term E Of Borden St to Borden St		2018	618	185	5	08/06/2018
	Totals: 618 s y	185 ft					
Cass Av	Faraday Rd to Dreman Av		2018	244	86	5	08/03/2018
	Dreman Av to Elmore St		2018	1,465	463	5	08/03/2018
	Elmore St to Powers St		2018	1,694	528	5	08/03/2018
	Powers St to Hoffner St		2018	1,970	599	5	08/03/2018
	Totals: 5,373 s y 1	,676 ft					
Cass Av & Hoffner St	to		2018	227	0	5	08/06/2018
	Totals: 227 s y	ft					
Dawson Av	Term S Of Ralston Av to Ralston Av		2018	476	142	5	08/06/2018
	Ralston Av to Dreman Av		2018	1,782	538	5	08/06/2018
	Totals: 2,258 s y	680 ft					
Dreman Av	Beekman St to Herron Av		2018	2,653	725	5	08/06/2018
	Herron Av to Cass Av		2018	662	221	5	08/06/2018
	Totals: 3,315 s y	946 ft					
Dreman Av & Cass A	to		2018	237	0	5	08/03/2018
	Totals: 237 s y	ft		·			· · · · · · · · · · · · · · · · · · ·
Elmore St	I-74 Eb Exwy To Beekman St Ramp	to Sylvan Av	2022	714	198	5	10/06/2022
	Totals: 714 s y	198 ft		· ·	·		·

Note: Year shown is Program Year.

Street Rehabilitation Program - Final Pave Date Report by Neighborhood

Class Legend: 0: Residential; 1: Expressways/Freeways; 2: Arterial State & Federal Highways; 3: Principal Arterials; 4: Minor Arterials; 5: Collectors

Sunday, January 21, 2024 Page 150 of 179

South Cumminsville

Lane Miles in this community that have been final paved are approximately 4.0.

C4 04	Limits		community			_		Final David Date
Street				Year	Area (sy)			Final Pave Date
Elmore St & Cass Av	to			2018	194	0	5	08/03/2018
	Totals:	194 s y	ft		T T			
Elmore St & Tappan	to			2018	140	0	5	08/08/2018
	Totals:	140 s y	ft	-				
Hoffner St	Herron Av to Cass Av			2018	451	189	5	08/06/2018
	Totals:	451 s y	189 ft					
Powers St	Term E Of Sylvan Av t	o Sylvan Av	7	2018	358	103	5	08/08/2018
	Herron Av to Cass Av			2018	562	212	5	08/08/2018
	Cass Av to Tappan Av			2018	533	210	5	08/08/2018
	Sylvan Av to Herron A	v		2018	882	350	5	08/08/2018
	Totals:	2,335 s y	875 ft	_				
Powers St & Cass Av	to			2018	201	0	5	08/08/2018
	Totals:	201 s y	ft					
Powers St & Herron	to			2018	276	0	5	08/08/2018
	Totals:	276 s y	ft					
Ralston Av	Roll Av to Dawson Av	-		2022	525	197	5	09/19/2022
	Totals:	525 s y	197 ft					
Ralston Av & Dawson	to			2018	245	0	5	08/06/2018
	Totals:	245 s y	ft					
Sylvan Av	Elmore St to Powers St			2022	1,716	524	5	10/06/2022
	1	1,716 s v	524 ft			-		
Sylvan Av & Powers S	to			2018	323	0	5	08/08/2018
	Totals:	323 s y	ft			- 1		
Tappan Av	Term S Of Elmore St to			2018	1,016	474	5	08/08/2018
	Elmore St to Powers St			2018	1,113	529	5	08/08/2018
	Powers St to Hoffner S			2018	1,285	612	5	08/08/2018
		3,413 s y	1,615 ft		, , , , , ,		-	
Tappan Av & Powers		- , · ~ J	,	2018	141	0	5	08/08/2018
2mppuii 111 w 1 3 11 Cl 5	Totals:	141 s y	ft	2010		V I		00,00,2010
	i ottio.	1-11 5 J	16	5				

Note: Year shown is Program Year.

Street Rehabilitation Program - Final Pave Date Report by Neighborhood

Class Legend: 0: Residential; 1: Expressways/Freeways; 2: Arterial State & Federal Highways; 3: Principal Arterials; 4: Minor Arterials; 5: Collectors

Sunday, January 21, 2024 Page 151 of 179

0 4	\sim	•	•11
South	ı ('iim	mın	CVIIIO
MULLI	ı vunn		3 V III C

Lane Miles in this community that have been final paved are approximately 4.0.

Street	Limits			Year	Area (sy)	Length	Class	Final Pave Date
Townsend St	Term E Of Borden S	St to Borden St		2020	815	273	5	11/06/2020
	Totals:	815 s v	273 ft					

South Fairmount

Lane Miles in this community that have been final paved are approximately 12.4.

Street	Limits	Year	Area (sy)	Length	Class	Final Pave Date
Beekman St	Queen City Av to Tremont St	2021	872	187	3	11/03/2021
	Totals: 872 s y 187 ft	<u></u>				
Bickel Av	Mandery Av to Knorr Av	2020	458	209	5	10/06/2020
	Knorr Av to Hansford Pl	2020	422	229	5	10/06/2020
	Totals: 879 s y 438 ft					
Clara St	Term S Of Northside Av to Northside Av	2019	806	373	5	09/23/2019
	Totals: 806 s y 373 ft					
Everglade Pl	Term E Of Harrison Av to Harrison Av	2020	1,232	790	5	10/02/2020
	Totals: 1,232 s y 790 ft					
Faehr St	Quebec Rd to Term W Of Quebec Rd	0	399	359	5	05/01/2019
	Totals: 399 s y 359 ft					
Fairmount Av	Mandery Av to Knorr Av	2020	248	244	5	10/06/2020
	Totals: 248 s y 244 ft					
Hansford Pl	Term S Of Bickel Av to Bickel Av	2020	989	275	5	10/06/2020
	Bickel Av to Harrison Av	2020	1,164	442	5	10/06/2020
	Totals: 2,152 s y 717 ft					
Knorr Av	Bickel Av to Harrison Av	2020	1,123	429	5	10/06/2020
	Totals: 1,123 s y 429 ft					
Lane Av	Osterfeld St to Selim Av	2019	405	258	5	09/23/2019
	Totals: 405 s y 258 ft					
Ley Av	Term E Of Mandery Av to Mandery Av	2020	531	219	5	10/06/2020
	Totals: 531 s y 219 ft	<u></u>				
Lionel Av	Osterfeld St to Selim Av	2019	547	297	5	09/23/2019
	Totals: 547 s y 297 ft					
·						

Note: Year shown is Program Year.

Street Rehabilitation Program - Final Pave Date Report by Neighborhood

Class Legend: 0: Residential; 1: Expressways/Freeways; 2: Arterial State & Federal Highways; 3: Principal Arterials; 4: Minor Arterials; 5: Collectors

Sunday, January 21, 2024 Page 152 of 179

South Fairmount

Lane Miles in this community that have been final paved are approximately 12.4.

G4 4	T • •/	₹7	A ()	T 41	CI	E' ID D
Street	Limits	Year	Area (sy)	Length	Class	Final Pave Date
Luckey Av	Term S Of Knox St to Knox St	2020	305	193	5	10/01/2020
	Knox St to Fairmount Av	2020	387	205	5	10/01/2020
	Totals: 693 s y 398 ft					
Mandery Av	Fairmount Av to Ley Av	2020	251	109	5	10/06/2020
	Ley Av to Bickel Av	2020	529	233	5	10/06/2020
	Totals: 780 s y 342 ft					
Mcbrayer St	Term S Of Knox St to Knox St	2020	393	205	5	10/31/2020
	Totals: 393 s y 205 ft					
Northside Av	Selim Av to Clara St	2020	490	222	5	10/06/2020
	Clara St to Grand Av	2020	483	208	5	10/06/2020
	Totals: 972 s y 430 ft					
Quebec Rd	Provincial Ct to Faehr St	0	2,621	783	3	12/04/2018
	Faehr St to Jonte Av	0	594	181	3	12/04/2018
	Jonte Av to Lierman St	0	2,439	664	3	12/04/2018
	Lierman St to Forbus St	0	1,462	333	3	12/04/2018
	Forbus St to Westwood Av	0	506	113	3	12/04/2019
	Totals: 7,622 s y 2,074 ft					
Quebec Rd & Westwo	to	2019	768	0	4	11/21/2019
	Totals: 768 s y ft					

Note: Year shown is Program Year.

Street Rehabilitation Program - Final Pave Date Report by Neighborhood

Class Legend: 0: Residential; 1: Expressways/Freeways; 2: Arterial State & Federal Highways; 3: Principal Arterials; 4: Minor Arterials; 5: Collectors

Sunday, January 21, 2024 Page 153 of 179

South Fairmount

Lane Miles in this community that have been final paved are approximately 12.4.

Street	Limits	Year	Area (sy)	Length	Class	Final Pave Date
Queen City Av	Beekman St to Lawnway St	0	407	180	2	03/06/2021
	Lawnway St to Pinetree St	0	1,543	330	2	03/06/2021
	Harrison Av to Engel Al	2021	2,748	712	2	11/17/2021
	Engel Al to Grand Av	2021	1,457	381	2	11/17/2021
	Grand Av to Rankin St	2021	248	64	2	11/17/2021
	Rankin St to Kebler St	2021	2,904	755	2	11/17/2021
	Kebler St to Wickham Pl	2021	439	117	2	11/17/2021
	Wickham Pl to Merton St	2021	1,282	352	2	11/17/2021
	Merton St to Van Hart St	2021	474	126	2	11/17/2021
	Van Hart St to Quebec Rd	2021	2,374	650	2	11/17/2021
	Clifford St to Ekardt St	2021	952	259	2	11/17/2021
	Ekardt St to Sperber St	2021	836	233	2	11/17/2021
	Sperber St to White St	2021	587	161	2	11/17/2021
	Totals: 16,250 s y 4,320 ft	=				
Radcliff Dr	Lehman Rd to Term N Of Lehman Rd	2020	9,561	2,389	5	10/07/2020
	Totals: 9,561 s y 2,389 ft	_				
Saturn St	Term S Of Knox St to Knox St	2020	1,129	331	5	10/07/2020
	Knox St to Fairmount Av	2020	708	219	5	10/07/2020
	Totals: 1,837 s y 550 ft					
Scully St	Term S Of Knox St to Knox St	2019	607	268	5	09/24/2019
	Totals: 607 s y 268 ft					
Selim Av	Lionel Av to Lane Av	2019	374	139	5	09/23/2019
	Lane Av to Northside Av	2019	2,527	961	5	09/23/2019
	Northside Av to Westwood Av	2019	1,321	496	5	09/23/2019
	Totals: 4,222 s y 1,596 ft					
Van Hart St	Westwood Av to Queen City Av	0	383	154	5	10/15/2018
	Totals: 383 s y 154 ft					·

Note: Year shown is Program Year.

Street Rehabilitation Program - Final Pave Date Report by Neighborhood

Class Legend: 0: Residential; 1: Expressways/Freeways; 2: Arterial State & Federal Highways; 3: Principal Arterials; 4: Minor Arterials; 5: Collectors

Sunday, January 21, 2024 Page 154 of 179

South Fairmount

Lane Miles in this community that have been final paved are approximately 12.4.

Street	Limits			Year	Area (sy)	Length	Class	Final Pave Date
Westwood Av	Harrison Av to	Amor Pl		2019	3,293	745	2	11/21/2019
	Amor Pl to Selin	n Av		2019	542	123	2	11/21/2019
	Selim Av to Gra	nd Av		2019	2,135	487	2	11/21/2019
	Grand Av to Ke	bler Al		2019	3,717	856	2	11/21/2019
	Kebler Al to Va	n Hart St		2019	2,875	658	2	11/21/2019
	Van Hart St to Margaret St			2019	2,348	540	2	11/21/2019
	Margaret St to	Addie Al		2019	492	112	2	11/21/2019
	Addie Al to Que	bec Rd		2019	344	79	2	11/21/2019
	Quebec Rd to W	hite St		2019	2,537	676	2	11/21/2019
	Totals:	18,285 s y	4,276 ft					
Westwood Av & Amo	to			2019	264	0	5	11/21/2019
	Totals:	264 s y	ft					
Westwood Av & Gran	to			2019	392	0	4	11/21/2019
	Totals:	392 s y	ft					
Westwood Av & Kebl	to			2019	252	0	5	11/21/2019
	Totals:	252 s y	ft	·				
Westwood Av & Selim	to	•		2019	283	0	5	11/21/2019
	Totals:	283 s y	ft		,			
Westwood Av & Van	to	•		2019	265	0	5	11/21/2019
	Totals:	265 s y	ft					
		3.4.1		•4 41 41		1 1		

Spring Grove Village

Lane Miles in this community that have been final paved are approximately 6.4.

				,		P	F	
Street	Limits			Year	Area (sy)	Length	Class	Final Pave Date
Beechwood Av	North Edgewood Av	to Winton Ro	l	2019	2,298	932	5	09/21/2019
	Totals:	2,298 s y	932 ft					
Burr Oak St	Chickering Av to No	orth Edgewood	l Av	2018	2,647	1,136	5	08/31/2018
	North Edgewood Av	v to Term W C	f	2018	1,866	765	5	08/31/2018
	Totals:	4,513 s y	1,901 ft					
Burr Oak St & Eas	st E to			2018	200	0	5	08/30/2018
	Totals:	200 s y	ft					

Note: Year shown is Program Year.

Street Rehabilitation Program - Final Pave Date Report by Neighborhood

Class Legend: 0: Residential; 1: Expressways/Freeways; 2: Arterial State & Federal Highways; 3: Principal Arterials; 4: Minor Arterials; 5: Collectors

Sunday, January 21, 2024 Page 155 of 179

Spring Grove Village

Lane Miles in this community that have been final paved are approximately 6.4.

Street	Limits	Year	Area (sy)	Length	Class	Final Pave Date
Circle Av & Derby Av	to	2018	185	0	5	08/30/2018
	Totals: 185 s y ft					
Derby Av	Mitchell Av to Mellwood Av	2018	531	181	5	08/30/2018
	Mellwood Av to North Edgewood Av	2018	472	155	5	08/30/2018
	North Edgewood Av to Circle Av	2018	623	212	5	08/30/2018
	Circle Av to Winton Rd	2018	1,912	479	5	08/30/2018
	Totals: 3,538 s y 1,027 ft					
Derby Av & North Ed	to	2018	237	0	5	08/30/2018
	Totals: 237 s y ft					
Doberrer Av	Froome Av to Hand Av	2019	1,202	396	5	09/21/2019
	Hand Av to Term N Of Hand Av	2019	1,043	352	5	09/21/2019
	Totals: 2,245 s y 748 ft					
Doberrer Av & Hand	to	2018	272	0	5	08/30/2018
	to	2019	272	0	5	09/21/2019
	Totals: 543 s y ft					
East Epworth Av	North Edgewood Av to Burr Oak St	2018	1,576	482	4	08/31/2018
	Burr Oak St to Winton Rd	2018	1,274	379	4	08/31/2018
	Totals: 2,850 s y 861 ft					
Hand Av	North Edgewood Av to Doberrer Av	2018	850	315	5	08/30/2018
	Doberrer Av to Winton Rd	2018	2,213	651	5	08/30/2018
	Totals: 3,063 s y 966 ft					
Mellwood Av	Darrow Av to Station Av	2018	483	200	5	08/31/2018
	Mellwood Av to Derby Av	2018	2,884	1,005	5	08/31/2018
	Mellwood Av to Darrow Av	2018	589	228	5	08/31/2018
	Totals: 3,956 s y 1,433 ft					
Mellwood Av & Darro	to	2018	161	0	5	08/31/2018
	Totals: 161 s y ft					
Mellwood Av & Derb	to	2018	225	0	5	08/30/2018
	Totals: 225 s y ft					

Note: Year shown is Program Year.

Street Rehabilitation Program - Final Pave Date Report by Neighborhood

Class Legend: 0: Residential; 1: Expressways/Freeways; 2: Arterial State & Federal Highways; 3: Principal Arterials; 4: Minor Arterials; 5: Collectors

Sunday, January 21, 2024 Page 156 of 179

Spring Grove Village

Lane Miles in this community that have been final paved are approximately 6.4.

Street	Limits			Year	Area (sy)	Length	Class	Final Pave Date
Mitchell Av	Mitchell Av To I-75	Sb Exwy Ram	p to Kenard A	2021	6,543		3	08/13/2022
	Kenard Av to Spring	g Grove Av		2021	1,720	424	3	08/13/2022
	Kenard Av to Spring Grove To W Mitchell Av Ra			2021	1,747	424		08/13/2022
	Totals:	10,010 s y	848 ft					
Winton Rd & Derby	to			2018	3,603	0	3	08/31/2018
	Totals:	3,603 s y	ft					

Walnut Hills

Lane Miles in this community that have been final paved are approximately 15.5.

Street	Limits			Year	Area (sy)	Length	Class	Final Pave Date
Alms Pl & Foraker Av	to			2020	326	0	5	09/07/2021
	Totals:	326 s y	ft	_				
Alpine Pl	St Paul Dr to Nass	au St		2018	3,406	1,043	5	09/16/2018
	Totals:	3,406 s y	1,043 ft	_				
Alpine Pl & St Paul D	to			2018	243	0	5	09/16/2018
	Totals:	243 s y	ft	_				
Altoona St	Mathers St to Wal	ter Av		2022	212	85	5	09/21/2022
	Kerper Av to Mat	hers St		2022	412	277	5	09/21/2022
	Totals:	624 s y	362 ft	_				
Buena Vista Pl	Kerper Av to Walt	ter Av		2020	994	393	5	09/07/2021
	Totals:	994 s y	393 ft	_				
Buena Vista Pl & Ker	to			2020	142	0	5	09/07/2021
	Totals:	142 s y	ft	_				
Chatham St	Mcmillan St to Wi	lliam H Taft Rd		2020	1,562	500	5	09/07/2021
	Totals:	1,562 s y	500 ft	_				
Churchill Av	Term W Of Mento	or Av to Mentor	Av	2018	978	347	5	09/16/2018
	Totals:	978 s y	347 ft	_	·			·
E Martin Luther King	to		·	2018	7,472	0	3	06/16/2018
	Totals:	7,472 s y	ft					

Note: Year shown is Program Year.

Street Rehabilitation Program - Final Pave Date Report by Neighborhood

Class Legend: 0: Residential; 1: Expressways/Freeways; 2: Arterial State & Federal Highways; 3: Principal Arterials; 4: Minor Arterials; 5: Collectors

Sunday, January 21, 2024 Page 157 of 179

Walnut Hills

Lane Miles in this community that have been final paved are approximately 15.5.

Street	Limits	Year	Area (sy)	Length	Class	Final Pave Date
Foraker Av	Alms Pl to Term E Of Alms Pl	2020	1,210	385	5	09/07/2021
	Term W Of Alms Pl to Alms Pl	2020	619	176	5	09/07/2021
	Monfort St to Park Av	2020	1,002	324	5	09/08/2021
	Gilbert Av to Monfort St	2020	625	196	5	09/08/2021
	Totals: 3,456 s y 1,081 ft					
Foraker Av & Park A	to	2020	178	0	5	09/08/2021
	Totals: 178 s y ft					
Francisco St	Fulton Av to St James Av	2018	1,339	424	5	09/16/2018
	Totals: 1,339 s y 424 ft					
Fulton Av	Nassau St to Francisco St	2018	956	306	5	09/18/2018
	Francisco St to Windsor St	2018	960	291	5	09/18/2018
	Beethoven Pl to Sharkey Ln	2018	1,454	457	5	09/18/2018
	Sharkey Ln to Nassau St	2018	1,250	390	5	09/18/2018
	Totals: 4,620 s y 1,444 ft					
Fulton Av & Francisc	to	2018	212	0	5	09/18/2018
	Totals: 212 s y ft					
Gaff Av	Beresford Av to Term Ne Of Beresford Av	2022	2,579	792	5	10/05/2022
	Totals: 2,579 s y 792 ft					
Kemper Ln	William H Taft Rd to Yale Av	2020	1,701	538	5	09/07/2021
	Totals: 1,701 s y 538 ft					
Kerper Av	Term Sw Of Buena Vista Pl to Buena Vista Pl	0	627	127	5	06/15/2018
	Buena Vista Pl to Altoona St	2020	540	195	5	09/07/2021
	Totals: 1,167 s y 322 ft					
Kerper Av & Altoona	to	2020	129	0	5	09/07/2021
	Totals: 129 s y ft					
Madison Rd	Victory Pkwy to Woodburn Av	2021	3,085	515	2	11/28/2022
	Totals: 3,085 s y 515 ft					
Martin Luther King J	Lincoln Av to Victory Pkwy	2018	8,167	1,058	2	06/16/2018
	Totals: 8,167 s y 1,058 ft					

Note: Year shown is Program Year.

Street Rehabilitation Program - Final Pave Date Report by Neighborhood

Class Legend: 0: Residential; 1: Expressways/Freeways; 2: Arterial State & Federal Highways; 3: Principal Arterials; 4: Minor Arterials; 5: Collectors

Sunday, January 21, 2024 Page 158 of 179

Walnut Hills

Lane Miles in this community that have been final paved are approximately 15.5.

Street	Limits	Year				Final Pave Dat
			Area (sy)	Ü		
May St	William H Taft Rd to June St	2022	397	100	4	10/05/2022
	June St to Oak St	2022	1,516	383	4	10/05/2022
75	Totals: 1,913 s y 483 ft	2010	40.7	4 = 4		00/4//0040
Mentor Av	Martin Luther King Jr Dr to Churchill Av	2018	405	151		09/16/2018
	Churchill Av to Term N Of Churchill Av	2018	777	353	5	09/16/2018
	Totals: 1,182 s y 504 ft	1		- 1		
Mentor Av & Churchi		2018	135	0	5	09/16/2018
	Totals: 135 s y ft					1
Monfort St	Chapel St to Lincoln Av	2020	1,029	319	5	09/08/2021
	Lincoln Av to Foraker Av	2020	638	209	5	09/08/2021
	Totals: 1,667 s y 528 ft					
Monfort St & Foraker		2020	340	0	5	09/08/2021
	Totals: 340 s y ft					
Morris St	Deerfield Pl to Sinton Av	2018	912	292	5	09/18/2018
	Gilbert Av to Deerfield Pl	2018	1,111	347	5	09/18/2018
	Totals: 2,022 s y 639 ft					
Morris St & Deerfield	to	2018	208	0	5	09/18/2018
	Totals: 208 s y ft					
Nassau St & Fulton A	to	2018	266	0	5	09/18/2018
	Totals: 266 s y ft					
Nassau St & St James	to	2018	509	0	5	09/16/2018
	Totals: 509 s y ft					
Park Av	Mcmillan St to William H Taft Rd	2018	1,571	495	5	09/18/2018
	Yale Av to Myrtle Av	2018	757	238	5	09/16/2018
	Myrtle Av to Chapel St	2018	1,429	452	5	09/16/2018
	Chapel St to Lincoln Av	2018	939	307	5	09/16/2018
	Lincoln Av to Foraker Av	2018	591	207	5	09/16/2018
	Totals: 5,286 s y 1,699 ft		<u> </u>			
Reading Rd & Elsinor		2019	4,219	0	2	05/22/2020
	Totals: 4,219 s y ft			'		

Note: Year shown is Program Year.

Street Rehabilitation Program - Final Pave Date Report by Neighborhood

Class Legend: 0: Residential; 1: Expressways/Freeways; 2: Arterial State & Federal Highways; 3: Principal Arterials; 4: Minor Arterials; 5: Collectors

Sunday, January 21, 2024 Page 159 of 179

Walnut Hills

Lane Miles in this community that have been final paved are approximately 15.5.

Street	Limits	Year	Area (sy)	Length	Class	Final Pave Date
Reading Rd To I-71 N	Reading Rd to I-71 Nb Ramp	2019	2,762	790	6	05/22/2020
	Totals: 2,762 s y 790 ft					
Reading Rd To I-71 S	Reading Rd to I-71 Sb Exwy Ramp	2019	3,935	1,829	6	05/22/2020
	Totals: 3,935 s y 1,829 ft					
Reading Rd To Readi	Reading Rd to Reading Rd Ramp	2019	3,284	979	6	05/22/2020
	Totals: 3,284 s y 979 ft					
Rogers Pl & St James	to	2018	242	0	5	09/16/2018
	Totals: 242 s y ft					
Sinton Av	Nassau St to Gilbert Av	2018	1,254	351	5	09/16/2018
	Totals: 1,254 s y 351 ft					
Sinton Av & Morris S	to	2018	175	0	5	09/18/2018
	Totals: 175 s y ft					
St James Av	St Paul Dr to Nassau St	2018	3,270	928	5	09/16/2018
	Nassau St to Francisco St	2018	955	304	5	09/16/2018
	Francisco St to Windsor St	2018	864	291	5	09/16/2018
	Windsor St to Rogers Pl	2018	1,210	377	5	09/16/2018
	Rogers Pl to Curtis St	2018	1,892	588	5	09/16/2018
	Totals: 8,192 s y 2,488 ft					
St James Av & Franci	to	2018	180	0	5	09/16/2018
	Totals: 180 s y ft					
St Paul Dr	Alpine Pl to Eden Park Dr	2018	687	272	5	09/16/2018
	Totals: 687 s y 272 ft					
Stanton Av	Mcmillan St to William H Taft Rd	2020	1,965	498	5	09/07/2021
	Totals: 1,965 s y 498 ft					
Walter Av	Altoona St to Term Ne Of Altoona St	2022	1,186	331	5	10/11/2022
	Buena Vista Pl to Altoona St	2022	863	286	5	10/11/2022
	Totals: 2,049 s y 617 ft					
William H Taft Rd	Bell Pl to Woodburn Av	2022	2,478	570	2	10/17/2022
	Ashland Av to Bell Pl	2022	1,264	296	2	10/17/2022
	Totals: 3,742 s y 866 ft					

Note: Year shown is Program Year.

Street Rehabilitation Program - Final Pave Date Report by Neighborhood

Class Legend: 0: Residential; 1: Expressways/Freeways; 2: Arterial State & Federal Highways; 3: Principal Arterials; 4: Minor Arterials; 5: Collectors

Sunday, January 21, 2024 Page 160 of 179

Walnut Hills

Lane Miles in this community that have been final paved are approximately 15.5.

						P	P P -	J
Street	Limits			Year	Area (sy)	Length	Class	Final Pave Date
William H Taft Rd &	to			2022	1,632	0	3	10/17/2022
	Totals:	1,632 s y	ft					
William H Taft Rd &	to			2022	334	0	5	10/17/2022
	Totals:	334 s y	ft					
Windsor St & St Jame	to			2018	323	0	5	09/16/2018
	Totals:	323 s y	ft					

West End

Lane Miles in this community that have been final paved are approximately 7.0.

	•					•
Street	Limits	Year	Area (sy)	Length	Class	Final Pave Date
6th St	Central Av to Ft Wshngtn Wb To W 6th Wb St R	2019	1,572	400	2	04/28/2020
	Totals: 1,572 s y 400 ft					
Ezzard Charles Dr	Central Pkwy to Central Av	0	1,037	302	2	10/23/2020
	Central Av to John St	0	2,509	393	4	10/23/2020
	Laurel Park Dr to Linn St	0	1,251	206	3	10/23/2020
	Cutter St to Laurel Park Dr	0	1,836	343	3	10/23/2020
	Laurel Park Dr to Cutter St	0	549	118	3	10/23/2020
	0	2,064	345	4	10/23/2020	
	Central Pkwy to Central Av	0	1,027	302	2	10/23/2020
	Totals: 10,271 s y 2,009 ft					
Ezzard Charles Dr &	to	0	717	0	4	10/23/2020
	Totals: 717 s y ft					
Ezzard Charles Dr &	to	0	760	0	4	10/23/2020
	Totals: 760 s y ft					
Ezzard Charles Dr &	to	0	427	0	4	10/23/2020
	to	0	410	0	4	10/23/2020
	Totals: 836 s y ft					
Findlay Ct	Freeman Av to Term W Of Freeman Av	2020	589	173	5	07/15/2020
	Totals: 589 s y 173 ft		·			·
·	· · · · · · · · · · · · · · · · · · ·					

Note: Year shown is Program Year.

Street Rehabilitation Program - Final Pave Date Report by Neighborhood

Class Legend: 0: Residential; 1: Expressways/Freeways; 2: Arterial State & Federal Highways; 3: Principal Arterials; 4: Minor Arterials; 5: Collectors

Sunday, January 21, 2024 Page 161 of 179

West End

Lane Miles in this community that have been final paved are approximately 7.0.

		_			-		
Street	Limits		Year	Area (sy)	Length	Class	Final Pave Date
Liberty St	Central Pkwy to Central Av		2020	2,510	319	2	10/24/2020
	Central Av to Kuhfers Al		2020	758	95	2	10/24/2020
	Kuhfers Al to Bard Al		2020	1,541	202	2	10/24/2020
	Bard Al to John St		2020	780	97	2	10/24/2020
	John St to Snyder Al		2020	852	101	2	10/24/2020
	Snyder Al to Linn St	2020	5,449	695	2	10/24/2020	
	Linn St to Lockhurst Ln		2020	4,425	583	2	10/24/2020
	Lockhurst Ln to Winchell Av					2	10/24/2020
	Totals: 18,010 s y 2,305 ft						
W 6th Eb St To W 5tl	6th Eb St to 5th St Ramp		2019	2,422		5	04/28/2020
	Totals: 2,422 s y ft						
W 6th St To I-75 Nb	6th St to I-75 Nb Accs Ramp		2019	3,583	887	6	04/28/2020
	Totals: 3,583 s y 887 ft						
W Liberty St & Lock	h to		2020	697	0	5	10/24/2020
	Totals: 697 s y ft						
Weninger Cir	Term S Of W Court St to Court St		2019	1,330	278	5	11/01/2019
·	Totals: 1,330 s y 278 ft				·		

West Price Hill

Lane Miles in this community that have been final paved are approximately 36.0.

Street	Limits		Year	Area (sy)	Length	Class	Final Pave Dat
Academy Av	8th St to St Lawrence Av		2021	4,160	1,063	5	09/10/2022
	Totals: 4,160 s y	1,063 ft					
Alcliff Ln	Highview Dr to Willnet Dr		2018	1,931	745	5	09/12/2018
	Totals: 1,931 s y	745 ft					
Alcliff Ln & Highview	to		2018	280	0	5	09/13/2018
	Totals: 280 s y	ft					
Ashbrook Dr	Hardwick Dr to Term Nw Of H	ardwick Dr	2019	1,793	649	5	09/25/2019
	Green Glen Ln to Hardwick Dr		2019	1,035	391	5	09/25/2019
	Prosperity Pl to Green Glen Ln		2019	786	300	5	09/25/2019
	Totals: 3,614 s y	1,340 ft					

Note: Year shown is Program Year.

Street Rehabilitation Program - Final Pave Date Report by Neighborhood

Class Legend: 0: Residential; 1: Expressways/Freeways; 2: Arterial State & Federal Highways; 3: Principal Arterials; 4: Minor Arterials; 5: Collectors

Sunday, January 21, 2024 Page 162 of 179

West Price Hill

Lane Miles in this community that have been final paved are approximately 36.0.

Street	Limits	Year	Area (sy)	Length	Class	Final Pave Date
Ashbrook Dr & Green	to	2019	612	0	5	09/25/2019
	Totals: 612 s y ft					
Ashbrook Dr & Hard	to	2019	267	0	5	09/25/2019
	Totals: 267 s y ft					
Ashbrook Dr & Prosp	to	2019	653	0	5	09/25/2019
	Totals: 653 s y ft					
Beech Av	Glenway Av to Evers St	0	1,289	410	5	06/05/2019
	Evers St to Mayfield Av	0	605	196	5	06/15/2019
	Mayfield Av to Liberty St	0	918	291	5	06/15/2019
	Latham Av to Folsom Av	0	1,132	550	5	06/15/2019
	Totals: 3,943 s y 1,447 ft	<u></u>				
Beechmeadow Ln	Cinc Delhtp Corpline to Highview Dr	2018	343	133	5	09/13/2018
	Highview Dr to Willnet Dr	2018	1,957	714	5	09/13/2018
	Willnet Dr to Cinc Delhtp Corpline	2018	367	134	5	09/13/2018
	Totals: 2,667 s y 981 ft					
Beechmeadow Ln & H	to	2018	454	0	5	09/13/2018
	Totals: 454 s y ft	<u></u>				
Century Ln	Kreis Ln to Term Nw Of Kreis Ln	2019	1,601	540	5	09/26/2019
	Totals: 1,601 s y 540 ft	<u> </u>				
Covedale Av	Rapid Run Rd to Limberlost Ln	2018	3,909	1,000	3	09/14/2018
	Limberlost Ln to Seibel Ln	2018	1,105	287	3	09/14/2018
	Seibel Ln to Highview Dr	2018	986	383	3	09/14/2018
	Cleves Warsaw Pike to Relleum Av	2018	656	248	3	09/14/2018
	Relleum Av to Ralph Av	2018	598	228	3	09/14/2018
	Ralph Av to Western Hills Av	2018	623	235	3	09/14/2018
	Western Hills Av to Sumter Av	2018	560	217	3	09/14/2018
	Heuwerth Av to Sidney Rd	2018	648	253	3	09/14/2018
	Highview Dr to Cinc Delhtp Corpline	2018	432	192	3	09/14/2018
	Totals: 9,517 s y 3,043 ft	_				

Note: Year shown is Program Year.

Street Rehabilitation Program - Final Pave Date Report by Neighborhood

Class Legend: 0: Residential; 1: Expressways/Freeways; 2: Arterial State & Federal Highways; 3: Principal Arterials; 4: Minor Arterials; 5: Collectors

Sunday, January 21, 2024 Page 163 of 179

West Price Hill

Lane Miles in this community that have been final paved are approximately 36.0.

Street	Limits			Year	Area (sv)	Length	Class	Final Pave Date
Covedale Av & Highvi				2018	295	0	5	09/14/2018
Covedate Av & Inglivi	Totals:	295 s y	ft	2010	275	U		07/14/2010
Covedale Av & Limbe	1	200 g		2018	327	0	5	09/14/2018
Covedate IIV & Elimbe	Totals:	327 s y	ft	2010	321	V		07/14/2010
Covedale Av & Ralph				2018	500	0	5	09/14/2018
	Totals:	500 s v	ft	2010	200	•		03/11/2010
Covedale Av & Relleu	1			2018	416	0	5	09/14/2018
	Totals:	416 s y	ft					************
Covedale Av & Seibel	to			2018	256	0	5	09/14/2018
	Totals:	256 s y	ft					****
Covedale Av & Weste	1		<u> </u>	2018	381	0	4	09/14/2018
	to			2018	386	0	4	09/14/2018
	Totals:	766 s y	ft		1	<u> </u>		
Crookshank Rd	Glenway Av to	CinclGreetp Corp	line	2018	5,284	1,239	2	09/12/2018
	Totals:	5,284 s y			,			
Dale Av	Lockman Av to			2019	3,633	1,081	5	09/25/2019
	Totals:	3,633 s y	1,081 ft					<u> </u>
Dale Av & Lockman	to	•	-	2019	211	0	5	09/30/2019
	Totals:	211 s y	ft					<u> </u>
Davoran St	Beech Av to M	anss Av		2020	195	177	5	10/07/2020
	Totals:	195 s y	177 ft					<u> </u>
Delridge Dr & Foley	to			2018	209	0	5	09/18/2018
•	Totals:	209 s y	ft					
Dewey Av	Glenway Av to	Liberty St		2018	3,343	1,028	5	07/18/2018
	Liberty St to T	albert St		2018	2,416	956	5	07/18/2018
	Gilsey Av to Ho	eyward St		2018	883	451	5	07/18/2018
	Totals:	6,641 s y	2,435 ft					
Dewey Av & Gilsey A	to			2018	306	0	5	07/13/2018
	Totals:	306 s y	ft					

Note: Year shown is Program Year.

Street Rehabilitation Program - Final Pave Date Report by Neighborhood

Class Legend: 0: Residential; 1: Expressways/Freeways; 2: Arterial State & Federal Highways; 3: Principal Arterials; 4: Minor Arterials; 5: Collectors

Sunday, January 21, 2024 Page 164 of 179

West Price Hill

Lane Miles in this community that have been final paved are approximately 36.0.

	Lane wines in this community t			_		
Street	Limits	Year	Area (sy)	Length	Class	Final Pave Date
Evers St	Quebec Rd to Henkel Dr	2018	502	199	5	07/16/2018
	Totals: 502 s y 199 ft	_				
Fisk Av	Term S Of St Lawrence Av to St Lawrence Av	2019	347	86	5	09/26/2019
	St Lawrence Av to Westhaven Av	2019	1,242	506	5	09/26/2019
	Totals: 1,588 s y 592 ft					
Fisk Av & St Lawrenc	to	2019	241	0	5	09/26/2019
	Totals: 241 s y ft					
Flower Av	Term E Of Trenton Av to Trenton Av	2019	1,292	533	5	09/26/2019
	Totals: 1,292 s y 533 ft					
Foley Rd	Trenton Av to Cinc Delhtp Corpline	2018	1,582	539	5	09/18/2018
	Rockwell Rd to Virgil Rd	2018	837	296	5	09/18/2018
	Virgil Rd to Delridge Dr	2018	393	140	5	09/18/2018
	Delridge Dr to Delridge Dr	2018	244	85	4	09/18/2018
	Delridge Dr to Rentz Pl				5	09/18/2018
	Rentz Pl to Pedretti Av	2018	1,744	542	5	09/18/2018
	Pedretti Av to Orchardview Ln	2018	2,640	806	4	09/18/2018
	Orchardview Ln to Greenwell Av	2018	2,729	954	4	09/18/2018
	Greenwell Av to Judy Ln	2018	839	278	4	09/18/2018
	Judy Ln to Covedale Av	2018	920	265	4	09/18/2018
	Cinc Delhtp Corpline to Rockwell Rd	2018	440	148	5	09/18/2018
	Totals: 13,181 s y 4,339 ft					
Foley Rd & Covedale	to	2018	525	0	4	09/18/2018
	Totals: 525 s y ft					
Foley Rd & Greenwell	to	2018	479	0	4	09/18/2018
	Totals: 479 s y ft					
Foley Rd & Judy Ln	to	2018	191	0	4	09/18/2018
	Totals: 191 s y ft	•				
Foley Rd & Orchardvi	Ÿ	2018	345	0	4	09/18/2018
	Totals: 345 s y ft	*	,	-		
	· · · · · · · · · · · · · · · · · · ·	-				

Note: Year shown is Program Year.

Street Rehabilitation Program - Final Pave Date Report by Neighborhood

Class Legend: 0: Residential; 1: Expressways/Freeways; 2: Arterial State & Federal Highways; 3: Principal Arterials; 4: Minor Arterials; 5: Collectors

Sunday, January 21, 2024 Page 165 of 179

West Price Hill

Lane Miles in this community that have been final paved are approximately 36.0.

Street	Limits			Year	Area (sy)	Length	Class	Final Pave Date
Foley Rd & Rentz Pl	to			2018	245	0	5	09/18/2018
	Totals:	245 s y	ft					
Foley Rd & Rockwell	to			2018	304	0	5	09/18/2018
	Totals:	304 s y	ft					
Foley Rd & S Delridg	to			2018	251	0	5	09/18/2018
	Totals:	251 s y	ft					
Foley Rd & Virgil Rd	to			2018	202	0	5	09/18/2018
	Totals:	202 s y	ft					
Folsom Av	Beech Av to Mar	nss Av		0	362	200	5	06/15/2019
	Totals:	362 s y	200 ft					
Francis Av	Term E Of Tren	ton Av to Trenton	Av	2019	1,295	524	5	09/26/2019
	Totals:	1,295 s y	524 ft					
Gellenbeck St	Gilsey Av to Tal	bert St		2018	443	226	5	07/16/2018
	Totals:	443 s y	226 ft					
Gellenbeck St & Gilse	to			2018	348	0	5	07/13/2018
	Totals:	348 s y	ft					
Gilsey Av	Glenway Av to I	Liberty St		2018	3,482	1,019	5	07/13/2018
	Liberty St to Ge	llenbeck St		2018	1,853	638	5	07/13/2018
	Gellenbeck St to	Talbert St		2018	553	244	5	07/13/2018
	Talbert St to De	wey Av		2018	671	260	5	07/13/2018
	Dewey Av to Sur	nset Av		2018	1,909	616	5	07/13/2018
	Totals:	8,468 s y	2,777 ft					
Gilsey Av & Talbert S	to			2018	312	0	5	07/13/2018
	Totals:	312 s y	ft					
Gilsey Av & W Libert				2018	234	0	5	07/13/2018
	Totals:	234 s y	ft					

Note: Year shown is Program Year.

Street Rehabilitation Program - Final Pave Date Report by Neighborhood

Class Legend: 0: Residential; 1: Expressways/Freeways; 2: Arterial State & Federal Highways; 3: Principal Arterials; 4: Minor Arterials; 5: Collectors

Sunday, January 21, 2024 Page 166 of 179

West Price Hill

Lane Miles in this community that have been final paved are approximately 36.0.

			•					•
Street	Limits			Year	Area (sy)	Length	Class	Final Pave Date
Glenna Dr	Term S Of Juniper	Av to Juniper	Av	2018	653	201	5	09/19/2018
	Juniper Av to High	view Dr		2018	1,493	601	5	09/19/2018
	Highview Dr to Willnet Dr				1,841	721	5	09/19/2018
	Willnet Dr to Cinc Delhtp Corpline			2018	348	133	5	09/19/2018
	Totals:	4,335 s y	1,656 ft					
Glenna Dr & Highvie	to			2018	508	0	5	09/19/2018
	Totals:	508 s y	ft					
Glenna Dr & Juniper	to			2018	274	0	5	09/19/2018
	Totals:	274 s y	ft					

Note: Year shown is Program Year.

Street Rehabilitation Program - Final Pave Date Report by Neighborhood

Class Legend: 0: Residential; 1: Expressways/Freeways; 2: Arterial State & Federal Highways; 3: Principal Arterials; 4: Minor Arterials; 5: Collectors

Sunday, January 21, 2024 Page 167 of 179

Lane Miles counted from 1/1/2018 to 12/31/2023 are approximately 628.2.

West Price Hill

Lane Miles in this community that have been final paved are approximately 36.0.

Street	Limits	Year	Area (sy)	Length	Class	Final Pave Date
Glenway Av	Sliker Av to Winfield Av	0	478	99	2	04/23/2022
	Sunset Av to Mckeone Av	0	1,554	325	2	04/23/2022
	Mckeone Av to Rutledge Av	0	758	158	2	04/23/2022
	Rutledge Av to Kreis Ln	0	1,134	240	2	04/23/2022
	Kreis Ln to Schiff Av	0	1,145	236	2	04/23/2022
	Schiff Av to Rapid Run Pike	0	1,609	338	2	04/23/2022
	Rapid Run Pike to Amethyst St	0	2,909	604	2	04/23/2022
	Amethyst St to Parkside Ct	0	1,323	270	2	04/23/2022
	Parkside Ct to Carmania Av	0	2,647	541	2	04/23/2022
	Carmania Av to Olivia Ln	0	1,455	300	2	04/23/2022
	Olivia Ln to Overlook Av	0	1,943	397	2	04/23/2022
	Sidney Rd to West High St	0	3,534	713	2	04/23/2022
	West High St to Ferguson Pl	0	246	49	2	04/23/2022
	Ferguson Pl to Casa Loma Blvd	0	836	171	2	04/23/2022
	Casa Loma Blvd to Shirley Pl	0	539	110	2	04/23/2022
	Winfield Av to Sunset Av	0	639	137	2	04/23/2022
	Beech Av to Manss Av	2023	875	204	2	11/04/2023
	Manss Av to 1st Av	2023	1,015	226	2	11/04/2023
	1st Av to Panther Ct	2023	1,055	231	2	11/04/2023
	Panther Ct to Gilsey Av	2023	686	142	2	11/04/2023
	Gilsey Av to Dewey Av	2023	603	124	2	11/04/2023
	Dewey Av to Rosemont Av	2023	956	201	2	11/04/2023
	Rosemont Av to Sliker Av	2023	450	93	2	11/04/2023
	Sliker Av to Winfield Av	2023	478	99	2	11/04/2023
	Sunset Av to Mckeone Av	2023	1,554	325	2	11/04/2023
	Mckeone Av to Rutledge Av	2023	758	158	2	11/04/2023
	Rutledge Av to Kreis Ln	2023	1,134	240	2	11/04/2023
	Kreis Ln to Schiff Av	2023	1,145	236	2	11/04/2023
	Schiff Av to Rapid Run Pike	2023	1,609	338	2	11/04/2023
	Rapid Run Pike to Amethyst St	2023	2,909	604	2	11/04/2023

Note: Year shown is Program Year.

Street Rehabilitation Program - Final Pave Date Report by Neighborhood

Class Legend: 0: Residential; 1: Expressways/Freeways; 2: Arterial State & Federal Highways; 3: Principal Arterials; 4: Minor Arterials; 5: Collectors

Sunday, January 21, 2024 Page 168 of 179

West Price Hill

Lane Miles in this community that have been final paved are approximately 36.0.

Street	Limits			Year	Area (sy)	Length	Class	Final Pave Date
Glenway Av	Amethyst St to Par	rkside Ct		2023	1,323	270	2	11/04/2023
	Parkside Ct to Car	rmania Av		2023	2,647	541	2	11/04/2023
	Carmania Av to O	livia Ln		2023	1,455	300	2	11/04/2023
	Olivia Ln to Overl	ook Av		2023	1,943	397	2	11/04/2023
	Overlook Av to Ru	Overlook Av to Rulison Av		2023	1,636	338	2	11/04/2023
	Rulison Av to Rell	eum Av		2023	1,440	293	2	11/04/2023
	Relleum Av to Ral	ph Av		2023	1,516	308	2	11/04/2023
	Ralph Av to Overl	ook Av		2023	2,561	516	2	11/04/2023
	Overlook Av to Fe	rguson Rd		2023	869	177	2	11/04/2023
	Ferguson Rd to Ho	euwerth Av		2023	327	66	2	11/04/2023
	Heuwerth Av to P	rosperity Pl		2023	557	114	2	11/04/2023
	Sidney Rd to West	High St		2023	3,534	713	2	11/04/2023
	West High St to Fo	erguson Pl		2023	246	49	2	11/04/2023
	Ferguson Pl to Cas	sa Loma Blvd		2023	836	171	2	11/04/2023
	Casa Loma Blvd to	Shirley Pl		2023	539	110	2	11/04/2023
	Winfield Av to Sur	nset Av		2023	639	137	2	11/04/2023
	Totals:	60,043 s y 12	2,409 ft					
Glenway Av & 1st Av	to			2023	368	0	5	11/04/2023
	Totals:	368 s y	ft					
Glenway Av & Ameth	to			2023	325	0	5	11/04/2023
	Totals:	325 s y	ft					
Glenway Av & Carma	to	-		2023	293	0	5	11/04/2023
	Totals:	293 s y	ft					
Glenway Av & Casa L	to	•		2023	396	0	5	11/04/2023
	Totals:	396 s y	ft					
Glenway Av & Dewey				2023	302	0	5	11/04/2023
	Totals:	302 s y	ft	*		-		
Glenway Av & Fergus		·		2023	477	0	5	11/04/2023
	Totals:	477 s y	ft			-		

Note: Year shown is Program Year.

Street Rehabilitation Program - Final Pave Date Report by Neighborhood

Class Legend: 0: Residential; 1: Expressways/Freeways; 2: Arterial State & Federal Highways; 3: Principal Arterials; 4: Minor Arterials; 5: Collectors

Sunday, January 21, 2024 Page 169 of 179

West Price Hill

Lane Miles in this community that have been final paved are approximately 36.0.

Street	Limits	ane wines in tims		Year		Length		Final Pave Date
Glenway Av & Heuwe	to			2023	349	0	5	11/04/2023
*	Totals:	349 s y	ft	•	1	"		
Glenway Av & Manss	to	-		2023	298	0	5	11/04/2023
	Totals:	298 s y	ft					
Glenway Av & Mckeo	to			2023	382	0	5	11/04/2023
	Totals:	382 s y	ft					
Glenway Av & Olivia	to			2023	244	0	5	11/04/2023
	Totals:	244 s y	ft					
Glenway Av & Overlo	to			2023	485	0	4	11/04/2023
	Totals:	485 s y	ft					
Glenway Av & Ralph	to			2023	327	0	5	11/04/2023
	Totals:	327 s y	ft					
Glenway Av & Relleu	to			2023	435	0	5	11/04/2023
	Totals:	435 s y	ft					
Glenway Av & Schiff	to			2023	348	0	5	11/04/2023
	Totals:	348 s y	ft	 .				
Glenway Av & Sliker	to			2023	250	0	5	11/04/2023
	Totals:	250 s y	ft					
Glenway Av & West	to			2023	319	0	5	11/04/2023
	Totals:	319 s y	ft					
Glenway Av & Winfie	to			2023	340	0	5	11/04/2023
	Totals:	340 s y	ft					
Green Glen Ln	Ashbrook D	r to Nw Term		2018	1,528	528	5	09/18/2018
	Totals:	1,528 s y	528 ft					
Heuwerth Av & Cove	to			2018	290	0	5	09/14/2018
	Totals:	290 s y	ft					
Highridge Av	Lockman Av	to Overlook Av		2019	3,512	1,082	5	09/30/2019
	Totals:	3,512 s y	1,082 ft					

Note: Year shown is Program Year.

Street Rehabilitation Program - Final Pave Date Report by Neighborhood

Class Legend: 0: Residential; 1: Expressways/Freeways; 2: Arterial State & Federal Highways; 3: Principal Arterials; 4: Minor Arterials; 5: Collectors

Sunday, January 21, 2024 Page 170 of 179

West Price Hill

Lane Miles in this community that have been final paved are approximately 36.0.

Street	Limits	Year	Area (sy)	Length	Class	Final Pave Date
Highridge Av & Lock	to	2019	226	0	5	09/30/2019
	Totals: 226 s y ft					
Highview Dr	Covedale Av to Glenna Dr	2018	2,338	889	5	09/13/2018
_	Glenna Dr to Beechmeadow Ln	2018	1,277	484	5	09/13/2018
	Beechmeadow Ln to Alcliff Ln	2018	1,444	574	5	09/13/2018
	Totals: 5,058 s y 1,947 ft					
Iliff Av	Glenway Av to Liberty St	2018	3,094	1,017	5	07/17/2018
	Liberty St to Talbert St	2018	2,994	957	5	07/17/2018
	Totals: 6,088 s y 1,974 ft	_				
Kellywood Av	Guerley Rd to Term N Of Guerley Rd	2019	2,271	1,081	5	09/25/2019
	Totals: 2,271 s y 1,081 ft	_				
Lockman Av	Rapid Run Rd to Dale Av	2019	798	245	5	09/30/2019
	Dale Av to Highridge Av	2019	818	251	5	09/30/2019
	Highridge Av to Loretta Av	2019	1,543	477	5	09/30/2019
	Totals: 3,158 s y 973 ft	_				
Lockman Av & Lorett	to	2019	195	0	5	09/25/2019
	Totals: 195 s y ft	_				
Loretta Av	Omena Pl to Lockman Av	2019	494	154	5	09/25/2019
	Lockman Av to Olivia Ln	2019	1,252	393	5	09/25/2019
	Olivia Ln to Overlook Av	2019	2,166	680	5	09/25/2019
	Totals: 3,911 s y 1,227 ft	=				
Loretta Av & Olivia L	to	2019	405	0	5	09/25/2019
	Totals: 405 s y ft	_				
Loretta Av & Omena	to	2019	177	0	5	09/25/2019
	Totals: 177 s y ft					
Loubell Ln	Clanora Dr to Wilbud Dr	2019	1,146	511	5	09/30/2019
	Totals: 1,146 s y 511 ft					
Maureen Ln	Term S Of Willnet Dr to Willnet Dr	2018	1,344	460	5	09/12/2018
	Totals: 1,344 s y 460 ft		<u> </u>	,		
-		=				

Note: Year shown is Program Year.

Street Rehabilitation Program - Final Pave Date Report by Neighborhood

Class Legend: 0: Residential; 1: Expressways/Freeways; 2: Arterial State & Federal Highways; 3: Principal Arterials; 4: Minor Arterials; 5: Collectors

Sunday, January 21, 2024 Page 171 of 179

West Price Hill

Lane Miles in this community that have been final paved are approximately 36.0.

Limits	Year	Area (sy)	Length	Class	Final Pave Date
Loretta Av to Glenway Av	2018	2,095	833	5	09/14/2018
Totals: 2,095 s y 833 ft	<u> </u>				
Term S Of Loretta Av to Loretta Av	2019	298	111	5	09/25/2019
Loretta Av to Glenway Av	2019	2,110	668	5	09/25/2019
Totals: 2,409 s y 779 ft					
to	2018	339	0	5	09/18/2018
Totals: 339 s y ft					
Term Se Of W 8th St to 8th St	2019	2,175	811	5	09/26/2019
Totals: 2,175 s y 811 ft	_				
Glenway Av to Covedale Av	2018	3,763	1,727	5	09/13/2018
Covedale Av to CinclGreetp Corpline	2018	293	113	5	09/13/2018
Totals: 4,056 s y 1,840 ft					
Schiff Av to Hermosa Av	2018	2,669	1,033	5	07/18/2018
Totals: 2,669 s y 1,033 ft					
Roebling Rd to Cinc Delhtp Corpline	2018	196	110	5	09/18/2018
Cinc Delhtp Corpline to Foley Rd	2018	746	409	5	09/18/2018
Totals: 941 s y 519 ft	_				
to	2018	323	0	5	09/18/2018
Totals: 323 s y ft	= .				
Skylark Dr to Trenton Av	2018	1,042	525	5	09/18/2018
Trenton Av to Panorama Ct	2018	149	68	5	09/18/2018
Panorama Ct to Rockwell Rd	2018	387	217	5	09/18/2018
Rockwell Rd to Virgil Rd	2018	586	294	5	09/18/2018
Totals: 2,165 s y 1,104 ft	<u> </u>				
to	2019	244	0	5	09/26/2019
Totals: 244 s y ft	_				
Rosemont Av to Sunset Av	2018	1,601	518	5	07/18/2018
Totals: 1,601 s y 518 ft					
Covedale Av to Cinc Greetp Corpline	2018	273	102	5	09/13/2018
Totals: 273 s y 102 ft					
	Totals: 2,095 s y 833 ft Term S Of Loretta Av to Loretta Av Loretta Av to Glenway Av Totals: 2,409 s y 779 ft to Totals: 339 s y ft Term Se Of W 8th St to 8th St Totals: 2,175 s y 811 ft Glenway Av to Covedale Av Covedale Av to CinclGreetp Corpline Totals: 4,056 s y 1,840 ft Schiff Av to Hermosa Av Totals: 2,669 s y 1,033 ft Roebling Rd to CinclDelhtp Corpline CinclDelhtp Corpline to Foley Rd Totals: 941 s y 519 ft to Totals: 323 s y ft Skylark Dr to Trenton Av Trenton Av to Panorama Ct Panorama Ct to Rockwell Rd Rockwell Rd to Virgil Rd Totals: 2,165 s y 1,104 ft to Totals: 244 s y ft Rosemont Av to Sunset Av Totals: 1,601 s y 518 ft Covedale Av to CinclGreetp Corpline	Loretta Av to Glenway Av	Loretta Av to Glenway Av 2018 2,095 Totals: 2,095 s y 833 ft Term S Of Loretta Av to Loretta Av 2019 298 Loretta Av to Glenway Av 2019 2,110 Totals: 2,409 s y 779 ft to	Loretta Av to Glenway Av	Loretta Av to Glenway Av

Note: Year shown is Program Year.

Street Rehabilitation Program - Final Pave Date Report by Neighborhood

Class Legend: 0: Residential; 1: Expressways/Freeways; 2: Arterial State & Federal Highways; 3: Principal Arterials; 4: Minor Arterials; 5: Collectors

Sunday, January 21, 2024 Page 172 of 179

West Price Hill

Lane Miles in this community that have been final paved are approximately 36.0.

	Eune whies in this community to	itat ita ve	Secii IIIIa	paveau		
Street	Limits	Year	Area (sy)	Length	Class	Final Pave Date
Sumter Av & Covedal	to	2018	414	0	5	09/14/2018
	Totals: 414 s y ft					
Virgil Rd	Fehr Rd to Roebling Rd	2019	1,732	651	5	09/26/2019
	Roebling Rd to Cinc Delhtp Corpline	2019	758	294	5	09/26/2019
	Totals: 2,490 s y 945 ft					
Weber Ln	Gilsey Av to Rosemont Av	2018	707	379	5	07/17/2018
	Totals: 707 s y 379 ft					
Wegman Av	Heyward St to Term N Of Heyward St	2020	634	189	5	07/15/2020
	Totals: 634 s y 189 ft					
Western Hills Av	Glenway Av to Covedale Av	0	3,623	1,439	5	10/01/2019
	Totals: 3,623 s y 1,439 ft					
Wyoming Av	Liberty St to Davoran St	0	1,235	618	5	06/15/2019
	Davoran St to Latham Av	0	1,116	544	5	06/15/2019
	Latham Av to Westmont Dr	0	1,575	545	5	06/15/2019
	Totals: 3,926 s y 1,707 ft					

Westwood

Lane Miles in this community that have been final paved are approximately 18.2.

		•		1		
Street	Limits	Year	Area (sy)	Length	Class	Final Pave Date
Applegate Av	Glenmore Av to Chev Cinc Corpline	2020	656	147	5	10/06/2020
	Totals: 656 s y 147 ft					
Aquadale Ln	Term S Of Mcbreen Av to Mcbreen Av	2019	1,948	725	5	09/03/2019
	Mcbreen Av to Term N Of Mcbreen Av	2019	1,958	707	5	09/03/2019
	Totals: 3,906 s y 1,432 ft					
Aquadale Ln & Mcbr	to	2019	349	0	5	09/03/2019
	Totals: 349 s y ft					
Belden Cir	Term S Of Werk Rd to Werk Rd	2020	1,925	657	5	10/06/2020
	Totals: 1,925 s y 657 ft					
Bighorn Ct	Term Se Of Mustang Dr to Mustang Dr	2020	1,646	475	5	10/06/2020
	Totals: 1,646 s y 475 ft					

Note: Year shown is Program Year.

Street Rehabilitation Program - Final Pave Date Report by Neighborhood

Class Legend: 0: Residential; 1: Expressways/Freeways; 2: Arterial State & Federal Highways; 3: Principal Arterials; 4: Minor Arterials; 5: Collectors

Sunday, January 21, 2024 Page 173 of 179

Westwood

Lane Miles in this community that have been final paved are approximately 18.2.

Street	Limits	Year	Area (sy)	Length	Class	Final Pave Date
Broadwell Av	Glenmore Av to Stanhope Av	2020	523	303	5	10/06/2020
	Totals: 523 s y 303 ft					
Brodbeck Pl	Westwood Northern Blvd to Foxcove Ct	2020	1,078	453	5	10/06/2020
	Totals: 1,078 s y 453 ft					
Buell St	Daytona Av to Term N Of Daytona Av	2020	1,503	548	5	10/06/2020
	Totals: 1,503 s y 548 ft	<u></u>				
Charwood Ct	Term E Of Cyclorama Dr to Cyclorama Dr	2019	1,145	397	5	08/31/2019
	Totals: 1,145 s y 397 ft	<u></u>				
Charwood Ct & C	yclo to	2019	274	0	5	08/31/2019
	Totals: 274 s y ft	<u></u>				
Coral Park Dr	Pickbury Dr to Hanna Av	2020	341	126	5	10/05/2020
	Hanna Av to Ramona Av	2020	795	298	5	10/05/2020
	Ramona Av to Pershing Ct	2020	647	233	5	10/05/2020
	Pershing Ct to Manning Av	2020	610	228	5	10/05/2020
	Manning Av to Mac Arthur Ct	2020	567	204	5	10/05/2020
	Mac Arthur Ct to Daytona Av	2020	823	316	5	10/05/2020
	Totals: 3,784 s y 1,405 ft					
Craig Ct	Evergreen Av to Term Ne Of Evergreen Av	2020	539	156	5	10/05/2020
	Totals: 539 s y 156 ft	<u> </u>				
Cyclorama Dr	Term Se Of Charwood Ct to Charwood Ct	2019	5,764	2,132	5	08/31/2019
	Totals: 5,764 s y 2,132 ft	<u> </u>				
Deercove Ct	Foxcove Ct to Term W Of Foxcove Ct	2018	898	327	5	09/12/2018
	Totals: 898 s y 327 ft	<u></u>				
Deercove Ct & Fox	xcov to	2018	211	0	5	09/12/2018
	Totals: 211 s y ft	<u></u>				
Epworth Ct	Term S Of Irvella Pl to Irvella Pl	2018	524	146	5	09/19/2018
	Irvella Pl to Sandra Pl	2018	613	229	5	09/19/2018
	Sandra Pl to Westbrook Dr	2018	668	253	5	09/19/2018
	Totals: 1,805 s y 628 ft					

Note: Year shown is Program Year.

Street Rehabilitation Program - Final Pave Date Report by Neighborhood

Class Legend: 0: Residential; 1: Expressways/Freeways; 2: Arterial State & Federal Highways; 3: Principal Arterials; 4: Minor Arterials; 5: Collectors

Sunday, January 21, 2024 Page 174 of 179

Westwood

Lane Miles in this community that have been final paved are approximately 18.2.

Street	Limits	Year	Area (sy)	Length	Class	Final Pave Date
Epworth Ct & Irvella	to	2018	322	0	5	09/19/2018
	Totals: 322 s y ft					
Feltz Av	Term E Of Epworth Av to Epworth Av	2020	2,738	1,157	5	10/15/2020
	Totals: 2,738 s y 1,157 ft					
Ferncroft Dr	Term S Of Meyerhill Dr to Meyerhill Dr	2019	822	246	5	07/15/2019
	Meyerhill Dr to Westwood Northern Blvd	2019	658	240	5	07/15/2019
	Totals: 1,479 s y 486 ft					
Ferncroft Dr & Meyer	to	2019	248	0	5	07/15/2019
	Totals: 248 s y ft					
Foxcove Ct	Deercove Ct to Term Ne Of Deercove Ct	2018	971	339	5	09/12/2018
	Totals: 971 s y 339 ft					
Hanna Av	Coral Park Dr to Term W Of Coral Park Dr	2020	1,852	639	5	10/15/2020
	Mayridge Ct to Pickbury Dr	2020	2,391	946	5	10/05/2020
	Totals: 4,243 s y 1,585 ft					
Herbert Av	Cheviot Av to Mcfadden Av	2020	782	198	5	10/05/2020
	Mcfadden Av to Chev Cinc Corpline	2020	739	183	5	10/05/2020
	Totals: 1,520 s y 381 ft					
Higbee St	Mozart Av to Motor Ln	2020	284	89	5	10/05/2020
	Motor Ln to Gamble Av	2020	292	92	5	10/05/2020
	Gamble Av to Kenker Pl	2020	673	202	5	10/05/2020
	Totals: 1,250 s y 383 ft					
Irvella Pl	Epworth Ct to Term W Of Epworth Ct	2018	1,454	454	5	09/19/2018
	Totals: 1,454 s y 454 ft					
Jennifer Ct	Epworth Av to Stathem Av	2020	803	593	5	10/01/2020
	Totals: 803 s y 593 ft					
Junietta Av	Epworth Av to Stathem Av	2019	1,528	582	5	08/21/2019
	Totals: 1,528 s y 582 ft					
Kling Av	Term Of Private to Term Of Private	2020	506	786		10/05/2020
	Totals: 506 s y 786 ft					

Note: Year shown is Program Year.

Street Rehabilitation Program - Final Pave Date Report by Neighborhood

Class Legend: 0: Residential; 1: Expressways/Freeways; 2: Arterial State & Federal Highways; 3: Principal Arterials; 4: Minor Arterials; 5: Collectors

Sunday, January 21, 2024 Page 175 of 179

Westwood

Lane Miles in this community that have been final paved are approximately 18.2.

Street	Limits	Year	Area (sy)	Length	Class	Final Pave Date
Lischer Av	Epworth Av to Boudinot Av	2019	2,315	916	5	08/28/2019
	Totals: 2,315 s y 916 ft					
Locust Ln	Glenway Av to CinclGreetp Corpline	2020	1,281	593	5	10/31/2020
	Totals: 1,281 s y 593 ft					
Mcfadden Av	Montana Av to Herbert Av	2019	1,503	701	5	08/21/2019
	Term S Of Montana Av to Montana Av	2020	783	307	5	10/31/2020
	Totals: 2,286 s y 1,008 ft					
Mcfarlan Woods Dr	Mcfarlan Rd to Westwood Northern Blvd	2020	2,702	1,265	5	10/31/2020
	Totals: 2,702 s y 1,265 ft					
Meyerhill Dr	Term E Of Ferncroft Dr to Ferncroft Dr	2019	1,885	748	5	07/15/2019
	Totals: 1,885 s y 748 ft					
Morningdale Ct	Term E Of Morningridge Dr to Morningridge Dr	2019	1,223	355	5	08/31/2019
	Totals: 1,223 s y 355 ft					
Morningview Ln	Term S Of Fleetwood Av to Fleetwood Av	2017	1,057	414	5	11/18/2018
	Totals: 1,057 s y 414 ft					
Mozart Av	Boudinot Av to Higbee St	2020	1,476	462	5	10/05/2020
	Higbee St to Cheviot Av	2020	1,060	328	5	10/05/2020
	Cheviot Av to Everett Av	2020	967	300	5	10/05/2020
	Totals: 3,503 s y 1,090 ft					
Neisel Av	CinclGreetp Corpline to Werk Rd	2020	494	186	5	10/05/2020
	Totals: 494 s y 186 ft					
Orland Av & Westkno	to	2019	260	0	5	09/03/2019
	Totals: 260 s y ft					
Parkcrest Ln	Glenway Av to CinclGreetp Corpline	2019	497	125	4	09/24/2019
	CinclGreetp Corpline to Schwartze Av	2019	2,995	760	4	09/24/2019
	CinclGreetp Corpline to CinclGreetp Corpline	2019	865	216	5	09/24/2019
	Totals: 4,357 s y 1,101 ft					
Parkcrest Ln & Schw	to	2019	775	0	5	09/24/2019
	Totals: 775 s y ft					

Note: Year shown is Program Year.

Street Rehabilitation Program - Final Pave Date Report by Neighborhood

Class Legend: 0: Residential; 1: Expressways/Freeways; 2: Arterial State & Federal Highways; 3: Principal Arterials; 4: Minor Arterials; 5: Collectors

Sunday, January 21, 2024 Page 176 of 179

Westwood

Lane Miles in this community that have been final paved are approximately 18.2.

Street	Limits	Year	Area (sy)	Length	Class	Final Pave Date
Penrose Pl	Term E Of Boudinot Av to Boudinot Av	2019	1,704	595	5	08/21/2019
	Totals: 1,704 s y 595 ft					
Pickbury Dr	Coral Park Dr to Mayridge Ct	2020	2,633	1,019	5	10/05/2020
	Mayridge Ct to Hanna Av	2020	3,027	1,147	5	10/05/2020
	Totals: 5,659 s y 2,166 ft					
Ramona Av	Epworth Av to Ramona Cir	2020	1,680	526	5	10/05/2020
	Ramona Cir to Boudinot Av	2020	1,091	331	5	10/05/2020
	Boudinot Av to Coral Park Dr	2020	752	292	5	10/05/2020
	Coral Park Dr to Term W Of Coral Park Dr	2020	2,210	810	5	10/05/2020
	Totals: 5,733 s y 1,959 ft					
Ramona Cir	Ramona Av to Term N Of Ramona Av	2019	1,031	279	5	08/21/2019
	Totals: 1,031 s y 279 ft					
Ridgetop Wy	Oaktree Pl to Queen City Av	2020	1,976	730	5	06/15/2020
	Totals: 1,976 s y 730 ft					
Rodeo Ct	Term Se Of Mustang Dr to Mustang Dr	2019	1,405	372	5	07/16/2019
	Totals: 1,405 s y 372 ft					
Roosevelt Av	Werk Rd to Hanna Av	2020	1,211	467	5	10/05/2020
	Totals: 1,211 s y 467 ft					
Ruberg Av	Term S Of Hitchens Av to Hitchens Av	2020	1,029	476	5	10/31/2020
	Totals: 1,029 s y 476 ft					
Ruth Av	Westbrook Dr to Werk Rd	2019	1,102	418	5	08/28/2019
	Totals: 1,102 s y 418 ft					
Sandra Pl	Epworth Ct to Term W Of Epworth Ct	2018	1,413	460	5	09/19/2018
	Totals: 1,413 s y 460 ft					
Sandra Pl & Epwo	orth to	2018	279	0	5	09/19/2018
	Totals: 279 s y ft	•				
Stanhope Av	Term S Of Broadwell Av to Broadwell Av	2020	367	163	5	10/05/2020
•	Totals: 367 s y 163 ft	•				
-	<u> </u>	_				

Note: Year shown is Program Year.

Street Rehabilitation Program - Final Pave Date Report by Neighborhood

Class Legend: 0: Residential; 1: Expressways/Freeways; 2: Arterial State & Federal Highways; 3: Principal Arterials; 4: Minor Arterials; 5: Collectors

Sunday, January 21, 2024 Page 177 of 179

Lane Miles counted from 1/1/2018 to 12/31/2023 are approximately 628.2.

Westwood

Lane Miles in this community that have been final paved are approximately 18.2.

	•			1		•
Street	Limits	Year	Area (sy)	Length	Class	Final Pave Dat
Swan Pl	Term S Of Renfro Av to Renfro Av	2020	196	91	5	10/31/2020
	Renfro Av to Term N Of Renfro Av	2020	162	84	5	10/31/2020
	Totals: 358 s y 175 ft					
Temple Av	Epworth Av to Harrison Av	2019	2,233	690	5	08/28/2019
	Totals: 2,233 s y 690 ft					
Timbercrest Dr	Queen City Av to Blue Haven Ter	2020	762	260	5	10/05/2020
	Blue Haven Ter to Westbrook Dr	2020	2,809	969	5	10/05/2020
	Totals: 3,571 s y 1,229 ft					
Tinaview Ct	Westwood Northern Blvd to Term Ne Of Westwo	2019	797	236	5	07/15/2019
	Totals: 797 s y 236 ft					
Treasure Ct	Term Se Of Mustang Dr to Mustang Dr	2019	1,367	367	5	07/16/2019
	Totals: 1,367 s y 367 ft					
Urwiler Av	Boudinot Av to Craig Av	2020	1,244	376	5	10/05/2020
	Craig Av to Cheviot Av	2020	1,348	412	5	10/05/2020
	Totals: 2,592 s y 788 ft					
Vittmer Av	Term E Of Glenmore Av to Glenmore Av	2019	2,140	967	5	08/29/2019
	Totals: 2,140 s y 967 ft					
Westknolls Ln	Term S Of Orland Av to Orland Av	2019	476	159	5	09/03/2019
	Orland Av to Mcbreen Av	2019	2,598	983	5	09/03/2019
	Mcbreen Av to Term N Of Mcbreen Av	2019	1,891	712	5	09/03/2019
	Totals: 4,964 s y 1,854 ft					
Willet Ter	Term E Of Boudinot Av to Boudinot Av	2020	685	152	5	10/31/2020
	Totals: 685 s y 152 ft					
	-		7 01			

Winton Hills

Lane Miles in this community that have been final paved are approximately 6.0.

Street	Limits	Year	Area (sy)	Length	Class	Final Pave Date
Gardenhill Ln	Term Se Of Winneste Av to Winneste Av		3,410	992	5	08/30/2018
	Term Se Of Term Nw Of to Term Nw Of		3,410	992	5	08/30/2018
	Term Se Of to Winneste Av	2018	3,410	992	5	08/30/2018
	Totals: 10,231 s y 2,976 ft	_				

Note: Year shown is Program Year.

Street Rehabilitation Program - Final Pave Date Report by Neighborhood

Class Legend: 0: Residential; 1: Expressways/Freeways; 2: Arterial State & Federal Highways; 3: Principal Arterials; 4: Minor Arterials; 5: Collectors

Sunday, January 21, 2024 Page 178 of 179

Lane Miles counted from 1/1/2018 to 12/31/2023 are approximately 628.2.

Winton Hills

Lane Miles in this community that have been final paved are approximately 6.0.

Street	Limits	Year	Area (sy)	Length	Class	Final Pave Date
Gardenhill Ln & Win	to	2018	407	0	5	08/30/2018
	Totals: 407 s y ft	·				
Gardenview Ln & Gw	to	2018	152	0	5	08/30/2018
	Totals: 152 s y ft	·				
Gwinnet Rd	Winneste Av to Wintonview Pl	2018	2,727	687	5	08/30/2018
	Wintonview Pl to Gardenview Ln	2018	582	148	5	08/30/2018
	Gardenview Ln to Winton Ridge Ln	2018	3,231	803	5	08/30/2018
	Totals: 6,540 s y 1,638 ft					_
Gwinnet Rd & Winto	to	2018	329	0	5	08/30/2018
	Totals: 329 s y ft	·				
Highland Ridge Dr	Center Hill Av to Term Ne Of Center Hill Av	2018	3,777	900	5	08/30/2018
	Totals: 3,777 s y 900 ft					
Topridge Pl	Term E Of Winneste Av to Winneste Av	2018	1,056	348	5	08/31/2018
	Totals: 1,056 s y 348 ft	·				
Townevista Dr	Term Of Private to Term Of Private	2018	3,806	1,440	5	08/31/2018
	Term Of Public to Center Hill Av	2018	3,806	1,440	5	08/31/2018
	Totals: 7,613 s y 2,880 ft	·				
Winneste Av	Dutch Colony Dr to Gwinnet Rd	2018	374	91	5	08/31/2018
	Gwinnet Rd to Winneste Ct	2018	315	94	5	08/31/2018
	Winneste Ct to Gardenhill Ln	2018	2,238	678	5	08/31/2018
	Gardenhill Ln to Private Section	2018	1,514	444	5	08/31/2018
	Totals: 4,441 s y 1,307 ft					
Winneste Av & Gwin	to	2018	440	0	5	08/30/2018
	Totals: 440 s y ft					
Winneste Av & Winne	to	2018	102	0	5	08/30/2018
	Totals: 102 s y ft					

Note: Year shown is Program Year.

Street Rehabilitation Program - Final Pave Date Report by Neighborhood

Class Legend: 0: Residential; 1: Expressways/Freeways; 2: Arterial State & Federal Highways; 3: Principal Arterials; 4: Minor Arterials; 5: Collectors

Sunday, January 21, 2024 Page 179 of 179

ımer	ment #3 Average Weighted PCI						
		PCI	PCI	PCI	PCI	PCI	
	COMMUNITY NAME	2016	2017	2018	2019	2021	5 yr Avg
1	Avondale	72	72	72	66	68	70.0
2	Bond Hill	76	69	77	76	70	73.6
3	California	67	68	66	66	79	69.2
4	Camp Washington	64	66	69	63	67	65.8
5	Carthage	72	66	70	68	71	69.4
6	CBD/Riverfront	68	65	66	62	71	66.4
7	Clifton	76	71	71	69	65	70.4
8	College Hill	71	75	69	71	65	70.2
9	Columbia Tusculum	66	65	68	71	73	68.6
10	Corryville	68	66	68	65	66	66.6
11	CUF	66	68	73	67	66	68.0
12	East End	59	67	67	75	79	69.4
13	East Price Hill	70	64	71	76	61	68.4
	East Walnut Hills	65	70	68	64	67	66.8
	East Westwood	54	86	79	74	77	74.0
	English Woods	51	80	72	69	74	69.2
	Evanston	67	65	67	62	65	65.2
	Villages at Roll Hill	65	63	73	64	53	63.6
	Hartwell	63	70	73	74	69	69.8
	Heights	70	70	66	60	67	66.6
	Hyde Park	69	71	69	72	59	68.0
	Kennedy Heights	69	72	67	65	67	68.0
	Linwood	67	65	70	69	67	67.6
	Lower Price Hill	71	67	70			
					69	66	68.6
	Madisonville	64	68	72	65	68	67.4
	Millvale	63	58	65	64	61	62.2
	Mt. Adams	61	61	67	59	66	62.8
	Mt. Airy	69	63	73	67	73	69.0
	Mt. Auburn	66	63	68	69	64	66.0
	Mt. Lookout	73	77	77	74	68	73.8
	Mt. Washington	67	73	74	73	65	70.4
_	North Avondale	83	74	80	71	68	75.2
	North Fairmount	47	77	67	74	72	67.4
	Northside	72	67	69	63	74	69.0
	Oakley	71	71	70	65	65	68.4
	Over-the-Rhine	64	67	65	62	74	66.4
	Paddock Hills	79	68	78	71	72	73.6
38	Pendleton	71	61	73	66	80	70.2
39	Pleasant Ridge	71	78	69	69	66	70.6
40	Queensgate	74	75	75	73	75	74.4
41	Riverside	59	71	66	62	68	65.2
42	Roselawn	71	67	72	73	63	69.2
43	Sayler Park	65	69	65	61	68	65.6
44	Sedamsville	65	69	66	65	64	65.8
	South Cumminsville	56	68	75	66	64	65.8
	South Fairmount	64	72	67	70	74	69.4
	Spring Grove Village	74	66	72	68	75	71.0
	Walnut Hills	65	68	65	59	64	64.2
	West End	64	68	65	60	65	64.4
	West Price Hill	69	69	73	70	61	68.4
	Westwood	68	77	72	69	62	69.6
	Winton Hills	69	65	73	69	68	68.8
52	***************************************	55	00	, 3	55	JO	00.0



Date: March 6, 2024

To: Mayor and Members of City Council 202400742

From: Sheryl M. M. Long, City Manager

Subject: ACCESSIBLE PEDESTRIAN AUDIBLE SIGNALS WITH ADDENDUM

Reference Document #202302161

The Council at its session on October 15, 2023 referred the following item for review and report.

MOTION, submitted by Councilmember Jeffreys, WE MOVE that the Administration report back within ninety days on a plan to require audible indications for newly constructed facilities, altered portions of existing facilities, and elements added to existing facilities for pedestrian circulation, recommended by Public Rights-of-Way Accessibility Guidelines; recommendations on distinguishing pedestrian call buttons that will not produce an audible indication; recommendations on the use of the high pitch sound that is currently used rather than a verbal cue that says "walk;" the feasibility of including tactile demarcation in crosswalks that help guide people with visual impairments across the street in the Complete Streets checklist; the administrative procedures that ensure pedestrian call buttons are accessible to people with differing abilities; the City's policy on the direction/angle curb ramps face at intersections.

The following report by the Department of Transportation and Engineering (DOTE) summarizes the plan to upgrade existing and proposed pedestrian traffic signals with audible indications recommended by Public Rights-of-Way Accessibility Guidelines (PROWAG).

SUMMARY

The Final Public Right-of-Way Accessibility Guidelines (Final PROWAG) was published in the Federal Register on August 8, 2023, and will not become enforceable until United States Department of Justice (USDOJ) and United States Department of Transportation (USDOT) adopt accessibility standards that are consistent with the PROWAG.

The USDOT has announced that it intends to adopt the PROWAG into regulation with accessibility standards in 2024. DOTE intends to work with the Law Department to revise our design standards to meet the requirements, as specifications are released by the USDOT or Ohio Department of Transportation (ODOT).

EXISTING DOTE STANDARD OPERATING PROCEDURES (SOPs)

While Federal and State DOT design standards are updated to be consistent with PROWAG, DOTE has design standards currently in place to assist pedestrians with visual impairment. New and rebuilt curb ramps include tactile demarcation or detectable warnings and will be installed with a

directional orientation to the opposite side of the street, which will provide a directional cue for a pedestrian visually impaired.

Pedestrian pushbuttons are installed in accordance with the specifications of the Ohio Manual of Uniform Traffic Control Devices (OMUTCD) that place pushbuttons reachable by all pedestrians. Currently, audible pushbuttons are installed per OMUTCD that do not require locator tones or verbal cues for pedestrians.

ADDENDUM

Question 1. Prior to the implementation of new federal guidelines, what would it take to proactively implement audible signals in upcoming projects that include intersection improvements?

Answer 1. Since the final Public Right-of-Way Accessibility Guidelines (Final PROWAG) was published in the Federal Register on August 8, 2023, DOTE is currently designing all new traffic signal projects to meet the new PROWAG audible signal requirements.

Question 2. What types of audible signals are best or most effective? We are open to being creative here.

Answer 2. All new audible signals will have a push button with a continuous locator tone and when pushed, will provide instructions e.g. "WALK" and "WAIT" instead of the current "chirp" sound.

cc: John S. Brazina, Director, Transportation and Engineering

581-FB.544HT0:03

801 Plum Street, Room 308 Cincinnati, Ohio 45202 (513) 352-3246



LEGISLATIVE AGENT/EMPLOYER INITIAL REGISTRATION STATEMENT

Charles	a L. Carbardt III	
Full Name_Charles	s H. Gerhardt III	
Occupation	Consultant	
Title/Position_Pres	sident, Development S	trategies Group
Business Address_7	00 Walnut Street Ste	150
Cincinnati	Street	Sulle Number 45202
City	State	Zip(+4)
Telephone Number (<u>(513</u>) <u>651-41</u>	00
Date of Engagemen	t as Legislative Agent 2/16/	2024
Date of Engagement		2024
EMPLOYER INF		
EMPLOYER INF	ORMATION	vestment Group
EMPLOYER INF	ORMATION ny or organization <u>Birkla In</u> eal estate development	vestment Group
EMPLOYER INF	ORMATION ny or organization <u>Birkla In</u>	vestment Group
EMPLOYER INF	ORMATION ny or organization <u>Birkla In</u> eal estate development 0 West Carmel Street Street IN	vestment Group and management Suite Number 46032
EMPLOYER INFO	ORMATION ny or organization <u>Birkla In</u> eal estate development 0 West Carmel Street	vestment Group and management
EMPLOYER INFO	ORMATION ny or organization <u>Birkla In</u> eal estate development 0 West Carmel Street Street IN	vestment Group and management Suite Number 46032
EMPLOYER INFO	ormation ny or organization <u>Birkla In</u> eal estate development 0 West Carmel Street Street IN State	vestment Group and management Suite Number 46032
EMPLOYER INF Full name of compart Type of Industry Re Business Address 2 Caramel City BRIEF DESCRIP	ormation ny or organization <u>Birkla In</u> eal estate development 0 West Carmel Street Street IN State	vestment Group and management Suite Number 46032 Zip(+4)

D. CATEGORICAL LISTING OF PRINCIPAL BUSINESS OR ACTIVITY OF EMPLOYER. PLEASE CHECK ALL THAT ARE APPLICABLE.

		V
Agriculture	Environment	X Real Estate/Housing
Alcohol/Tobacco	Financial Institutions/Consumer Finance	Retail and Commercial
Arts/Entertainment	Medical/Hospitals/Health Care	Service Business
Communications/Media	Insurance	Social Svs./Human Svs.
XContractors/Construction	Labor/Labor Organizations	Science and Technology
X County/Local Government	Legal	State Employees
Education	Manufacturer	State Government
Energy/Utilities	Public Interest	Transportation
THAT THE CONTENTS ARE TRUE AND	N THE PREPARATION AND COMPLETION ACCURATE TO THE BEST OF HIS OR HE AND SIGNED PERSONALLY BY THE NAME	R KNOWLEDGE.
oignature of Legislative Agent	February 26	6, 2024
Anthony W. Birkla Type or Print Name of Persons Signing for Employer BY:		
Manager	2/19/2024	
Tille	Date	

801 Plum Street, Room 308 Cincinnati, Ohio 45202 (513) 352-3246



LEGISLATIVE AGENT/EMPLOYER INITIAL REGISTRATION STATEMENT

	A.	LEGISLATIVE AGE	NT INFORMATION			
	1.	Full Name Douglas M	loormann			
	2.	OccupationC	onsultant			
	3.	Title/Position_Vice Pre	sident, Development S	Strategies Group		
	4.	Business Address 700 Walnut Street Ste 450				
		Cincinnati	OH State	45202 Zip(+4)		
	5.	Telephone Number (51				
	6.	Date of Engagement as	Legislative Agent 2/16/20	24		
	В.	EMPLOYER INFORT	MATION			
	1.	Full name of company or	r organization Birkla Inves	stment Group		
	2.	Type of Industry Real 6	estate development an	d management		
	3.	Business Address 20 W	lest Carmel Street			
		0	Street	Suite Number		
		Caramel Gity	State	46032 Zip(+4)		
28FE8*24A	C.	LEGISLATIVE AGE	ON OF THE TYPE OF LE NT'S ENGAGEMENT RI o real estate developm			

Alcohol/TobaccoArts/Entertainment	Financial Institutions/Consumer Finance	Retail and Commercial	
Arts/Entertainment	N. P. W. C. L. H. D. W. O.		
	Medical/Hospitals/Health Care	Service Business	
Communications/Media	Insurance	Social Svs./Human Sv	
X Contractors/Construction	Labor/Labor Organizations	Science and Technology	
X County/Local Government	Legal	State Employees	
Education	Manufacturer	State Government	
Energy/Utilities	Public Interest	Transportation	
THE CONTENTS ARE TRUE AND A GNATURES MUST BE ORIGINAL OUGIAS Moormann	ACCURATE TO THE BEST OF HIS OR HER	KNOWLEDGE.	
Int Name of Legislative Agent			
	X _Contractors/Construction	X _County/Local GovernmentLegal	

2/19/2024

Date

Manager

200400737

\$25.00 FILING FEE

Clerk of Council

801 Plum Street, Room 308 Cincinnati, Ohio 45202 (513) 352-3246

LEGISLATIVE AGENT/EMPLOYER INITIAL REGISTRATION STATEMENT

This statement must be filed with the Clerk of Council within ten (10) days of engagement. Please read instructions and review Section 112-5 prior to filing. There is a \$25.00 fee for this filing. Check or money order only made payable to "Clerk of Council". Upon termination of this engagement, there is an affirmative duty to notify the Clerk of Council within thirty (30) days) the form may be obtained from Clerk. ANY PERSON WHO KNOWINGLY FILES A FALSE STATEMENT IS GUILTY OF FALSIFICATION UNDER SECTION 2921.13 OF THE OHIO REVISED CODE, WHICH IS A MISDEMEANOR OF THE FIRST DEGREE.

A.	LEGISLATIVE AGENT INFORMATION
1.	Full Name Charles Gerhard +
2.	Occupation consultant
3.	Title/Position President & CEO
4.	Business Address 700 Walnut St. Suite 450 Cin whnot OH 45202 City State Zip(+4)
5.	Telephone Number (513 -) 651 - 4100
6.	Date of Engagement as Legislative Agent Feb. 1, 2024
В.	EMPLOYER INFORMATION
1.	Full name of company or organization
2.	Type of Industry public transportation Business Address 525 VMC St. Svite 500 Sulte Number
3.	Business Address 525 VMC St. Svite 500
	Street Sulle Number CMCMna-hi OH 452-02 Gly State Zip(+4)
C.	BRIEF DESCRIPTION OF THE TYPE OF LEGISLATION TO WHICH LEGISLATIVE AGENT'S ENGAGEMENT RELATES. I SSUES related to public transportation

OF EKK OF COUNCIL

GB:THUDZ:9AMP

	EWIPLOYER, PLEASE	CHECK ALL THAT ARE APPLICA	ABLE.
	Agriculture	Environment	Real Estate/Housing
	Alcohol/Tobacco	Financial institutions/Consumer Finance	Retail and Commercial
	Arts/Entertainment	Medical/Hospitals/Health Care	Service Business
	Communications/Media	insurance	Social Svs./Human Svs.
	Contractors/Construction	Labor/Labor Organizations	Science and Technology
	County/Local Government	Legal	State Employees
	Education	Manufacturer	State Government
	Energy/Utilities	Public Interest	Transportation
ALL	SIGNATURES MUST BE ORIGINA Charles H. Gerhardt, III	IL AND SIGNED PERSONALLY BY THE NAM	MED INDIVIDUAL,
Тура о	r Print Name of Legislative Agent		
	Signature or responsive regent) - 5	-2024
	BAM Nilver		
Тура о	r Print Name of Persons Bigning for Employer		
Тура о	1-017-C		

1074CU38 \$25.00 FILING FEE

Clerk of Council

\$210**4**00000000

801 Plum Street, Room 308 Cincinnati, Ohio 45202 (513) 352-3246

LEGISLATIVE AGENT/EMPLOYER INITIAL REGISTRATION STATEMENT

—— А.	LEGISLATIVE AGENT INFORMATION
1.	Full Name Charles Gerhardt
	consultant
2.	$0 \land c \land l \land l \vdash l \land P l \rangle$
3.	
4.	Business Address 700 Walnut St. Suite 450
	City State Suite Number Street US 207 State Zip(+4)
5.	Telephone Number (573) 651 - 4(00
6.	Date of Engagement as Legislative AgentFeb. 1, 2024
В.	EMPLOYER INFORMATION
1.	Full name of company or organization LADD
2.	Type of Industry human services
3.	Business Address 3603 Victory Pkwy Street Sulle Number
	Cincinnal of 45229 City State Zip(+4)
C.	BRIEF DESCRIPTION OF THE TYPE OF LEGISLATION TO WHICH LEGISLATIVE AGENT'S ENGAGEMENT RELATES.
	disabilities.

D. CATEGORICAL LISTING EMPLOYER. PLEASE CH		G OF PRINCIPA CHECK ALL TH	L BUSINESS OR A AT ARE APPLICA	ACTIVITY OF BLE.
	Agriculture	Environment		Real Estate/Housing
	Alcohol/Tobacco	Financial Insti	tutions/Consumer Finance	Retail and Commercial
	Arts/Entertainment	Medical/Hosp	itals/Health Care	Service Business
	Communications/Media	Insurance		Social Svs./Human Svs.
	Contractors/Construction	Labor/Labor C	organizations	Science and Technology
	County/Local Government	Legal		State Employees
	Education	Manufacturer		State Government
	Energy/Utilitles	Public Interes	t	Transportation
ALL	THE CONTENTS ARE TRUE AND SIGNATURES MUST BE ORIGINA Charles H. Gerhardt, III Print Name of Legislative Agent CHILLEL LAFTE		RSONALLY BY THE NAI	
	Spanatore of reflecting Wheter		Date	
Su Type o	san Brownknight r Print Name of Persons Signing for Employer Susan Brownkinght Signature for Employer			
	CEO Title		02/21/2024 Date	

801 Plum Street, Room 308 Cincinnati, Ohio 45202 (513) 352-3246

\$25.00 FILING FEE

202400739

LEGISLATIVE AGENT/EMPLOYER INITIAL REGISTRATION STATEMENT

	A.	LEGISLATIVE AGENT INFORMATION
	1.	Full Name_ Charles Gerhardt
	2.	Occupation Consultant Title/Position President + CEO
	3.	Title/Position_ President + CEO
	4.	Business Address 700 Walnut St. Svite 450 Sireet ON Suite Number 45202 City State Zip(+4)
	5.	Telephone Number (513) 651 - 4100
	6.	Date of Engagement as Legislative AgentFeb. 1, 2024
	В.	EMPLOYER INFORMATION
	1.	Full name of company or organization Holocaust + Humanity Center
	2.	Type of Industry MUSEUM, public education
	3.	Business Address 1301 Western Ave.
		Street Suite Number Circinati OH 45203 City State Zip(+4)
MUK,SdbMT;	C.	BRIEF DESCRIPTION OF THE TYPE OF LEGISLATION TO WHICH LEGISLATIVE AGENT'S ENGAGEMENT RELATES. Support for Holocaust education
TEBK OL COL	0	

D.	CATEGORICAL LISTING OF PRINCIPAL BUSINESS OR ACTIVITY OF
	EMPLOYER. PLEASE CHECK ALL THAT ARE APPLICABLE.

Agriculture	Environment	Real Estate/Housing
Alcohol/Tobacco	Financial Institutions/Consumer Finance	Retail and Commercial
Arts/Entertainment	Medical/Hospitals/Health Care	Service Business
Communications/Media	Insurance	Social Svs./Human Svs.
Contractors/Construction	Labor/Labor Organizations	Science and Technology
County/Local Government	Legal	State Employees
Education	Manufacturer	State Government
	Public Interest	Transportation
Energy/Utilitles		
	HEREBY CERTIFY THAT ALL REASO	
THAT THE CONTENTS ARE TRUE AND A ALL SIGNATURES MUST BE ORIGINAL. Charles H. Gerhardt, III Type or Print Name of Legislative Agent CHICALHE	N THE PREPARATION AND COMPLETION ACCURATE TO THE BEST OF HIS OR HE AND SIGNED PERSONALLY BY THE NA	R KNOWLEDGE.
Signature of Employer Signature for Employer	ungeds)	
Chuf Comminty Enjerance External Kelator	2-15- algiu	24

801 Plum Street, Room 308 Cincinnati, Ohio 45202 (513) 352-3246 \$25.00 FILING FEE

LEGISLATIVE AGENT/EMPLOYER INITIAL REGISTRATION STATEMENT

A.	LEGISLATIVE AGENT INFORMATION
1.	Full Name_ Charles Gerhardt
2. 3.	Occupation CMSVI tant Title/Position President + CEO
	700 blong Ton blo layet St. Svite 450
4.	Business Address 700 Walnut St. Svite 450 Street OH 45202 City State Zip(+4)
5.	Telephone Number ()
6.	Telephone Number (_513) _851-4100 Date of Engagement as Legislative Agent Feb. 1, 2024
В.	EMPLOYER INFORMATION
1.	Full name of company or organization MORTAK
2.	Type of Industry entreneurship Support
3.	Business Address POBOX 2344 Komper Lane Unit 6202 Street Suite Number Chahnati DH 45206 Gity (State Zip(+4)
	City State Zip(+4)
C.	LEGISLATIVE AGENT'S ENGAGEMENT RELATES.
CIMHR'24PM1	Support for entrepreneurship efforts,
oo io Witto	
OLERK OF 08	

Charles H. Gerhardt, III pe or Print Name of Legislative Agent CHUCHTH Signature or Legislative Agent Allen Woods pe or Print Name of Persons Signing for Employer Y: Cofgentur for Employer Co-founder & CEO	Date 02.20.2	-2024
Signature or Legislative Agent Signature or Legislative Agent Allen Woods The or Print Name of Persons Signing for Employer Y:		-2024
Signature or Legislative Agent Signature or Legislative Agent Allen Woods		-2024
Signature or Legislative Agent Signature or Legislative Agent Allen Woods		-2024
pe or Print Name of Legislative Agent CCHC Loth TB		-2024
		-2024
		- 1 60 M
LL SIGNATURES MUST BE ORIGINA	L AND SIGNED PERSONALLY BY THE NAM	MED INDIVIDUAL.
	ACCURATE TO THE BEST OF HIS OR HER	
LIGENCE HAVE BEEN UNDERTAKEN	D HEREBY CERTIFY THAT ALL REASON IN THE PREPARATION AND COMPLETION	I OF THIS STATEMENT AN
Energy/Utilities	Public Interest	Transportation
Education	Manufacturer	State Government
County/Local Government	Legal	State Employees
Contractors/Construction	Labor/Labor Organizations	Science and Technolog
Communications/Media	Insurance	Social Svs./Human Sv
	Medical/Hospitals/Health Care	Service Business
Arts/Entertainment		Retail and Commercial
AgricultureAlcohol/TobaccoArts/Entertainment	Financial Institutions/Consumer Finance	

801 Plum Street, Room 308 Cincinnati, Ohio 45202 (513) 352-3246

\$25.00 FILING FEE



LEGISLATIVE AGENT/EMPLOYER INITIAL REGISTRATION STATEMENT

	A.	LEGISLATIVE AGEN	IT INFORMATION		
	1.	Full Name Douglas I	Moormann		
	2.	OccupationCo	nsultant		
	3.	Title/Position_Vice Pre	sident, Development	Strategies Group	-
	4.	Business Address 700 \	Walnut Street Ste 450) Suite Number	
		Cincinnati	.OH	45202 ⁻	
		City	State	Zip(+4)	
	5.	Telephone Number (_51;	<u>651-4100</u>)	
	6.	Date of Engagement as I	egislative Agent 2/16/20	24	
				5	
	B.	EMPLOYER INFORM	MATION		
	1.	Full name of company or	organization_O'Rourke	Wrecking Company	
	2.	Type of Industry Consti	ruction and demolition	1	
	3.	Business Address 660 L	unken Park Dr		
	0.	Buomoco / ludroso	Street	Suite Number	
		Cincinnati	OH State	45226 Zip(+4)	
		ony	Sidie	Σ :μ(τ4)	
W.					
HAPP. 2 CIPAT:	C.			EGISLATION TO WHICH	
		LEGISLATIVE AGEN	IT'S ENGAGEMENT R	ELATES.	
		Activities real estat	e development and m	anagement	
LERK OF CO	0			en de la companya de	/

D. CATEGORICAL LISTING OF PRINCIPAL BUSINESS OR ACTIVITY OF EMPLOYER. PLEASE CHECK ALL THAT ARE APPLICABLE.

		X Real Estate/Housing
Agriculture	Environment	X Real Estate/Housing
Alcohol/Tobacco	Financial Institutions/Consumer Finance	Retail and Commercial
Arts/Entertainment	Medical/Hospitals/Health Care	Service Business
Communications/Media	Insurance	Social Svs./Human Svs.
XContractors/Construction	Labor/Labor Organizations	Science and Technology
County/Local Government	Legal	State Employees
Education	Manufacturer	State Government
Energy/Utilities	Public Interest	Transportation
ALL SIGNATURES MUST BE ORIGINAL A	ND SIGNED PERSONALLY BY THE NAM	IED INDIVIDUAL.
Type or Print Name of Legislative Agent Manual Manua		
Signature of Legislative Agent	Date	
Ryan Faulhaber, CFO		
Type or Print Name of Persons Signing for Employer BY: Signature for Employer		
	2/18/24	

202400144

Clerk of Council

\$25.00 FILING FEE

801 Plum Street, Room 308 Cincinnati, Ohio 45202 (513) 352-3246

LEGISLATIVE AGENT/EMPLOYER INITIAL REGISTRATION STATEMENT

This statement must be filed with the Clerk of Council within ten (10) days of engagement. Please read instructions and review Section 112-5 prior to filing. There is a \$25.00 fee for this filing. Check or money order only made payable to "Clerk of Council". Upon termination of this engagement, there is an affirmative duty to notify the Clerk of Council within thirty (30) days) the form may be obtained from Clerk. ANY PERSON WHO KNOWINGLY FILES A FALSE STATEMENT IS GUILTY OF FALSIFICATION UNDER SECTION 2921.13 OF THE OHIO REVISED CODE, WHICH IS A MISDEMEANOR OF THE FIRST DEGREE.

LEGISLATIVE AGENT INFORMATION
Full Name J. Douglas Moormann
OccupationConsultant
Title/Position Vice President Development Strategies Group
Business Address 700 Walnut Street, Suite 400
Cincinnati, OH 45202
City State Zip(+4)
Telephone Number (_513-237-2466
Date of Engagement as Legislative Agent
EMPLOYER INFORMATION
Full name of company or organizationRiver Metals Recycling
Type of Industry Metal Recycling
Business Address_ 334 Beechwood Rd. #401
Street Suite Number Ft. Mitchell, KY 41017
City State Zip(+4)
BRIEF DESCRIPTION OF THE TYPE OF LEGISLATION TO WHICH LEGISLATIVE AGENT'S ENGAGEMENT RELATES. Real estate issues, environmental issues and economic development

CHAPP'SAPHI:53

D.		G OF PRINCIPAL BUSINESS OR A CHECK ALL THAT ARE APPLICAE	
	Agriculture	Environment	Real Estate/Housing
	Alcohol/Tobacco	Financial Institutions/Consumer Finance	Retail and Commercial
	Arts/Entertainment	Medical/Hospitals/Health Care	Service Business
	Communications/Media	Insurance	Social Svs./Human Svs.
	Contractors/Construction	Labor/Labor Organizations	Science and Technology
	County/Local Government	Legal	State Employees
	Education	X Manufacturer	State Government
	Energy/Utilities	Public Interest	Transportation
		D ACCURATE TO THE BEST OF HIS OR HER	
	. Douglas Moormann		
Type of P	Mula Manna	1/8/2024	
	Signature of Legislative Agent	Date	
R	Riand S. LAPPIN		
Type or P	rint Name of Persons Signing for Employer		
(Signature for Englisher Withough	1/8/24	

200400745

Clerk of Council

801 Plum Street, Room 308 Cincinnati, Ohio 45202 (513) 352-3246 \$25.00 FILING FEE

LEGISLATIVE AGENT/EMPLOYER INITIAL REGISTRATION STATEMENT

	A.	LEGISLATIVE AGENT INFORMATION
	1.	Full Name_ James Benedict
	2.	Occupation Consultant
	3.	Title/Position Vice President -G56
	4.	Business Address 700 Walnut St. Svite 450
		Chahnati Street Sulle Number 45207 City State Zip(+4)
	5.	Telephone Number (513) 651 - 4100
	6.	Date of Engagement as Legislative Agent
	B.	EMPLOYER INFORMATION
	1.	Full name of company or organization Lighthouse Yorth Services
	2.	Type of Industry SOCIAL SERVICE NOW PROFIT
	3.	Business Address 401 E. Mc Millah
		Sircet Suite Number City State 1 4506 Zip(+4)
	C,	BRIEF DESCRIPTION OF THE TYPE OF LEGISLATION TO WHICH LEGISLATIVE AGENT'S ENGAGEMENT RELATES.
ABITUILT NUUL		ACTIVITY RELATED TO FUNDING AND OPERATIONS OF
GRITHOPS, SHOW I : 52		SHELTER AND PRELATED SERVICES FOR YOUTH IN CINKINNATI.
CLERK OF COUN		

Agriculture	Environment	Real Estate/Housing	
Alcohol/Tobacco	Financial Institutions/Consumer Finance	Retail and Commercial	
Arts/Entertainment	Medical/Hospitals/Health Care	Service Business	
Communications/Media	Insurance	Social Svs./Human Svs.	
Contractors/Construction	Labor/Labor Organizations	Science and Technology	
County/Local Government	Legal	State Employees	
Education	Manufacturer	State Government	
Energy/Utilities	Public Interest	Transportation	
DILIGENCE HAVE BEEN UNDERTAKE	IED HEREBY CERTIFY THAT ALL REASON N IN THE PREPARATION AND COMPLETION	OF THIS STATEMENT AND	
DILIGENCE HAVE BEEN UNDERTAKEI THAT THE CONTENTS ARE TRUE AN ALL SIGNATURES MUST BE ORIGIN. JAMES BENEDICT	IED HEREBY CERTIFY THAT ALL REASON IN THE PREPARATION AND COMPLETION ID ACCURATE TO THE BEST OF HIS OR HER AL AND SIGNED PERSONALLY BY THE NAM	OF THIS STATEMENT AND R KNOWLEDGE.	
DILIGENCE HAVE BEEN UNDERTAKEI THAT THE CONTENTS ARE TRUE AN ALL SIGNATURES MUST BE ORIGIN.	N IN THE PREPARATION AND COMPLETION ID ACCURATE TO THE BEST OF HIS OR HEF	OF THIS STATEMENT AND R KNOWLEDGE.	

A.

801 Plum Street, Room 308 Cincinnati, Ohio 45202 (513) 352-3246



LEGISLATIVE AGENT/EMPLOYER INITIAL REGISTRATION STATEMENT

This statement must be filed with the Clerk of Council within ten (10) days of engagement. Please read instructions and review Section 112-5 prior to filing. There is a \$25.00 fee for this filing. Check or money order only made payable to "Clerk of Council". Upon termination of this engagement, there is an affirmative duty to notify the Clerk of Council within thirty (30) days) the form may be obtained from Clerk. ANY PERSON WHO KNOWINGLY FILES A FALSE STATEMENT IS GUILTY OF FALSIFICATION UNDER SECTION 2921.13 OF THE OHIO REVISED CODE, WHICH IS A MISDEMEANOR OF THE FIRST DEGREE.

LEGISLATIVE AGENT INFORMATION

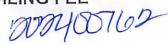
		Day a Cacher
	1.	Full NameAnne Sester
	2.	Occupationconsultant
	3.	Title/Position_ Drog Prblic Aggarts - GSG Business Address_ 700 Walnut St. Suite 450
	4.	Business Address 700 Walnut St. Suite 450 Street Sulle Number
		Channati Off 45208 City State Zip(+4)
	5.	Telephone Number (57)) W(6-9192
	6.	Date of Engagement as Legislative Agent February (20)
	В.	EMPLOYER INFORMATION
	1.	Full name of company or organization Bething House Services
	2.	Type of Industry human services
	3.	Business Address 4769 Reading Road Street Suite Number
		City Street O Suite Number Street O Suite Number Street O Suite Number Zip(+4)
AAR'24PKI.E	C.	BRIEF DESCRIPTION OF THE TYPE OF LEGISLATION TO WHICH LEGISLATIVE AGENT'S ENGAGEMENT RELATES.
	10	Support for homeless families

D. CATEGORICAL LISTING OF PRINCIPAL BUSINESS OR ACTIVITY OF EMPLOYER. PLEASE CHECK ALL THAT ARE APPLICABLE.

Agriculture	Environment	Real Estate/Housing
Alcohol/Tobacco	Financial Institutions/Consumer Finance	Retail and Commercial
Arts/Entertainment	Medical/Hospitals/Health Care	Service Business
Communications/Media	Insurance	Social Svs./Human Svs.
Contractors/Construction	Labor/Labor Organizations	Science and Technology
County/Local Government	Legal	State Employees
Education	Manufacturer	State Government
Energy/Utilities	Public Interest	Transportation
DILIGENCE HAVE BEEN UNDERTAKEN IF THAT THE CONTENTS ARE TRUE AND	O HEREBY CERTIFY THAT ALL REASON THE PREPARATION AND COMPLETION ACCURATE TO THE BEST OF HIS OR HE AND SIGNED PERSONALLY BY THE NA	N OF THIS STATEMENT AND R KNOWLEDGE.
Signature of Legislative Agent	Date	10001
Mar quret J Die VKE Type or Print Néme of Persons Signing for Employer	<u>rs</u> ,	
BY: M Kuhler	0	
Signature for Employer	2/15/2	2024

A.

801 Plum Street, Room 308 Cincinnati, Ohio 45202 (513) 352-3246 \$25.00 FILING FEE



LEGISLATIVE AGENT/EMPLOYER INITIAL REGISTRATION STATEMENT

This statement must be filed with the Clerk of Council within ten (10) days of engagement. Please read instructions and review Section 112-5 prior to filing. There is a \$25.00 fee for this filing. Check or money order only made payable to "Clerk of Council". Upon termination of this engagement, there is an affirmative duty to notify the Clerk of Council within thirty (30) days) the form may be obtained from Clerk. ANY PERSON WHO KNOWINGLY FILES A FALSE STATEMENT IS GUILTY OF FALSIFICATION UNDER SECTION 2921.13 OF THE OHIO REVISED CODE, WHICH IS A MISDEMEANOR OF THE FIRST DEGREE.

LEGISLATIVE AGENT INFORMATION

1.	Full NameAne Sester
2.	Occupation Con Sultant
3.	Dico Public Arrais 656
4.	Business Address 750 Walnut St. 450
	City State Suite Number Street Suite Number 45 70 2 Zip(+4)
5.	686-9197
6.	Date of Engagement as Legislative Agent
В	
1	
2	
3	PARAY 1344 You are lane Unit 6702
	City City USZO6 Zip(+4)
MONTH AND	
) PARRYZGRAST	BRIEF DESCRIPTION OF THE TYPE OF LEGISLATION TO WHICH LEGISLATIVE AGENT'S ENGAGEMENT RELATES. Support for entrepreneurship efforts,
TEBK OE CONN	

D. CATEGORICAL LISTING OF PRINCIPAL BUSINESS OR ACTIVITY OF EMPLOYER. PLEASE CHECK ALL THAT ARE APPLICABLE.

	Agriculture	Environment	Real Estate/Housing
	Alcohol/Tobacco	Financial Institutions/Consumer Finance	Retail and Commercial
	Arts/Entertainment	Medical/Hospitals/Health Care	Service Business
	Communications/Media	Insurance	Social Svs./Human Svs.
	Contractors/Construction	Labor/Labor Organizations	Science and Technology
	County/Local Government	Legal	State Employees
	Education	Manufacturer	State Government
	Energy/Utilities	Public Interest	Transportation
Type or Pri	Signature of Legislative Agent Signature of Legislative Agent Signature of Legislative Agent Allen Woods Int Name of Persons Signing for Employer	AND SIGNED PERSONALLY BY THE NA	AMED INDIVIDUAL.
BY:	Signature for Employer		
C	Co-founder & CEO	02.24	.2024
	Trut -	Date	

801 Plum Street, Room 308 Cincinnati, Ohio 45202 (513) 352-3246 \$25.00 FILING FEE



LEGISLATIVE AGENT/EMPLOYER INITIAL REGISTRATION STATEMENT

A.	LEGISLATIVE AGENT INFORMATION
1.	Full Name_ James Benedict.
2.	Occupation & Consultant
3.	Title/PositionVice President
	700 Walnut St. 450
4.	Business Address 700 Walnut St. 450 Chahnah 0H 45202 City State Zip(+4)
	Chahnati OH 45202
	City State Zip(+4)
5.	Telephone Number (513)651 - 4(00
6.	Date of Engagement as Legislative Agent
В.	EMPLOYER INFORMATION
1.	Full name of company or organization MORTAR
2.	Type of Industry entreneurship Support
3.	Business Address POBOX 2344 Kemper Lane Unit 6202
	Con Jana + 1 24 452-26
	City (State US206
B:8H4PZ'9AME'	BRIEF DESCRIPTION OF THE TYPE OF LEGISLATION TO WHICH
6.	LEGISLATIVE AGENT'S ENGAGEMENT RELATES
	Charact for entre are nour ship efforts.
	Support for entrepreneurship efforts.
CLERK OF CO	

	EMPLOYER. PLEASE	Environment	Real Estate/Housing
	Agriculture		
	Alcohol/Tobacco	Financial Institutions/Consumer Finance	Retail and Commercial
	Arts/Entertainment	Medical/Hospitals/Health Care	Service Business
	Communications/Media	Insurance	Social Svs./Human Svs.
	Contractors/Construction	Labor/Labor Organizations	Science and Technology
	County/Local Government	Legal	State Employees
	Education	Manufacturer	State Government
	Energy/Utilities	Public Interest	Transportation
DILIG	NCE HAVE BEEN UNDERTAKEN	ED HEREBY CERTIFY THAT ALL REASON IN THE PREPARATION AND COMPLETION	OF THIS STATEMENT AND
DILIG THAT	ENCE HAVE BEEN UNDERTAKEN THE CONTENTS ARE TRUE AN		OF THIS STATEMENT AND R KNOWLEDGE.
DILIG THAT	ENCE HAVE BEEN UNDERTAKEN THE CONTENTS ARE TRUE AN	IN THE PREPARATION AND COMPLETION D ACCURATE TO THE BEST OF HIS OR HER	OF THIS STATEMENT AND R KNOWLEDGE.
DILIG THAT ALL S	ENCE HAVE BEEN UNDERTAKEN THE CONTENTS ARE TRUE ANI IGNATURES MUST BE ORIGINA	IN THE PREPARATION AND COMPLETION D ACCURATE TO THE BEST OF HIS OR HER	OF THIS STATEMENT AND R KNOWLEDGE.
DILIG THAT ALL S	TAMES BEWEDICT	IN THE PREPARATION AND COMPLETION D ACCURATE TO THE BEST OF HIS OR HER	OF THIS STATEMENT AND R KNOWLEDGE.
DILIG THAT ALL S	TAMES BEWEDICT	IN THE PREPARATION AND COMPLETION D ACCURATE TO THE BEST OF HIS OR HER	OF THIS STATEMENT AND R KNOWLEDGE.
DILIG THAT ALL S	TAMES BENEDICT Print Name of Legisletive Agent	IN THE PREPARATION AND COMPLETION D ACCURATE TO THE BEST OF HIS OR HER	OF THIS STATEMENT AND R KNOWLEDGE.
THAT ALL S	THE CONTENTS ARE TRUE AND THE CONTENTS ARE TRUE AND SIGNATURES MUST BE ORIGINATED TO THE PRINT OF LEGISLATIVE Agent Signature of Legislative Agent	IN THE PREPARATION AND COMPLETION D ACCURATE TO THE BEST OF HIS OR HER	OF THIS STATEMENT AND R KNOWLEDGE.
THAT ALL S	THE CONTENTS ARE TRUE AND IGNATURES MUST BE ORIGINATED TO SIgnature of Legislative Agent Allen Woods	IN THE PREPARATION AND COMPLETION D ACCURATE TO THE BEST OF HIS OR HER	OF THIS STATEMENT AND R KNOWLEDGE.

02.20.2024

Date

D.

Co-Founder & CEO

801 Plum Street, Room 308 Cincinnati, Ohio 45202 (513) 352-3246



LEGISLATIVE AGENT/EMPLOYER INITIAL REGISTRATION STATEMENT

This statement must be filed with the Clerk of Council within ten (10) days of engagement. Please read instructions and review Section 112-5 prior to filing. There is a \$25.00 fee for this filing. Check or money order only made payable to "Clerk of Council". Upon termination of this engagement, there is an affirmative duty to notify the Clerk of Council within thirty (30) days) the form may be obtained from Clerk. ANY PERSON WHO KNOWINGLY FILES A FALSE STATEMENT IS GUILTY OF FALSIFICATION UNDER SECTION 2921.13 OF THE OHIO REVISED CODE, WHICH IS A MISDEMEANOR OF THE FIRST DEGREE.

LECICL ATIVE ACENT INFORMATION

A.	LEGISLATIVE AGENT INFORMATION
1.	Full Name James Benedict
2.	OccupationConsultant
3.	Title/Position_ Vice President
4.	Business Address 700 Walnut St. Svite 450
	Chunnati OH 45207 City State Zip(+4)
5.	Telephone Number (513)651-4100
6.	Date of Engagement as Legislative AgentFeb. 1, 2024
B.	EMPLOYER INFORMATION
1.	Full name of company or organization Holocavst + Humanity Cente
2.	Type of Industry Museum public education
3.	Business Address 1301 Western Ave. Street Suite Number
	Cincinnati OH 45203 City State OH 25203
C.	BRIEF DESCRIPTION OF THE TYPE OF LEGISLATION TO WHICH LEGISLATIVE AGENT'S ENGAGEMENT RELATES.
SMAR'24AM	support for Holocaust education

	<u> </u>		Dool Fatato 4.1
	Agriculture	Environment	Real Estate/He
	Alcohol/Tobacco	Financial Institutions/Consumer Finance	Retail and Cor
	Arts/Entertainment	Medical/Hospitals/Health Care	Service Busin
	Communications/Media	tnsurance	Social Svs./Hu
	Contractors/Construction	Labor/Labor Organizations	Science and T
	County/Local Government	Legal	State Employe
	Education	Manufacturer	State Governm
	Energy/Utilities	Public Interest	Transportation
DILIG THAT	ENCE HAVE BEEN UNDERTAKEN THE CONTENTS ARE TRUE AND	ED HEREBY CERTIFY THAT ALL REASON IN THE PREPARATION AND COMPLETION O ACCURATE TO THE BEST OF HIS OR HER L AND SIGNED PERSONALLY BY THE NAM	OF THIS STATEM R KNOWLEDGE.
DILIG THAT ALL	ENCE HAVE BEEN UNDERTAKEN THE CONTENTS ARE TRUE AND	IN THE PREPARATION AND COMPLETION DACCURATE TO THE BEST OF HIS OR HER L AND SIGNED PERSONALLY BY THE NAM	OF THIS STATEMING KNOWLEDGE.
DILIG THAT ALL	ENCE HAVE BEEN UNDERTAKEN THE CONTENTS ARE TRUE AND SIGNATURES MUST BE ORIGINAL SAMES BENEDICT	IN THE PREPARATION AND COMPLETION DACCURATE TO THE BEST OF HIS OR HER L AND SIGNED PERSONALLY BY THE NAM	OF THIS STATEMI R KNOWLEDGE. IED INDIVIDUAL.
THAT ALL	ENCE HAVE BEEN UNDERTAKEN THE CONTENTS ARE TRUE AND SIGNATURES MUST BE ORIGINAL Print Name of Legislativo Agent	IN THE PREPARATION AND COMPLETION DIACCURATE TO THE BEST OF HIS OR HER LAND SIGNED PERSONALLY BY THE NAME TO THE NAME OF THE N	OF THIS STATEMI R KNOWLEDGE. IED INDIVIDUAL.
THAT ALL	ENCE HAVE BEEN UNDERTAKEN THE CONTENTS ARE TRUE AND SIGNATURES MUST BE ORIGINAL Print Namo of Legislativo Agent Signature or Legislativo Agent ACLUL UNGLO	IN THE PREPARATION AND COMPLETION DIACCURATE TO THE BEST OF HIS OR HER LAND SIGNED PERSONALLY BY THE NAME TO THE NAME OF THE N	OF THIS STATEMI R KNOWLEDGE. IED INDIVIDUAL.

801 Plum Street, Room 308 Cincinnati, Ohio 45202 (513) 352-3246



LEGISLATIVE AGENT/EMPLOYER INITIAL REGISTRATION STATEMENT

	A.	LEGISLATIVE AGENT INFORMATION
	1.	Full Name Anne Sester
	2.	Occupation Consultant Title/Position Dr. of Public Agrans, 656 Business Address 700 Walnut St. 450 Street Street Street
	3.	Title/Position Div of Public Amary, 656
	4.	Business Address 700 Walnut St. 450
		Cinchnati OH 45202
		City State Zip(+4)
	5.	Telephone Number (5 13) 686 - 919 7
	6.	Date of Engagement as Legislative Agent Feb. 1, 2024
	B.	EMPLOYER INFORMATION
	1.	Full name of company or organization Holocaust + Humanity Center
	2.	Type of Industry MUSEUM, public education
	3.	Business Address 1301 Western Ave.
		Street Suite Number Cincinnati OM 45203 City State Zip(+4)
		City State Zlp(+4)
9R'24AHB:32	C.	BRIEF DESCRIPTION OF THE TYPE OF LEGISLATION TO WHICH
		LEGISLATIVE AGENT'S ENGAGEMENT RELATES.
		support for Holocaust education
TONOON TO WA		
ERK OF COUNCIL	10	

D. CATEGORICAL LISTING OF PRINCIPAL BUSINESS OR ACTIVITY OF EMPLOYER. PLEASE CHECK ALL THAT ARE APPLICABLE.

Agriculture	Environment	Real Estate/Housing
Alcohol/Tobacco	Financial Institutions/Consumer Finance	Retail and Commercial
Arts/Entertainment	Medical/Hospitals/Health Care	Service Business
Communications/Media	Insurance	Social Svs./Human Svs.
•	nsuranceLabor/Labor Organizations	Science and Technology
Contractors/Construction		State Employees
County/Local Government	Legal	•
Education	Manufacturer	State Government
Energy/Utilities	Public Interest	Transportation
THAT THE CONTENTS ARE TRUE AND A	2 14 2 Date	R KNOWLEDGE.

801 Plum Street, Room 308 Cincinnati, Ohio 45202 (513) 352-3246



LEGISLATIVE AGENT/EMPLOYER INITIAL REGISTRATION STATEMENT

Α.	LEGISLATIVE AGENT INFORMATION
1.	Full Name_ Anne Sesler
2.	Occupation Consultant
3.	Title/Position
4.	Full Name
	City State Zip(+4)
5.	Telephone Number (513) 651 - 4(00
6.	Date of Engagement as Legislative Agent Feb. 1, 2024
В.	EMPLOYER INFORMATION
1.	Full name of company or organization LADD
2.	Type of Industry human Services
3.	Business Address 3603 Victory PKWY Street Suite Number
	City Cincinnal 04 45229
C.	BRIEF DESCRIPTION OF THE TYPE OF LEGISLATION TO WHICH LEGISLATIVE AGENT'S ENGAGEMENT RELATES.
EMAR'24AM8:S	Support for people living with developmental disabilities.
CLERK OF COU	

D.		G OF PRINCIPAL BUSINESS OR A CHECK ALL THAT ARE APPLICA		
	Agriculture	Environment	Real Estate/Housing	
	Alcohol/Tobacco	Financial Institutions/Consumer Finance	Retail and Commercial	
	Arts/Entertainment	Medical/Hospitals/Health Care	Service Business	
	Communications/Media	Insurance	X_Social Svs./Human Svs.	
	Contractors/Construction	Labor/Labor Organizations	Science and Technology	
	County/Local Government	Legal	State Employees	
	Education	Manufacturer	State Government	
	Energy/Utilities	Public Interest	Transportation	
ALL:		AL AND SIGNED PERSONALLY BY THE NAM	MED INDIVIDUAL.	
	Anne Ses	ler		
Type or	Anne Ses r Print Name of Legislative Agent Me Ale Signature of Legislative Agent	2/15) Date	2024	
Su Type or	Isan Brownknight r Print Name of Persons Signing for Employer			
<u>BY:</u>	Sysan Brownkinght			
	CEO	02/01/2024		

Date

801 Plum Street, Room 308 Cincinnati, Ohio 45202 (513) 352-3246



LEGISLATIVE AGENT/EMPLOYER INITIAL REGISTRATION STATEMENT

	A.	LEGISLATIVE AGENT INFORMATION
	1.	Full Name Anne Sester
	2.	Occupation Con soltant
	3.	Title/Position Dir of Public Aggains, 656
	4.	Business Address 700 Walnut St. 450 City State OH 45202 State Zip(+4)
	5.	Telephone Number (513) 686-9192
	6.	Date of Engagement as Legislative Agent Feb. 1, 2024
	В.	EMPLOYER INFORMATION
	1.	Full name of company or organization
	2.	Type of Industry public transportation Business Address 525 VMc St. Suite 500
	3.	Business Address 525 VMC St. Svite 500
		Street Sulte Number City State OH 452-02 City State Zip(+4)
	C.	BRIEF DESCRIPTION OF THE TYPE OF LEGISLATION TO WHICH LEGISLATIVE AGENT'S ENGAGEMENT RELATES. ISSUES related to public transportation
SMARY2day		

D. CATEGORICAL LISTING OF PRINCIPAL BUSINESS OR ACTIVITY OF EMPLOYER. PLEASE CHECK ALL THAT ARE APPLICABLE.

Agriculture	Environment	Real Estate/Housing
Alcohol/Tobacco	Financial Institutions/Consumer Finance	Retail and Commercial
Arts/Entertainment	Medical/Hospitals/Health Care	Service Business
Communications/Media	Insurance	Social Svs./Human Svs.
Contractors/Construction	Labor/Labor Organizations	Science and Technology
County/Local Government	Legal	State Employees
Education	Manufacturer	State Government
Energy/Utilitles	Public Interest	Transportation
DILIGENCE HAVE BEEN UNDERTAKEN IN THAT THE CONTENTS ARE TRUE AND A ALL SIGNATURES MUST BE ORIGINAL	CCURATE TO THE BEST OF HIS OR HEF	OF THIS STATEMENT AND KNOWLEDGE.
Type or Print Name of Legislative Agent		
Anne Deslu	2./14/20	224
Signature of Legislative Agent Roy M, LL e Type or Print Name of Persons Signing for Employer	Date	
BY: Signature for Employer		/
Govern most the Latio	Date Date	12024

Clerk of Council

801 Plum Street, Room 308 Cincinnati, Ohio 45202 (513) 352-3246 \$25.00 FILING FEE

707400768

LEGISLATIVE AGENT/EMPLOYER INITIAL REGISTRATION STATEMENT

This statement must be filed with the Clerk of Council within ten (10) days of engagement. Please read instructions and review Section 112-5 prior to filing. There is a \$25.00 fee for this filing. Check or money order only made payable to "Clerk of Council". Upon termination of this engagement, there is an affirmative duty to notify the Clerk of Council within thirty (30) days) the form may be obtained from Clerk. ANY PERSON WHO KNOWINGLY FILES A FALSE STATEMENT IS GUILTY OF FALSIFICATION UNDER SECTION 2921.13 OF THE OHIO REVISED CODE, WHICH IS A MISDEMEANOR OF THE FIRST DEGREE.

LEGISLATIVE AGENT INFORMATION
Full Name James Benedict
Occupation Consultant
Title/Position Vice 1 re Sident
Business Address 700 Walnut St. Suite 450 Street 845082 City State 245082
Chahran' OH 452082
Telephone Number (573) 651-4100 Date of Engagement as Legislative Agent Feb. 1, 2024
EMPLOYER INFORMATION Full name of company or organization
Two of Industry nublic transportation
Type of Industry public transportation Business Address 525 VMC St. Svite 500 Street Sulle Number
Chahrah, OH 452-02
City State / Zip(+4)
BRIEF DESCRIPTION OF THE TYPE OF LEGISLATION TO WHICH LEGISLATIVE AGENT'S ENGAGEMENT RELATES. ISSUES related to public transportation

SHAPS'SAMB: 32

D. CATEGORICAL LISTING OF PRINCIPAL BUSINESS OR ACTIVITY OF EMPLOYER. PLEASE CHECK ALL THAT ARE APPLICABLE.

	Agriculture	Environment	Real Estate/Housing
	Alcohol/Tobacco	Financial Institutions/Consumer Finance	Retail and Commercial
	Arts/Entertainment	Medical/Hospitals/Health Care	Service Business
	Communications/Media	Insurance	Social Svs./Human Svs.
	Contractors/Construction	Labor/Labor Organizations	Science and Technology
	County/Local Government	Legal	State Employees
	Education	Manufacturer	State Government
	Energy/Utilities	Public Interest	Transportation
			•
DILIGEN THAT T	NCE HAVE BEEN UNDERTAKEN I THE CONTENTS ARE TRUE AND	D HEREBY CERTIFY THAT ALL REASON N THE PREPARATION AND COMPLETION ACCURATE TO THE BEST OF HIS OR HE AND SIGNED PERSONALLY BY THE NAME 2 14 2	N OF THIS STATEMENT AND R KNOWLEDGE. MED INDIVIDUAL.
Type or Pri	Int Name of Persons Signing for Employer Signature for Employer Let 1 Ment Let lone	tom 2/161	174

Clerk of Council

801 Plum Street, Room 308 Cincinnati, Ohio 45202 (513) 352-3246 \$25.00 FILING FEE

LEGISLATIVE AGENT/EMPLOYER INITIAL REGISTRATION STATEMENT

This statement must be filed with the Clerk of Council within ten (10) days of engagement. Please read instructions and review Section 112-5 prior to filing. There is a \$25.00 fee for this filing. Check or money order only made payable to "Clerk of Council". Upon termination of this engagement, there is an affirmative duty to notify the Clerk of Council within thirty (30) days) the form may be obtained from Clerk. ANY PERSON WHO KNOWINGLY FILES A FALSE STATEMENT IS GUILTY OF FALSIFICATION UNDER SECTION 2921.13 OF THE OHIO REVISED CODE, WHICH IS A MISDEMEANOR OF THE FIRST DEGREE.

· ·	A. LEGISLATIVE AGENT INFORMATION
1	. Full Name_ James Benedict
2	2. Occupation Consultant
3	3. Title/PositionVice President
2	4. Business Address 700 Walnut St. Svite 450
	City State Suite Number U5 20 d
	5. Telephone Number (513) 651 - 4(00
	6. Date of Engagement as Legislative Agent February 1, 2024
	B. EMPLOYER INFORMATION
	1. Full name of company or organization Bethany House Services
	2. Type of Industry NOWIN SET TYPES
	3. Business Address 4769 Reading Road Street Suite Number
	Channati DH 45237 City State Zip(+4)
	C. BRIEF DESCRIPTION OF THE TYPE OF LEGISLATION TO WHICH LEGISLATIVE AGENT'S ENGAGEMENT RELATES.
	Support for homeless families
48:32 GAN S.32	
CLERK OF COUNCIL	

D. CATEGORICAL LISTING OF PRINCIPAL BUSINESS OR ACTIVITY OF EMPLOYER. PLEASE CHECK ALL THAT ARE APPLICABLE.

Agriculture	Environment	Real Estate/Housing
Alcohol/Tobacco	Financial Institutions/Consumer Finance	Retail and Commercial
Arts/Entertainment	Medical/Hospitals/Health Care	Service Business
Communications/Media	Insurance	Social Svs./Human Svs.
Contractors/Construction	Labor/Labor Organizations	Science and Technology
County/Local Government	Legai	State Employees
Education	Manufacturer	State Government
Energy/Utilities	Public Interest	Transportation
THAT THE CONTENTS ARE TRUE AND	N THE PREPARATION AND COMPLETION ACCURATE TO THE BEST OF HIS OR HE AND SIGNED PERSONALLY BY THE NA	R KNOWLEDGE. MED INDIVIDUAL.
Signature of Agelerative Agent	Date	-1
Margaret J Diel	kers	
BY: M Keiher		
Signature for Employer	7/,-/-	~ ./
(V.H-7)	4151	L4

Date

Clerk of Council

801 Plum Street, Room 308 Cincinnati, Ohio 45202 (513) 352-3246



LEGISLATIVE AGENT/EMPLOYER INITIAL REGISTRATION STATEMENT

This statement must be filed with the Clerk of Council within ten (10) days of engagement. Please read instructions and review Section 112-5 prior to filing. There is a \$25.00 fee for this filing. Check or money order only made payable to "Clerk of Council". Upon termination of this engagement, there is an affirmative duty to notify the Clerk of Council within thirty (30) days) the form may be obtained from Clerk. ANY PERSON WHO KNOWINGLY FILES A FALSE STATEMENT IS GUILTY OF FALSIFICATION UNDER SECTION 2921.13 OF THE OHIO REVISED CODE, WHICH IS A MISDEMEANOR OF THE FIRST DEGREE.

A.	LEGISLATIVE AGENT INFORMATION
1.	Full Name_ Charles Gerhardt
2.	Occupation Consultant
3.	Title/Position fresident & CEO
	Business Address 700 Walnut St. Suite 450 Cin what OH 45202
5.	Telephone Number (513) $651-410$
6.	Date of Engagement as Legislative Agent February 1, 2024
В.	EMPLOYER INFORMATION
. 1.	Full name of company or organization Bething House Services
2.	Type of industry 100 to 777
3.	Business Address 4769 Reading Road Street Suite Number
	Chahnati DH 45237 City State Zip(+4)
S:8WHRISHMG c.	BRIEF DESCRIPTION OF THE TYPE OF LEGISLATION TO WHICH LEGISLATIVE AGENT'S ENGAGEMENT RELATES. Support for homeless families
CLERK OF COU	

D.	CATEGORICAL LISTING EMPLOYER. PLEASE	G OF PRINCIPA CHECK ALL TH	L BUSINESS OR A AT ARE APPLICA	ACTIVITY OF BLE.
	Agriculture	Environment		Real Estate/Housing
	Alcohol/Tobacco	Financial Institu	utions/Consumer Finance	Retail and Commercial
	Aris/Entertainment	Medical/Hospii	als/Heallh Care	Service Business
	Communications/Media	Insurance		Social Svs./Human Svs.
	Contractors/Construction	Labor/Labor O	ganizations	Science and Technology
	County/Local Government	Legal		State Employees
	Education	Manufacturer		State Government
	Energy/Utilities	Public Interest		Transportation
THA'	PENCE HAVE BEEN UNDERTAKENT THE CONTENTS ARE TRUE AN SIGNATURES MUST BE ORIGINATED TO THE CONTENTS ARE TRUE AND SIGNATURES MUST BE ORIGINATED TO THE CONTENTS AND THE CONTENTS A	ID ACCURATE TO TH	E BEST OF HIS OR HE	K KNOWLEDGE.
	Shill service or reduced as well in		Date Date	0001
Турв	A COVER J DIE OF Print Name of Persons Signing for Employer	<u>ARENS</u>		
BY:	Signature for Employer CES	<i>─</i>	2.15	5.2024
	Title		Dale	•

Clerk of Council

801 Plum Street, Room 308 Cincinnati, Ohio 45202 (513) 352-3246 \$25.00 FILING FEE

LEGISLATIVE AGENT/EMPLOYER INITIAL REGISTRATION STATEMENT

This statement must be filed with the Clerk of Council within ten (10) days of engagement. Please read instructions and review Section 112-5 prior to filing. There is a \$25.00 fee for this filing. Check or money order only made payable to "Clerk of Council". Upon termination of this engagement, there is an affirmative duty to notify the Clerk of Council within thirty (30) days) the form may be obtained from Clerk. ANY PERSON WHO KNOWINGLY FILES A FALSE STATEMENT IS GUILTY OF FALSIFICATION UNDER SECTION 2921.13 OF THE OHIO REVISED CODE, WHICH IS A MISDEMEANOR OF THE FIRST DEGREE.

	A.	LEGISLATIVE AGENT INFORMATION
	1.	Full Name_ Anne Sester
	2.	Occupation consultant
	3.	Title/Position Dir. Public Aygairs - G5G
	4.	Title/Position Dir. Public Agairs - 656 Business Address 700 Walnut St., Svite 450 Street Street Suite Number
		Cincinnat OH 45202
		Telephone Number (513)651 - 4100
	6.	Date of Engagement as Legislative Agent
	B.	EMPLOYER INFORMATION
	1.	Full name of company or organization Light house Jouth Services
	2.	Full name of company or organization Light house Youth Services Type of Industry Social Service non-profit
	3.	Business Address 401 E. McMillan Street Suite Number
	٥.	Street Suite Number
		CNahnati DH 45706 Gity State 21p(+4)
	c.	BRIEF DESCRIPTION OF THE TYPE OF LEGISLATION TO WHICH LEGISLATIVE AGENT'S ENGAGEMENT RELATES.
В:8мира,хишс		Activity related to funding and operations of shelter and related services for youth in
		shelter and related services toryouth in
		Cincinnati.

D. CATEGORICAL LISTING OF PRINCIPAL BUSINESS OR ACTIVITY OF EMPLOYER. PLEASE CHECK ALL THAT ARE APPLICABLE.

Agriculture	Environment	Real Estate/Housing
Alcohol/Tobacco	Financial Institutions/Consumer Finance	Retail and Commercial
Arts/Enterteinment	Medical/Hospitals/Health Care	Service Business
Communications/Media	Insurance	Social Svs./Human Svs.
Contractors/Construction	Labor/Labor Organizations	Science and Technology
County/Local Government	Legal	State Employees
Education	Manufacturer	State Government
Energy/Utilities	Public Interest	Transportation
- Company and the Company and		
DILIGENCE HAVE BEEN UNDERTAKEN I	HEREBY CERTIFY THAT ALL REASON N THE PREPARATION AND COMPLETION ACCURATE TO THE BEST OF HIS OR HE	OF THIS STATEMENT AND
ALL SIGNATURES MUST BE ORIGINAL	AND SIGNED PERSONALLY BY THE NAM	MED INDIVIDUAL.
Anne Sesler		
Type or Print Name of Legislative Agent		
Inne Hohn	2 - 15	- 2024
Signature of Legislative Agent	Dato	
Type or Print Namo of Persons Signing for Employer		,
BY: Signature for Employer	21.	
DOS & CEC) 41	4124

Date

Clerk of Council

801 Plum Street, Room 308 Cincinnati, Ohio 45202 (513) 352-3246



LEGISLATIVE AGENT/EMPLOYER INITIAL REGISTRATION STATEMENT

This statement must be filed with the Clerk of Council within ten (10) days of engagement. Please read instructions and review Section 112-5 prior to filing. There is a \$25.00 fee for this filing. Check or money order only made payable to "Clerk of Council". Upon termination of this engagement, there is an affirmative duty to notify the Clerk of Council within thirty (30) days) the form may be obtained from Clerk. ANY PERSON WHO KNOWINGLY FILES A FALSE STATEMENT IS GUILTY OF FALSIFICATION UNDER SECTION 2921.13 OF THE OHIO REVISED CODE, WHICH IS A MISDEMEANOR OF THE FIRST DEGREE.

	A.	LEGISLATIVE AG	SENT INFORMATION		
	1.	Full Name Charles H	I. Gerhardt, III		
	2.	Occupation Consulta	nt		
	3.	Title/Position_Preside	nt, Government Strategies (Group	
	4.	Business Address_	700 Walnut Street	Suite 450	
		Cincinnati	Street OH	Suile Number 45202	
		City	Stale	Zip(+4)	
	5.	Telephone Number (651-4100		
	6.	Date of Engagement	as Legislative Agent	1.1,2024	
	В.	EMPLOYER INFO			
	1.	Full name of company	y or organizationLig	hthase Jouth Ser	vices
	2.	Type of Industry	social service r	hthouse Youth Ser 1 on - profit M: 11an Suite Number 45206 Zlp(+4)	
	3.	Business Address	401 E. Mc	Millan	
		Calach	Street ALI	Suite Number	
		City	Slate	75 2 0 5 Zlp(+4)	****
	C.			EGISLATION TO WHICH	
Total Colors -			ENT'S ENGAGEMENT R		
SR:844PS'SAHHB		- HOTVITU	1 related to the.	funding and	
		- ortheads	operations of s	thelter services	
		for you	thin Cincinnat	funding and shelter services	
CLERK OF COUNCIL					

	EMPLOYER, PLEASE		
	Agriculture	Environment	Real Estate/Housing
	Alcohol/Tobacco	Financial institutions/Consumer Finance	Retail and Commercial
	Arts/Entertainment	Medical/Hospitals/Health Care	Service Business
	Communications/Media	insurance	Social Svs./Human Svs.
	Contractors/Construction	Labor/Labor Organizations	Science and Technology
	County/Local Government	Legal	State Employees
	Education	Manufacturer	State Government
	Energy/Utilities	Public Interest	Transportation
DILIG	ENCE HAVE BEEN UNDERTAKEN THE CONTENTS ARE TRUE AN	ED HEREBY CERTIFY THAT ALL REASON IN THE PREPARATION AND COMPLETION D ACCURATE TO THE BEST OF HIS OR HE	N OF THIS STATEMENT AND R KNOWLEDGE.
DILIG THAT ALL	ENCE HAVE BEEN UNDERTAKEN THE CONTENTS ARE TRUE AN	I IN THE PREPARATION AND COMPLETION D ACCURATE TO THE BEST OF HIS OR HE AL AND SIGNED PERSONALLY BY THE NAM	N OF THIS STATEMENT AND R KNOWLEDGE.



February 28, 2024

To: Mayor and Members of City Council

202400620

From: Sheryl M. M. Long, City Manager

Subject: Ordinance - Health: Get Vaccinated Ohio Grant

Attached is an Ordinance captioned:

AUTHORIZING the City Manager to apply for, accept, and appropriate a grant of up to \$306,761 from the Ohio Department of Health Get Vaccinated OHIO Public Health Initiative grant to support activities that will increase immunization rates in children under two years of age, school-aged children, and adolescents; and **AUTHORIZING** the Director of Finance to deposit the grant funds into Public Health Research Fund revenue account no. 350x8536.

Approval of this Ordinance authorizes the City Manager to apply for, accept, and appropriate a grant of up to \$306,761 from the Ohio Department of Health (ODH) Get Vaccinated OHIO Public Health Initiative grant to support activities that will increase immunization rates in children under two years of age, school-aged children, and adolescents. This Ordinance further authorizes the Finance Director to deposit the grant funds into Public Health Research Fund revenue account no. 350x8536.

No additional FTEs/full time equivalents or local matching funds are required.

The City already applied for this grant on February 5, 2024, but no grant funds will be accepted without the approval of the City Council.

Acceptance of this grant is in accordance with the "Sustain" goal to "[b]ecome a healthier Cincinnati" as described on pages 181-192 of Plan Cincinnati (2012).

The Administration recommends passage of this Ordinance.

cc: Andrew M. Dudas, Budget Director Karen Alder, Finance Director THE THE PARTY OF T

Attachment

AUTHORIZING the City Manager to apply for, accept, and appropriate a grant of up to \$306,761 from the Ohio Department of Health Get Vaccinated OHIO Public Health Initiative grant to support activities that will increase immunization rates in children under two years of age, school-aged children, and adolescents; and **AUTHORIZING** the Director of Finance to deposit the grant funds into Public Health Research Fund revenue account no. 350x8536.

WHEREAS, a grant of up to \$306,761 is available from the Ohio Department of Health Get Vaccinated OHIO Public Health Initiative grant that would allow the City of Cincinnati Health Department ("CHD") to support activities that will increase immunization rates in children under two years of age, school-aged children, and adolescents; and

WHEREAS, grant activities include immunization assessment, targeted reminders and recall, identifying disparities of low immunization levels, educational activities involving families and providers, assuring schools report on vaccination rates and school education, and assuring the vaccination of high-risk infants exposed to hepatitis B disease as methods of increasing immunization rates for both public and private immunization providers; and

WHEREAS, no additional FTEs are associated with this grant, and no matching funds are required; and

WHEREAS, CHD applied for this grant on February 5, 2024, but no grant funds will be accepted without the approval by Council; and

WHEREAS, acceptance of this grant is in accordance with the "Sustain" goal to "[b]ecome a healthier Cincinnati" as described on page 181-192 of Plan Cincinnati (2012); now, therefore,

BE IT ORDAINED by the Council of the City of Cincinnati, State of Ohio:

Section 1. That the City Manager is hereby authorized to apply for, accept, and appropriate a grant up to \$306,761 from the Ohio Department of Health Get Vaccinated OHIO Public Health Initiative grant to support activities that will increase immunization rates in children under two years of age, school-aged children, and adolescents.

Section 2. That the Finance Director is authorized to receive and deposit the grant funds into Public Health Research Fund revenue account no. 350x8536.

Section 3. That the proper City officials are authorized to do all things necessary and proper to comply with the terms of this grant and Sections 1 and 2.

Section 4. That this ordinance shall take effect and be in force from and after the earliest period allowed by law.

Passed:		
	-	Aftab Pureval, Mayor
Attest:Cle	rk	



February 28, 2024

To: Mayor and Members of City Council

202400623

From: Sheryl M. M. Long, City Manager

Subject: Ordinance - Health: League of American Bicyclists

Community Spark Program Grant

Attached is an Ordinance captioned:

AUTHORIZING the City Manager to apply for, accept, and appropriate a grant of up to \$1,500 from the League of American Bicyclists Community Spark program to support the Cincinnati Health Department's outreach to students on pedestrian and bicycle safety and to provide students with bicycle safety lights; and **AUTHORIZING** the Director of Finance to deposit the grant funds into Public Health Research Fund revenue account no. 350x8571.

Approval of this Ordinance authorizes the City Manager to apply for, accept, and appropriate a grant of up to \$1,500 from the League of American Bicyclists Community Spark program to support the Cincinnati Health Department's outreach to students on pedestrian and bicycle safety and to provide students with bicycle safety lights. This Ordinance further authorizes the Finance Director to deposit the grant funds into Public Health Research Fund revenue account no. 350x8571.

The City already applied for this grant on February 1, 2024, but no grant funds will be accepted without the approval of the City Council.

No additional FTEs/full time equivalents or local matching funds are associated with this grant.

Acceptance of the League of American Bicyclists Community Spark grant is in accordance with the "Sustain" goal to "[b]ecome a healthier Cincinnati" as described on pages 181-192 of Plan Cincinnati (2012).

The Administration recommends passage of this Ordinance.

cc: Andrew M. Dudas, Budget Director Karen Alder, Finance Director



Attachment

AUTHORIZING the City Manager to apply for, accept, and appropriate a grant of up to \$1,500 from the League of American Bicyclists Community Spark program to support the Cincinnati Health Department's outreach to students on pedestrian and bicycle safety and to provide students with bicycle safety lights; and **AUTHORIZING** the Director of Finance to deposit the grant funds into Public Health Research Fund revenue account no. 350x8571.

WHEREAS, a grant of up to \$1,500 is available to support the Cincinnati Health Department's new Youth Education Series ("Y.E.S.") program on bike and pedestrian safety; and

WHEREAS, through the Y.E.S. program, the Cincinnati Health Department will educate students at Cincinnati Public Schools about pedestrian and bicycle safety and provide students with bicycle safety lights; and

WHEREAS, the City already applied for the grant on February 1, 2024, but no grant funds will be accepted without approval by Council; and

WHEREAS, this grant requires no matching funds, and there are no new FTEs/full time equivalents associated with this grant; and

WHEREAS, accepting the League of American Bicyclists Community Spark grant is in accordance with the "Sustain" goal to "[b]ecome a healthier Cincinnati" as described on pages 181-192 of Plan Cincinnati (2012); now, therefore,

BE IT ORDAINED by the Council of the City of Cincinnati, State of Ohio:

Section 1. That the City Manager is authorized to apply for, accept, and appropriate a grant of up to \$1,500 from the League of American Bicyclists Community Spark program to support the Cincinnati Health Department's outreach to students on pedestrian and bicycle safety and to provide students with bicycle safety lights.

Section 2. That the Director of Finance is authorized to deposit the grant funds into Public Health Research Fund revenue account no. 350x8571.

Section 3. That the proper City officials are authorized to do all things necessary and proper to carry out the terms of the grant and Sections 1 and 2.

	Section 4.	That this o	rdinance sha	all take effect	and be in for	rce from and	after the earlie	est
period a	allowed by	law.						
Passed:	:			, 2024				
						. 1 D . 1 3		
					Af	tab Pureval, I	Mayor	
Attest:_		Clerk						



February 28, 2024

To: Mayor and Members of City Council

202400626

From: Sheryl M. M. Long, City Manager

Subject: Ordinance - Health: Ohio Environmental Protection Agency

(OEPA) Mosquito Control Grant

Attached is an Ordinance captioned:

AUTHORIZING the City Manager to apply for, accept, and appropriate a grant of up to \$11,770 from the Ohio Environmental Protection Agency Mosquito Control Grant Program to provide funds for investigating the prevalence of mosquito vectors and the incidence of infection in the mosquito populations, identifying density locations for mosquito vector species, and educating communities in the immediate area on how to reduce the mosquito populations; and **AUTHORIZING** the Director of Finance to deposit the grant funds into Public Health Research Fund 350x8536.

Approval of this Ordinance authorizes the City Manager to apply for, accept, and appropriate a grant of up to \$11,770 from the Ohio Environmental Protection Agency Mosquito Control Grant Program to provide funds for investigating the prevalence of mosquito vectors and the incidence of infection in the mosquito populations, identifying density locations for mosquito vector species, and educating communities in the immediate area on how to reduce the mosquito populations. This Ordinance further authorizes the Finance Director to deposit the grant funds into Public Health Research Fund revenue account no. 350x8536.

The City already applied for this grant on January 23, 2024, but no grant funds will be accepted without the approval of the City Council.

No additional FTEs/full time equivalents or local matching funds are associated with this grant.

Acceptance of the OEPA's Mosquito Control grant is in accordance with the "Sustain" goal to "[b]ecome a healthier Cincinnati" as described on pages 181-192 of Plan Cincinnati (2012).

The Administration recommends passage of this Ordinance.

cc: Andrew M. Dudas, Budget Director Karen Alder, Finance Director



Attachment

AUTHORIZING the City Manager to apply for, accept, and appropriate a grant of up to \$11,770 from the Ohio Environmental Protection Agency Mosquito Control Grant Program to provide funds for investigating the prevalence of mosquito vectors and the incidence of infection in the mosquito populations, identifying density locations for mosquito vector species, and educating communities in the immediate area on how to reduce the mosquito populations; and **AUTHORIZING** the Director of Finance to deposit the grant funds into Public Health Research Fund 350x8536.

WHEREAS, a grant is available from the Ohio Environmental Protection Agency ("OEPA") Mosquito Control Grant Program to assist the City with investigating the prevalence of mosquito vectors and the incidence of infection in the mosquito populations, identifying density locations for mosquito vector species, and educating local communities on how to reduce the mosquito populations; and

WHEREAS, this grant does not require matching funds, and there are no new FTEs/full time equivalents associated with this grant; and

WHEREAS, the City already applied for the grant on January 23, 2024, but no grant funds will be accepted without approval by Council; and

WHEREAS, acceptance of the OEPA's Mosquito Control Grant is in accordance with the "Sustain" goal to "[b]ecome a healthier Cincinnati" as described on pages 181-192 of Plan Cincinnati (2012); now, therefore,

BE IT ORDAINED by the Council of the City of Cincinnati, State of Ohio:

Section 1. That the City Manager is authorized to apply for, accept, and appropriate a grant of up to \$11,770 from the Ohio Environmental Protection Agency Mosquito Control Grant Program to provide funds for investigating the prevalence of mosquito vectors and the incidence of infection in the mosquito populations, identifying density locations for mosquito vector species, and educating communities in the immediate area on how to reduce the mosquito populations.

Section 2. That the Director of Finance is authorized to deposit the grant funds into Public Health Research Fund 350x8536.

Section 3. That the proper City officials are authorized to do all things necessary and proper to carry out the terms of the grant and Sections 1 and 2.

Section 4. That this ordinance shall take effect and be in force from and after the earliest period allowed by law.

Passed:		, 2024		
			Aftab Pureval, Mayor	
Attest:	Clerk			



February 28, 2024

To: Mayor and Members of City Council 202400637

From: Sheryl M. M. Long, City Manager

Subject: Ordinance - Health: Center for Clinical & Translational Science

& Training Grant

Attached is an Ordinance captioned:

AUTHORIZING the City Manager to apply for, accept, and appropriate a grant of up to \$2,000 from the Center for Clinical & Translational Science & Training to provide staff with leadership and research training and assistance to develop and improve a health program through the Cincinnati Health Department Healthy Communities program; and **AUTHORIZING** the Director of Finance to deposit the grant funds into Public Health Research Fund revenue account no 350x8571.

Approval of this Ordinance authorizes the City Manager to apply for, accept, and appropriate a grant of up to \$2,000 from the Center for Clinical & Translational Science & Training to provide staff with leadership and research training and assistance to develop and improve a health program through the Cincinnati Health Department (CHD) Healthy Communities program. This Ordinance further authorizes the Finance Director to deposit the grant funds into Public Health Research Fund revenue account no. 350x8571.

The City already applied for this grant on December 15, 2023, but no grant funds will be accepted without the approval of the City Council.

No additional FTEs/full time equivalents or local matching funds are required.

Providing leadership and research training and assistance to the Cincinnati Health Department is in accordance with the "Sustain" goal to "[b]ecome a healthier Cincinnati" as described on pages 181-192 of Plan Cincinnati (2012).

The Administration recommends passage of this Ordinance.

cc: Andrew M. Dudas, Budget Director Karen Alder, Finance Director



AUTHORIZING the City Manager to apply for, accept, and appropriate a grant of up to \$2,000 from the Center for Clinical & Translational Science & Training to provide staff with leadership and research training and assistance to develop and improve a health program through the Cincinnati Health Department Healthy Communities program; and **AUTHORIZING** the Director of Finance to deposit the grant funds into Public Health Research Fund revenue account no. 350x8571.

WHEREAS, the Center for Clinical & Translational Science & Training is offering a grant of up to \$2,000 to provide Cincinnati Health Department staff with leadership and research training and assistance to develop and improve a health program through the Cincinnati Health Department Healthy Communities program; and

WHEREAS, the City applied for the grant on December 15, 2023, but no grant funds will be accepted without approval by Council; and

WHEREAS, this grant does not require matching funds, and there are no new FTEs/full time equivalents associated with this grant; and

WHEREAS, providing leadership and research training and assistance to the Cincinnati Health Department is in accordance with the "Sustain" goal to "become a healthier Cincinnati" as described on pages 181-192 of Plan Cincinnati (2012); now, therefore,

BE IT ORDAINED by the Council of the City of Cincinnati, State of Ohio:

Section 1. That the City Manager is authorized to apply for, accept, and appropriate a grant of up to \$2,000 from the Center for Clinical & Translational Science & Training to provide Cincinnati Health Department staff with leadership and research training and assistance to develop and improve a health program through the Cincinnati Health Department Healthy Communities program.

Section 2. That the Director of Finance is authorized to deposit the grant funds into Public Health Research Fund revenue account no. 350x8571.

Section 3. That the proper City officials are authorized to do all things necessary and proper to carry out the terms of the grant and Sections 1 and 2.

Secti	on 4.	That this	ordinanc	e shall t	ake effect	and be	in force f	rom and	after the	earliest
period allow	ed by	law.								
Passed:					, 2024					
							Aftab I	Pureval, 1	Mayor	
Attest:		Clerk								



February 28, 2024

To: Mayor and Members of City Council

From: Sheryl M.M. Long, City Manager

Subject: Emergency Ordinance – Approving and Authorizing a CRA Tax

Exemption Agreement with Cincinnati Capital Partners 578,

LLC

Attached is an Emergency Ordinance captioned:

APPROVING AND AUTHORIZING the City Manager to execute a Community Reinvestment Area Tax Exemption Agreement with Cincinnati Capital Partners 578, LLC, thereby authorizing a 15-year tax exemption for 100% of the value of improvements made to real property located at 1628 Walnut Street in the Over-the-Rhine neighborhood of Cincinnati, in connection with the remodeling of an existing building to approximately 3,304 square feet of residential space, consisting of five residential units, at a total construction cost of approximately \$926,954.

STATEMENT

HOUSING: The additional housing units this project will provide will go toward helping to alleviate Cincinnati's strained housing market, which is currently experiencing increasing affordability issues due to lack of supply. This project will also help preserve our history architecture.

BACKGROUND/CURRENT CONDITIONS

The project is located at 1628 Walnut Street in the Historic District of the Over-the-Rhine neighborhood. The property is a vacant- four story building. Once completed, the building will consist of 5 one-bedroom residential units. The project was also awarded Historic Tax Credits in the 31st round of the Ohio Historic Preservation Tax Credit Program.

DEVELOPER INFORMATION

Cincinnati Capital Partners 578, LLC is an Ohio based company, owned by Kaur Harmanjit and Arshdeep Tindni. Prior to this project the Developer has also developed an 18,000 Square foot medical Office building in Sycamore Township and has been involved in the redevelopment of several single-family homes within the City of Cincinnati.

RECOMMENDATION

The Administration recommends approval of this Emergency Ordinance.

Attachment: Project Outline and Proposed Incentive

 $Copy:\ Markie a\ L.\ Carter,\ Director,\ Department\ of\ Community\ \&\ Economic\ Development$

Project Outline

Project Name	1628 Walnut Street
Street Address	1628 Walnut Street
Neighborhood	Over-the-Rhine
Property Condition	Vacant Building
Project Type	Rehabilitation
Project Cost	Hard Construction Costs: \$926,954
	Acquisition Costs: \$235,000
	Soft Costs: \$155,455
	Total Project Cost: \$1,317,409
Private Investment	Historic Tax Credit Equity: \$121,000
	Developer Equity: \$1,045,381
Sq. Footage by Use	Residential: 3,304 SF
	Office: 0 SF
Number of Units and Rent Ranges	5 1-BR Units; Rent Range \$1,100-1,400
	5 Total Units
Median 1-BD Rent Affordable To	Salary: \$44,000-\$56,000
	City Job Classifications: Water Works Guard, Assistant
	City Solicitor, Pool Supervisor, Nursing Supervisor.
Jobs and Payroll	Created FTE Positions: 1
	Total Payroll for Created FTE Positions: \$25,800.00
	Average Salary for Created FTE Positions: \$25,800.00
	Construction FTE Positions: 12
	Total Payroll for Construction FTE Positions: \$664,295
Location and Transit	Located within the OTR Historic District
	Transit Score: 70
Community Engagement	Developer represented that they discussed the
	developments plan with neighbors.
Plan Cincinnati Goals	Compete Initiative Area Goal 2 (p. 114-120), Sustain
	Initiative Area Goal 2 (p.193-198)

Project Image and Site Map





Proposed Incentive

Incentive Terms	15-year, net 67%
Incentive Application Process	Commercial CRA – Downtown Streetcar Area (Non-
	LEED)
"But For"	Without Abatement: 3% rate of return (stabilized)
	With Abatement: 4% rate of return (stabilized)
	Project rate of return is low due to developer utilizing
	all equity for the renovation.
Environmental Building Certification	Non-LEED
VTICA	Streetcar VTICA – 0%
SBE/MBE/WBE Goals	SBE Goal of 30%
Planning Commission Approval	Not Applicable
Other Incentives & Approvals	Project also awarded Historic Tax Credits from the
	Ohio Department of Development

Potential Taxes Forgone & Public Benefit

Taxes Forgone	Value
Annual Net Incentive to Developer	\$10,651
Total Term Incentive to Developer	\$159,767
City's Portion of Property Taxes Forgone (Term)	\$33,511
City's TIF District Revenue Forgone (Term)	\$0

Public Benefit		Value
	Annual	\$5,246
CPS PILOT	Total Term	\$78,691
	Annual	\$0
VTICA	Total Term	\$0
Income Tax Total Terr	\$18,923	
Total Public Benefit (C	CPS PILOT, VTICA, Income Tax)	\$97,614

Total Public Benefit ROI*	\$0.61
City's ROI**	\$0.56

^{*} This figure represents the total dollars returned for public purposes (City/Schools/Other) over the benefit received. **This figure represents the total dollars returned for City/ over the City's property taxes forgone.

For Reference: 2023 Cincinnati MSA Area Median Income Limits

AMI	1	2	3	4	5	6	7	8
30%	\$21,250	\$24,300	\$27,350	\$30,350	\$32,800	\$35,250	\$37,650	\$40,100
50%	\$35,400	\$40,450	\$45,500	\$50,550	\$54,600	\$58,650	\$62,700	\$66,750
60%	\$42,480	\$48,540	\$54,600	\$60,760	\$65,520	\$70,380	\$75,240	\$80,100
80%	\$56,650	\$64,750	\$72,850	\$80,900	\$87,400	\$93,850	\$100,350	\$106,800

EMERGENCY

City of Cincinnati

EVK

An Ordinance No.

2024

APPROVING AND AUTHORIZING the City Manager to execute a Community Reinvestment Area Tax Exemption Agreement with Cincinnati Capital Partners 578, LLC, thereby authorizing a fifteen-year tax exemption for 100 percent of the value of improvements made to real property located at 1628 Walnut Street in the Over-the-Rhine neighborhood of Cincinnati, in connection with the remodeling of an existing building into approximately 3,304 square feet of residential space, consisting of five residential units, at a total construction cost of approximately \$926,954.

WHEREAS, to encourage the development of real property and the acquisition of personal property, Council by Ordinance No. 274-2017 passed on September 27, 2017, designated the area within the corporate boundaries of the City of Cincinnati as a "Community Reinvestment Area" pursuant to Ohio Revised Code ("R.C.") Sections 3735.65 through 3735.70 (the "Statute"); and

WHEREAS, Ordinance No. 275-2017 passed by Council on September 27, 2017, as amended by Ordinance No. 339-2018, passed by Council on October 31, 2018, sets forth certain additional policies, conditions, and limitations regarding newly constructed or remodeled commercial and residential structures in the Community Reinvestment Area; and

WHEREAS, effective October 23, 2017, the Director of Development of the State of Ohio determined that the area within the corporate boundaries of the City of Cincinnati contains the characteristics set forth in the Statute and confirmed such area as a Community Reinvestment Area under the Statute; and

WHEREAS, Cincinnati Capital Partners 578, LLC (the "Company") desires to remodel an existing building into approximately 3,304 square feet of residential space, consisting of five residential units on real property at 1628 Walnut Street located within the corporate boundaries of the City of Cincinnati (the "Improvements"), provided that the appropriate development incentives are available to support the economic viability of the Improvements; and

WHEREAS, to provide an appropriate development incentive for the Improvements, the City Manager has recommended a Community Reinvestment Area Tax Exemption Agreement, in substantially the form of Attachment A to this ordinance, to authorize a real property tax exemption for the Improvements in accordance with the Statute; and

WHEREAS, the property is located within the Cincinnati City School District; and

WHEREAS, the Board of Education of the Cincinnati City School District (the "Board of Education"), pursuant to that certain Tax Incentive Agreement effective as of April 28, 2020 (as may be amended, the "Board of Education Agreement"), has approved exemptions of up to

100 percent of Community Reinvestment Area projects, waived advance notice and the right to review such projects, and waived sharing or allocation of municipal income taxes in connection with such projects; and

WHEREAS, pursuant to the Board of Education Agreement, the Company has entered into (or will enter into) an agreement with the Board of Education requiring the Company to pay the Board of Education amounts equal to 33 percent of the exempt real property taxes; and

WHEREAS, the City's Department of Community and Economic Development estimates that the real property tax exemption for the Improvements will provide an annual net benefit to the Company in the amount of approximately \$10,651; and

WHEREAS, the Improvements do not involve relocation of part or all of the Company's operations from another county or municipal corporation in Ohio or, if there is relocation, notice has been given per R.C. Section 3735.673; now, therefore,

BE IT ORDAINED by the Council of the City of Cincinnati, State of Ohio:

Section 1. That Council approves a Community Reinvestment Area Tax Exemption Agreement with Cincinnati Capital Partners 578, LLC (the "Agreement"), thereby authorizing a fifteen-year tax exemption for 100 percent of the assessed value of improvements to be made to real property located at 1628 Walnut Street in Cincinnati, as calculated by the Hamilton County Auditor, in connection with the remodeling of an existing building into approximately 3,304 square feet of residential space, consisting of five residential units, to be completed at a total construction cost of approximately \$926,954.

Section 2. That Council authorizes the City Manager:

- (i) to execute the Agreement on behalf of the City of Cincinnati (the "City") in substantially the form of Attachment A to this ordinance;
- (ii) to submit on behalf of Council annual reports on the Agreement to the Director of the Ohio Department of Development, in accordance with Ohio Revised Code Section 3735.672, and to the Board of Education of the Cincinnati City School District, as necessary; and
- (iii) to take all necessary and proper actions to fulfill the City's obligations under the Agreement.

Section 3. That this ordinance shall be an emergency measure necessary for the preservation of the public peace, health, safety, and general welfare and shall, subject to the terms of Article II, Section 6 of the Charter, be effective immediately. The reason for the emergency is the immediate need to allow the remodeling described in this ordinance and the corresponding revitalization of the City of Cincinnati and the benefits to the City's economic welfare to begin at the earliest possible time.

Passed:		, 2024		
			Aftab Pureval, Mayor	
Attest:	Clerk			

ATTACHMENT A

Contract No.	

Community Reinvestment Area Tax Exemption Agreement

This Community Reinvestment Area Tax Exemption Agreement (this "<u>Agreement</u>") is made and entered into as of the Effective Date (as defined on the signature page hereof) by and between the CITY OF CINCINNATI, an Ohio municipal corporation (the "<u>City</u>"), and CINCINNATI CAPITAL PARTNERS 578, LLC, an Ohio limited liability company (the "<u>Company</u>").

Recitals:

- A. The City, through the adoption of Ordinance No. 274-2017 on September 27, 2017, designated the entire City of Cincinnati as a Community Reinvestment Area to encourage the development of real property and the acquisition of personal property in that area, pursuant to Ohio Revised Code Sections 3735.65 through 3735.70 (the "Statute").
- B. In accordance with the Statute, the Ohio Director of Development has forwarded to the City the Director's determination dated October 23, 2017, stating that the findings contained in Ordinance No. 274-2017 are valid and that the entire City is a Community Reinvestment Area under the Statute. By such determination, the Director of Development of the State of Ohio determined that the area within the corporate boundaries of the City of Cincinnati contains the characteristics set forth in the Statute and confirmed such area as a Community Reinvestment Area under the Statute.
- C. The Council of the City of Cincinnati has also passed Ordinance No. 275-2017 as of September 27, 2017, as amended by Ordinance No. 339-2018, passed on October 31, 2018, Ordinance No. 370-2020, passed on November 12, 2020, and Ordinance No. 24-2022, passed on February 2, 2022 (as amended, the "Commercial Policy Ordinance"), which sets forth certain additional policies, conditions and limitations regarding newly constructed or remodeled commercial and residential structures in the Community Reinvestment Area.
- D. The Company is the sole owner of certain real property within the City, located at 1628 Walnut Street, Cincinnati, Ohio 45202 (the "Property"), as further described in Exhibit A (Legal Description of Property) hereto. Notwithstanding the foregoing, the Property shall not include any residential condominiums being developed in connection with the Project (as defined below) (the "Excluded Property"), and the Company acknowledges and agrees that the City's Community Reinvestment Area program entails separate applications by the owner of any residential condominium units included within the Project. For the avoidance of doubt, the Excluded Property shall not be exempt under this Agreement; however, this provision shall not be deemed to prohibit any owners from time to time of any Excluded Property from separately applying for a tax abatement in accordance with applicable law.
- E. The Company has proposed to remodel a building located on the Property, within the boundaries of the City of Cincinnati, as more fully described in Section 1 herein (the "Project"), provided that the appropriate development incentives are available to support the economic viability of the Project.
- F. The Statute provides that if any part of a project is to be used for commercial or industrial purposes, including projects containing five or more dwelling units, in order to be eligible for tax exemption the City and the Company must enter into an agreement pursuant to Ohio Revised Code Section 3735.671 prior to commencement of construction or remodeling.
- G. The City, having appropriate authority under the Statute for this type of project, agrees (as provided herein and subject to all conditions herein) to provide the Company with the tax exemption incentives stated herein, available under the Statute, for development of the Project.
- H. The Company has submitted to the City an application for this tax exemption agreement (the "Application"), a copy of which is attached hereto as Exhibit B, has remitted with the Application

the City application fee of One Thousand Two Hundred Fifty Dollars (\$1,250) made payable to the City.

- I. The Director of the City's Department of Community and Economic Development has recommended approval of the Application on the basis that the Company is qualified by financial responsibility and business experience to create and preserve employment opportunities and improve the economic climate of the City.
- J. The Board of Education of the Cincinnati City School District (the "Board of Education"), pursuant to that certain Tax Incentive Agreement effective as of April 28, 2020, has approved exemptions of up to one hundred percent (100%) of Community Reinvestment Area projects, waived advance notice and right to review such projects, and waived sharing or allocation of municipal income taxes in connection with such projects.
- K. The Company has entered into (or will enter into) an agreement with the Board of Education requiring the Company to pay the Board of Education amounts equal to thirty-three percent (33%) of the full amount of exempt real property taxes that would have been paid to Hamilton County if this Agreement were not in effect (the "Board of Education Agreement").
- L. The Company represents and warrants to the City that the Company and its major tenants, if any, do not intend to relocate part or all of their operations to the City from another county or municipal corporation in the State of Ohio (the "State").
- M. The Company represents that within the past three (3) years neither the Company, nor any related member of the Company nor any entity to which the Company is a successor has discontinued operations at a project site in the State during the term of a property tax exemption agreement (under Ohio Revised Code Section 3735.671, 5709.62, 5709.63 or 5709.632) applicable to that site, and the Company acknowledges that misrepresentation hereunder will result in voiding of this Agreement.
- N. The Company represents and warrants to the City that the Company is not subject to an Enterprise Zone Agreement with the City of Cincinnati for the Property or the Project.
- O. This Agreement has been authorized by Ordinance No. _____-2024, passed by Cincinnati City Council on _____, 2024.
- P. In determining to recommend and authorize this Agreement, the Department of Community and Economic Development and City Council, respectively, have acted in material reliance on the Company's representations in the Application and herein regarding the Project including, but not limited to, representations relating to the number of jobs to be created and/or retained by the Company, the Board of Education Agreement, and the Project's effect in promoting the general welfare of the people of Cincinnati by, for example, encouraging the development of real property located in the Community Reinvestment Area and thereby promoting economic growth and vitality in Cincinnati.

NOW, THEREFORE, pursuant to Ohio Revised Code Section 3735.67(A) and in conformity with the format required under Ohio Revised Code Section 3735.671, in consideration of the mutual covenants contained herein and the benefit to be derived by the parties from the execution hereof, the parties agree as follows:

Section 1. <u>Project</u>. Upon issuance of the necessary zoning and building approvals, the Company agrees to remodel the existing building into 5 residential units consisting of approximately 3,304 square feet on the Property (the "<u>Improvements</u>") at an estimated aggregate cost of \$926,954 to commence after the execution of this Agreement and to be completed no later than August 31, 2025; provided, however, that the Director of the Department of Community and Economic Development (the "<u>Housing Officer</u>") may, in his or her discretion, extend such deadline for a period of up to 12 months by

{00396797-3}

written notice if, in the Director's judgment, the Company is proceeding in good faith towards completion. The remodeling shall be in compliance with applicable building code requirements and zoning regulations. In addition to the foregoing, (A) the Project shall comply with the Americans with Disabilities Act, together with any and all regulations or other binding directives promulgated pursuant thereto (collectively, the "ADA"), and (B) if (i) any building(s) within the Project is subject to the accessibility requirements of the ADA (e.g., by constituting a "place of public accommodation" or another category of structure to which the ADA is applicable) and (ii) such building(s) is not already required to meet the Contractual Minimum Accessibility Requirements (as defined below) pursuant to the ADA, applicable building code requirements, or by any other legal requirement, then the Company shall cause such building(s) to comply with the Contractual Minimum Accessibility Requirements in addition to any requirements pursuant to the ADA and the applicable building code or legal requirement. As used herein, "Contractual Minimum Accessibility Requirements" means that a building shall, at a minimum, include (1) at least one point of entry (as used in the ADA), accessible from a public right of way, with respect to which all architectural barriers (as used in the ADA) to entry have been eliminated, and (2) if such accessible point of entry is not a building's primary point of entry, conspicuous signage directing persons to such accessible point of entry.

Section 2. Real Property Tax Exemption. Subject to the satisfaction of the conditions set forth in this Agreement, the City approves exemption from real property taxation, pursuant to and to the fullest extent authorized by the Statute, of one hundred percent (100%) of the amount by which the Improvements increase the assessed value of the Property as determined by the Hamilton County Auditor, for a period of fifteen (15) years, provided that the Company shall have entered into the Board of Education Agreement. Within 120 days after completion of the Project (unless otherwise extended in writing by the City's Housing Officer), the Company must file the appropriate application for tax exemption with the City's Housing Officer. The Company is solely responsible to take this action. Upon receipt of the application for tax exemption, the City will proceed with the exemption authorized by this Agreement. In accordance with Ohio Revised Code Section 3735.67, the exemption is conditioned on verification by the Housing Officer of (A) the completion of remodeling, (B) the cost of remodeling, (C) the facts asserted in the application for exemption and (D) if a remodeled structure is a structure of historical or architectural significance as designated by the City, state or federal government, that the appropriateness of the remodeling has been certified in writing by the appropriate agency. If the required verification is made. the Housing Officer will forward the exemption application to the Hamilton County Auditor with the necessary certification by the Housing Officer. Subject to the conditions set forth in this Agreement, the exemption commences the first tax year for which the Improvements would first be taxable were the Improvements not exempted from taxation. The dates provided in this paragraph refer to tax years in which the subject property is assessed, as opposed to years in which taxes are billed. No exemption shall commence after tax year 2025 nor extend beyond the earlier of (i) tax year 2039 or (ii) the end of the fifteenth (15th) year of exemption.

Section 3. <u>Use; Maintenance; Inspections</u>. The Company shall use the Property solely for the purposes described in Section 1 hereof and shall properly maintain and repair the Property throughout the period of tax exemption authorized herein. The Company authorizes the Housing Officer, or the Housing Officer's designees, to enter upon the Property as reasonably required to perform property inspections in accordance with Ohio Revised Code Section 3735.68.

Section 4. <u>Compliance with Board of Education Agreement</u>. As a condition of the tax exemption authorized under this Agreement, the Company agrees to enter into and comply with its obligation under the Board of Education Agreement.

Section 5. <u>Duty of Company to Pay Taxes</u>. As required by Ohio Revised Code Section 3735.671(B)(3), the Company shall pay such real property taxes as are not exempted under this Agreement and are charged against the Property and shall file all tax reports and returns as required by law. If the Company fails to pay such taxes or file such returns and reports, exemptions from taxation granted or authorized under this Agreement are rescinded beginning with the year for which such taxes are charged or such reports or returns are required to be filed and continuing thereafter.

- Section 6. <u>Company Certifications Regarding Non-Delinquency of Tax Obligations.</u> As required by Ohio Revised Code Section 3735.671(B)(4), the Company certifies that at the time this Agreement is executed, the Company does not owe any delinquent real or tangible personal property taxes to any taxing authority of the State, and does not owe delinquent taxes for which the Company is liable under Ohio Revised Code Chapters 5735, 5739, 5741, 5743, 5747 or 5753, or if such delinquent taxes are owed, the Company currently is paying the delinquent taxes pursuant to an undertaking enforceable by the State or an agent or instrumentality thereof, has filed a petition in bankruptcy under 101, et seq., or such a petition has been filed against the Company. For the purposes of this certification, delinquent taxes are taxes that remain unpaid on the latest day prescribed for payment without penalty under the chapter of the Ohio Revised Code governing payment of those taxes.
- Covenant of Satisfaction of Tax and Other Obligations. In accordance with Ohio Section 7. Revised Code Section 9.66, (A) the Company affirmatively covenants that it does not owe: (i) any delinquent taxes to the State or to a political subdivision of the State; (ii) any moneys to the State or a State agency for the administration or enforcement of any environmental laws of the State; or (iii) any other moneys to the State, a State agency or a political subdivision of the State that are past due, regardless of whether the amounts owed are being contested in a court of law or not; (B) the Company authorizes the City and/or the State to inspect the personal financial statements of the Company. including tax records and other similar information not ordinarily open to public inspection; and (C) the Company authorizes the Ohio Environmental Protection Agency and the Ohio Department of Taxation to release information to the City and or other State departments in connection with the above statements. As provided by statute, a knowingly false statement under this section may be prosecuted as a first degree misdemeanor under Ohio Revised Code Section 2921.13, may render the Company ineligible for any future economic development assistance from the State or any political subdivision of the State, and will result in the City requiring the Company's repayment of any assistance provided by the City in connection with the Project.
- Section 8. <u>City Cooperation</u>. As required by Ohio Revised Code Section 3735.671(B), upon specific request from the Company, the City shall perform such acts as are reasonably necessary or appropriate to effect, claim, reserve and maintain exemptions from taxation granted under this Agreement including, without limitation, joining in the execution of all documentation and providing any necessary certificates required in connection with such exemptions.
- Section 9. <u>Continuation of Exemptions</u>. As provided in Ohio Revised Code Section 3735.671(B), if for any reason the City revokes the designation of the City of Cincinnati as a Community Reinvestment Area, entitlements granted under this Agreement shall continue for the number of years specified under this Agreement, unless the Company materially fails to fulfill its obligations under this Agreement and the City terminates or modifies the exemptions from taxation authorized pursuant to this Agreement.
- Section 10. <u>City Not Liable</u>. The Company acknowledges that the exemption authorized in this Agreement is subject to approval and implementation by the appropriate state and/or county taxing authorities. The Company acknowledges that the City does not give any guarantee or assurance that the exemption approved in this Agreement will be so approved, and the Company agrees that in no event shall the Company seek to hold the City liable in any way in the event such exemption is not granted or implemented.

Section 11. <u>Small Business Enterprise Program</u>.

A. <u>Compliance with Small Business Enterprise Program</u>. The policy of the City is that a fair share of contracts be awarded to Small Business Enterprises (as such term is defined in Cincinnati Municipal Code ("<u>CMC</u>") Section 323-1-S, "<u>SBEs</u>"). Pursuant to CMC Section 323-11, the City's annual goal for SBE participation shall be thirty percent (30%) of the City's total dollars spent for construction (as such term is defined in CMC Section 323-1-C4), supplies (as such term is defined in CMC Section 323-1-S) and professional services (as such term is defined in CMC Section 323-1-P2).

{00396797-3}

Accordingly, the Company shall use its best efforts and take affirmative steps to achieve the City's goal of voluntarily meeting thirty percent (30%) SBE participation. A list of SBEs may be obtained from the City's Department of Economic Inclusion. The Company may refer interested firms to the City's Department of Economic Inclusion for review and possible certification as an SBE. The Company shall comply with the provisions of CMC Chapter 323, including without limitation taking at least the following affirmative steps:

- (i) Including qualified SBEs on solicitation lists.
- (ii) Assuring that SBEs are solicited whenever they are potential sources. The Company must advertise, on at least two separate occasions, both in local minority publications and in other local newspapers of general circulation, invitations to SBEs to provide services, to supply materials, or to bid on construction contracts, as applicable.
- (iii) When economically feasible, dividing total requirements into small tasks or quantities so as to permit maximum SBE participation.
- (iv) If any subcontracts are to be let, the Company shall require the prime contractor (if different from the Company) to take the above affirmative steps.
- (v) Prior to the commencement of work under any subcontracts, the Company shall provide to the City a list of such subcontractors, including information as to the dollar amount of the subcontracts and such other information as may be requested by the City. The Company shall update the report monthly.
- (vi) The Company shall periodically document its best efforts and affirmative steps to meet the above SBE participation goals by submitting such information as may be requested from time to time by the City.
- B. Remedies for Noncompliance with Small Business Enterprise Program. Failure of the Company or its contractors and subcontractors to take the affirmative steps specified above, to provide fair and equal opportunity to SBEs, or to provide technical assistance to SBEs as may be necessary to reach SBE participation as set out in CMC Chapter 323 may be construed by the City as failure of the Company to use its best efforts, and, in addition to other remedies under this Agreement, may be a cause for the City to file suit in Common Pleas Court to enforce specific performance of the terms of this Section. The provisions of CMC Section 323-99 are hereby incorporated by reference into this Agreement.
- Section 12. <u>Jobs.</u> The Company represents that, as of the date of the execution of this Agreement, the Company has no existing employment at the Property or in the State.

Section 13. Job Creation and Retention.

- A. <u>Jobs to be Created by Company</u>. The Company agrees to use its best efforts to create (i) 1 full-time permanent jobs, and (ii) 12 full-time temporary construction jobs, at the Property in connection with the Project. In the case of the construction jobs, the job creation and retention period shall be concurrent with remodeling, and in the case of the other jobs described herein, the job creation period shall begin upon completion of remodeling and shall end three (3) years thereafter.
- B. <u>Company's Estimated Payroll Increase</u>. The Company's increase in the number of employees will result in approximately (i) \$25,800 of additional annual payroll with respect to the full-time permanent jobs, and (ii) \$664,295 of additional annual payroll prior to the completion of the Project with respect to the full-time temporary construction jobs.
- C. <u>Community Reinvestment Area Employment</u>. The Company shall (i) adopt hiring practices to ensure that at least twenty-five percent (25%) of the new employees shall be residents of the City of Cincinnati and (ii) give preference to residents of the City relative to residents of the State who do not reside in the City when hiring new employees under this Agreement.

- D. <u>Posting Available Employment Opportunities</u>. To the extent allowable by law, the Company shall use its best efforts to post available employment opportunities within the Company's organization or the organization of any subcontractor working with the Company with the Ohio Means Jobs Center, 1916 Central Parkway, Cincinnati, Ohio 45214-2305, through its Employer Services Unit Manager at 513-746-7200.
- Section 14. <u>Equal Employment Opportunity</u>. This Agreement is subject to the City's Equal Employment Opportunity Program contained in CMC Chapter 325. The Equal Employment Opportunity Clause in CMC Section 325-9 is incorporated by reference in this Agreement. The term "Company" is substituted for "Contractor" throughout CMC Section 325-9 in the context of this Agreement.
- Section 15. Compliance with Immigration and Nationality Act. In the performance of its obligations under this Agreement, the Company agrees to comply with the provisions of the Immigration and Nationality Act codified at 8 U.S.C. §§ 1324a(a)(1)(A) and (a)(2). Any noncompliance with such provisions shall be solely determined by either the federal agencies authorized to enforce the Immigration and Nationality Act or the U.S. Attorney General, in accordance with Executive Order 12989 of the U.S. President dated February 13, 1996, and as amended by Executive Order 13465 of the U.S. President dated June 6, 2008.
- Default. As provided in Ohio Revised Code Section 3735.671(B), if the Company Section 16. materially fails to fulfill its obligations under this Agreement, or if the City determines that the certification as to delinquent taxes required by this Agreement (Section 6 hereof) or the covenant of satisfaction of tax and other obligations (Section 7 hereof) is fraudulent, the City may terminate or modify the exemptions from taxation granted or authorized under this Agreement and may require the repayment by the Company of the amount of taxes that would have been payable had the Improvements not been exempted from taxation pursuant to this Agreement. A modification of exemption may be in the form of reduction in the number of years that eligible property is exempt and/or a reduction in the exemption percentage. The City shall provide written notice to the Company prior to finding the Company in default under this section. The notice shall provide the Company with not less than thirty (30) days to cure the default prior to City termination or modification of the exemptions under this Agreement. The City may extend the cure period as reasonably necessary under the circumstances. In the event of such termination or modification, the City is authorized to so notify the appropriate taxing authorities in order to effect the termination or modification. If repayment of previously exempt taxes is required by the City under this Section, such amount shall be paid as directed by the City within thirty (30) days of written demand. The City may secure repayment of such taxes by a lien on the Property in the amount required to be repaid. Such a lien shall attach, and may be perfected, collected, and enforced, in the same manner as a mortgage lien on real property, and shall otherwise have the same force and effect as a mortgage lien on real property. Amounts due and not paid when due under this Section 16 shall bear interest at the rate specified in Ohio Revised Code Section 1343.03(A) (as in effect on the date of the City's payment demand).

Section 17. <u>Annual Review and Report</u>. As required by Ohio Revised Code Sections 3735.671(B)(5) and 5709.85, the Company shall provide to the City's Tax Incentive Review Council (or to the City Manager if so requested by the City) any information reasonably required by the Council or the City Manager to evaluate the Company's compliance with this Agreement, including returns filed pursuant to Ohio Revised Code Section 5711.02 if requested by the Council or City Manager. The performance of the Company's obligations stated in this Agreement shall be subject to annual review by the City's Tax Incentive Review Council (the "<u>Annual Review and Report</u>"). The Company shall submit information for the Annual Review and Report to the City no later than March 1 of each year.

Section 18. Revocation.

A. <u>Generally</u>. Pursuant to Ohio Revised Code Section 3735.68, the housing officer shall make annual inspections of the properties within the community reinvestment area upon which are located structures or remodeling for which an exemption has been granted under Ohio Revised Code Section 3735.67. If the housing officer finds that the property has not been

properly maintained or repaired due to the neglect of the Company, the housing officer may revoke the exemption at any time after the first year of exemption. If the Company has materially failed to fulfill its obligations under this Agreement, or if the owner is determined to have violated division (E) of that section (see Section 18(B) of this Agreement), City Council, subject to the terms of the agreement, may revoke the exemption at any time after the first year of exemption. The housing officer or City Council shall notify the county auditor and the Company that the tax exemption no longer applies. If the housing officer or legislative authority revokes a tax exemption, the housing officer shall send a report of the revocation to the community reinvestment area housing council and to the tax incentive review council established pursuant to section 3735.69 or 5709.85 of the Revised Code, containing a statement of the findings as to the maintenance and repair of the property, failure to fulfill obligations under the written agreement, or violation of division (C) of Ohio Revised Code Section 3735.671, and the reason for revoking the exemption.

B. <u>Prior Statutory Violations</u>. The Company represents and warrants to the City that it is not prohibited by Ohio Revised Code Section 3735.671(C) from entering into this Agreement. As required by Ohio Revised Code Section 3735.671(B)(7), exemptions from taxation granted or authorized under this Agreement shall be revoked if it is determined that the Company, any successor to the Company or any related member (as those terms are defined in division (C) of Ohio Revised Code Section 3735.671 has violated the prohibition against entering into this Agreement under division (C) of Ohio Revised Code Section 3735.671 or under Ohio Revised Code Sections 5709.62, 5709.63, or 5709.632 prior to the time prescribed by that division or either of those sections.

Section 19. False Statements; Penalties; Material Representations.

- Generally. As required in connection with Ohio Revised Code Section 9.66(C), the Company affirmatively covenants that it has made no false statements to the State or the City in the process of obtaining approval for this Agreement. If any representative of the Company has knowingly made a false statement to the State or the City to obtain approval for this Agreement, or if the Company fails to provide any information expressly required under the Application, the Company shall be required to immediately return all benefits received under this Agreement (by payment of the amount of taxes exempted hereunder, paid as directed by the City within thirty (30) days of written demand) and the Company shall be ineligible for any future economic development assistance from the State, any State agency or any political subdivision of the State pursuant to Ohio Revised Code Section 9.66(C)(1). Amounts due and not paid under this Section 19 shall bear interest at the rate of twelve percent (12%) per year. Any person who provides a false statement to secure economic development assistance (as defined in Ohio Revised Code Section 9.66) may be guilty of falsification, a misdemeanor of the first degree. pursuant to Ohio Revised Code Section 2921.13(F)(1), which is punishable by fine of not more than One Thousand Dollars (\$1,000) and/or a term of imprisonment of not more than six (6) months.
- B. <u>Material Representations</u>. The Parties acknowledge and agree that a material failure by the Company to comply with its representations concerning the Board of Education Agreement shall constitute an event of default for purposes of Section 16 (*Default*) and the basis for revocation under Section 18 (*Revocation*). Nothing in this Section 19.B shall operate to limit the City's enforcement authority under this Agreement including, without limitation, Section 16, Section 18, and Section 19.A.

Section 20. <u>Conflict of Interest</u>. The Company covenants that, to the Company's knowledge, no employee of the City has any personal interest, direct or indirect, in any matters pertaining to the Project, and the Company agrees to take appropriate steps to prevent any employee of the City from obtaining any such interest throughout the term of this Agreement.

Section 21. <u>Annual Fee</u>. The Company shall pay an annual fee of Five Hundred Dollars (\$500) or one percent (1%) of the annual taxes exempted under this Agreement, whichever is greater, but not to exceed Two Thousand, Five Hundred Dollars (\$2,500) per annum. This fee is due with submission of the information for Annual Review and Report by March 1 of each year.

Section 22. <u>Discontinued Operations</u>. As provided in Ohio Revised Code Section 3735.671(C), if, prior to the expiration of the term of this Agreement, the Company discontinues operations at the Project so that the Property is no longer being used for the purposes described in Section 1 hereof, then the Company, its successors, and any related member shall not enter into an agreement under Ohio Revised Code Sections 3735.671, 5709.62, 5709.63, or 5709.632, and no legislative authority shall enter into such an agreement with the Company, its successors or any related member prior to the expiration of three (3) years after the discontinuation of operations. As used in this Section 22, "successors" and "related member" shall have the meanings set forth in Ohio Revised Code Section 3735.671(C).

Section 23. <u>Notices</u>. Unless otherwise specified herein, each party shall address written notices, demands and communications in connection with this Agreement to the other party as follows (or to such other address as is communicated in accordance with this Section):

To the City:

City of Cincinnati
Attention: Director of the Department of Community and Economic Development
Centennial Plaza Two, Suite 700
805 Central Avenue
Cincinnati, Ohio 45202

To the Company:

Cincinnati Capital Partners 578, LLC Attention: Harman Kaur 222 W. 15th Street Cincinnati, Ohio 45202

If the Company sends a notice to the City alleging that the City is in default under this Agreement, the Company shall simultaneously send a copy of such notice to: City Solicitor, City of Cincinnati, 801 Plum Street, Room 214, Cincinnati, OH 45202.

Section 24. <u>Acknowledgment of City Participation</u>. The Company agrees to acknowledge the support of the City on construction signs, project and exhibition signage, and any publicity such as that appearing on the internet, television, cable television, radio, or in the press or any other printed media. In identifying the City as a Project partner, the Company shall use either the phrase "Project Assistance by the City of Cincinnati" or a City of Cincinnati logotype or other form of acknowledgement that has been approved in advance in writing by the City.

Section 25. <u>Entire Agreement</u>. This Agreement and the Exhibits attached hereto constitute the entire agreement between the City and the Company with respect to the subject matter herein, superseding any prior or contemporaneous agreement with respect thereto.

Section 26. <u>Governing Law.</u> This Agreement is entered into and is to be performed in the State. The City and the Company agree that the law of the State of Ohio shall govern the rights, obligations, duties and liabilities of the parties to this Agreement and shall govern the interpretation of this Agreement.

- Section 27. <u>Waiver</u>. The City's waiver of any breach by the Company of any provision of this Agreement shall not constitute or operate as a waiver by the City of any other breach of such provision or of any other provisions, nor shall any failure or delay by the City to enforce any provision hereof operate as a waiver of such provision or of any other provision.
- Section 28. <u>Severability</u>. This Agreement shall be severable; if any part or parts of this Agreement shall for any reason be held invalid or unenforceable by a court of competent jurisdiction, all remaining parts shall remain binding and in full force and effect.
- Section 29. <u>Amendment</u>. This Agreement may be modified or amended only by a written agreement duly executed by the parties hereto or their representatives.
- Section 30. <u>Non-Assignment</u>. As required by Ohio Revised Code Section 3735.671(B)(6), this Agreement is not transferable or assignable by the Company without the express written approval of the City Manager of the City. If the Company has entered into a Board of Education Agreement in connection with the Property, the City shall not approve the assignment of this Agreement unless the assignee has assumed the Company's remaining obligations under the Board of Education Agreement. Failure to assign or otherwise perform the Company's obligations under the Board of Education Agreement upon transfer of the Property during the term of the tax abatement authorized by this Agreement shall be basis for revocation of the tax exemption under Section 18.
- Section 31. <u>Recording</u>. At its election, the City may record this Agreement at the City's expense in the Hamilton County Recorder's Office.
- Section 32. <u>Legislative Action Required</u>. As provided in Ohio Revised Code Section 3735.671, the Company and the City acknowledge that this Agreement must be approved by formal action of the City Council of the City as a condition for this Agreement to take effect. Notwithstanding anything to the contrary herein, this Agreement shall take effect after the later of the date of such approval or the final date of execution of this Agreement by all parties.
- Section 33. <u>Additional Representations and Warranties of Company</u>. The Company represents and warrants that (a) it is duly organized and existing and it has full power and authority to take, and has taken, all action necessary to execute and deliver this Agreement and any other documents required or permitted to be executed or delivered by it in connection with this Agreement, and to fulfill its obligations hereunder; (b) no notices to, or consents, authorizations or approvals of, any person are required (other than any already given or obtained) for its due execution, delivery and performance of this Agreement; and (c) this Agreement has been duly executed and delivered by it and constitutes the legal, valid and binding obligation of the Company.
- Section 34. <u>Certification as to Non-Debarment</u>. The Company represents that neither it nor any of its principals is presently debarred by any federal, state, or local government agency. In completing the Project, the Company shall not solicit bids from any contractors or subcontractors who are identified as being debarred by any federal, state, or local government agency. If the Company or any of its principals becomes debarred by any federal, state, or local government agency during the term of this Agreement, the company shall be considered in default under this Agreement.
- Section 35. <u>Appeals.</u> Pursuant to Ohio Revised Code Section 3735.70, a person aggrieved under the Statute or this Agreement may appeal to the community reinvestment area housing council, which shall have the authority to overrule any decision of a housing officer. Appeals may be taken from a decision of the council to the court of common pleas of the county where the area is located.

Section 36. Wage Enforcement.

(i) <u>Applicability</u>. Council passed Ordinance No. 22-2016 on February 3, 2016, which ordained Chapter 326 (Wage Enforcement) of the Cincinnati Municipal Code (the "<u>Wage Enforcement Chapter</u>"). The Wage Enforcement Chapter was then amended by Ordinance No. 96-2017, passed May

- 17, 2017. As amended, the Wage Enforcement Chapter imposes certain requirements upon persons entering into agreements with the City whereby the City provides an incentive or benefit that is projected to exceed \$25,000, as described more particularly in the Wage Enforcement Chapter. Cincinnati Municipal Code Section 326-5 requires that the language below be included in contracts subject to the Wage Enforcement Chapter.
- (ii) Required Contractual Language. Capitalized terms used, but not defined, in this clause (ii) have the meanings ascribed thereto in the Wage Enforcement Chapter.
- (a) This contract is or may be subject to the Wage Enforcement provisions of the Cincinnati Municipal Code. These provisions require that any Person who has an Agreement with the city or with a Contractor or Subcontractor of that Person shall report all Complaints or Adverse Determinations of Wage Theft and Payroll Fraud (as each of those terms is defined in Chapter 326 of the Cincinnati Municipal Code) against the Contractor or Subcontractors to the Department of Economic Inclusion within 30 days of notification of the Complaint or Adverse Determination.
- (b) If this contract is subject to the Wage Enforcement provisions of Chapter 326 of the Cincinnati Municipal Code, the Person entering into this contract is required to include provisions in solicitations and contracts regarding a Development Site that all employers, Contractors or Subcontractors performing or proposing to perform work on a Development Site provide an initial sworn and notarized "Affidavit Regarding Wage Theft and Payroll Fraud" on a form prescribed by the city manager or his or her designee and, within 30 days of an Adverse Determination or Complaint of Wage Theft or Payroll Fraud, shall provide an "Amended Affidavit Regarding Wage Theft and Payroll Fraud" on a form prescribed by the city manager or his or her designee.
- (c) If this contract is subject to the Wage Enforcement provisions of Chapter 326 of the Cincinnati Municipal Code, the Person entering into this contract is required to authorize, and does hereby specifically authorize, any local, state or federal agency, court, administrative body or other entity investigating a complaint of Wage Theft or Payroll Fraud against the Person (collectively "investigative bodies") to release to the City's Department of Economic Inclusion any and all evidence, findings, complaints and determinations associated with the allegations of Wage Theft or Payroll Fraud upon the City's request and further authorizes such investigative bodies to keep the City advised regarding the status of the investigation and ultimate determination. If the investigative bodies require the Person to provide additional authorization on a prescribed form or in another manner, the Person shall be required to provide such additional authorization within 14 days of a request by the City.
- (d) If this Agreement is subject to the Wage Enforcement provisions of Chapter 326 of the Cincinnati Municipal Code, the Person entering into this Agreement shall include in its contracts with all Contractors language that requires the Contractors to provide the authorizations set forth in subsection (c) above and that further requires each Contractor to include in its contracts with Subcontractors those same obligations for each Subcontractor and each lower tier subcontractor.
- (e) If this Agreement is subject to the Wage Enforcement provisions of Chapter 326 of the Cincinnati Municipal Code, the Person entering into this Agreement shall post a conspicuous notice on the Development Site throughout the entire period work is being performed pursuant to the Agreement indicating that the work being performed is subject to Cincinnati Municipal Code Chapter 326, Wage Enforcement, as administered by the City of Cincinnati Department of Economic Inclusion. Such notice shall include contact information for the Department of Economic Inclusion as provided by the department.
- (f) Under the Wage Enforcement provisions, the City shall have the authority, under appropriate circumstances, to terminate this contract or to reduce the incentives or subsidies to be provided under this contract and to seek other remedies, including debarment.

Section 37. <u>Legal Requirements</u>. In completing and operating the Project, the Company shall comply with all applicable statutes, ordinances, regulations, and rules of the government of the United States, State of Ohio, County of Hamilton, and City of Cincinnati.

Section 38. <u>Counterparts and Electronic Signatures</u>. This Agreement may be executed by the parties hereto in two or more counterparts and each executed counterpart shall be considered an original but all of which together shall constitute one and the same instrument. This Agreement may be executed and delivered by electronic signature; any original signatures that are initially delivered electronically shall be physically delivered as soon as reasonably possible.

Remainder of this page intentionally left blank. Signature page follows.

Executed by the parties on the dates indicated below, effective as of the later of such dates (the "Effective Date").

an Ohio municipal corporation	CINCINNATI CAPITAL PARTNERS 578, LLC, an Ohio limited liability company
By: Sheryl M. M. Long, City Manager Date:, 2024	By: Printed Name: Title:, 2024 Authorized by resolution dated
Approved as to Form:	
Assistant City Solicitor	
Certified Date:	
Fund/Code:	
Amount:	
By: Karen Alder, City Finance Director	
Karen Alder, City Finance Director	

Contract No.	

Exhibit A to CRA Agreement

LEGAL DESCRIPTION OF PROPERTY

Property Address:

1628 Walnut Street, Cincinnati, Ohio 45202

Auditior's Parcel ID:

094-0007-0195-00

Situate in the City of Cincinnati, Hamilton County, Ohio, being known on the plat of Hugh Moore's Subdivision of Lots, made under Order of Partition from the Superior Court of Cincinnati, in the year 1851, as Lot One Hundred Fifty (150), fronting 20 feet on the east side of Walnut Street, and extending back eastwardly the full length of said lot, in the rear line of the lots fronting on McMicken Avenue (formerly Hamilton Road).

APPLICATION FOR TAX EXEMPTION

TO BE ATTACHED



APPLICATION FOR COMMERCIAL TAX ABATEMENT

CITY OF CINCINNATI COMMUNITY REINVESTMENT AREA

COMMERCIAL, INDUSTRIAL, MIXED-USE, MULTI-UNIT (5+ UNITS)

Note: After review and recommendation by the Department of Community & Economic Development, all applications must be reviewed and approved by the City of Cincinnati Council before commencing construction. Any projects that start construction before City Council approval will be INELIGIBLE for a Commercial CRA Tax Abatement.

SECTION I - Applicant/Project Information

	Applicant Infor	mation:
	Legal Name of Property Owner Applying for Abatement:	Cincinnati Capital Partners 578
-	Form of business enterprise LLC	(corporation, partnership,
-	proprietorship, LLC, non-profit, or other)	
	Is the Applicant affiliated with a larger developer or develop	ment entity? (Yes / No). If Yes, please provide the
	name of this developer or development entity: NO	
	Legal Address of real property owner: 222 W 15th St, Cir	cinnati 45202
	Federal Tax ID #(s): 92-1639062	
	Applicant Contact Person: Harman Kaur	Title: Project Manager
	Phone: (513) 319-6798 Main Contact email address: Address of subject property 1628 Walnut St Hamilton County Auditor Parcel ID#: 094 - 0007 - addresses if more than one parcel)	orarharman@gmail.com Zip: 452 <u>02</u> 0195 (attach a page listing all parcels and
	City of Cincinnati Neighborhood: Over-the-Rhine Is any other financial assistance being requested from the If yes, please indicate the Development Analyst with whom	

Space/Units to be cons	tructed/renovated:
Construction Type: New Construction Re What percentage of the existing structure is currently occ	enovation euplied: 0 %
Total sqft/units to be constructed/renovated: Commercial: 0 (sqft) Office: 0 (sqft) Residential: 3304 (sqft) Residential: 5	
Project Type: Commercial (Retail, Office etc) Industrial Multi-Unit Residential (5 or more units) Mixed-Use (Residential & Commercial) Describe the break down in use in SF below: If approved for an abatement, does the Applicant intend to enter into a Voluntary Tax Incentive Contribution Agreement (VTICA)? Yes % No (A VTICA is an agreement with a third-party non-profit designated by the City in which the Applicant would contribute a portion of the abated taxes to support neighborhood-based projects and services as well as City-wide affordable housing initiatives [note that VTICAs in the vicinity of the Streetcar are used to support streetcar operations]. As indicated the applicable City legislation & policies as this is a significant factor in determining the terms of the abatement.)	Please Indicate if the project intends to meet Leadership in Energy and Environmental Design (LEED) levels as defined by the U.S. Green Building Council (www.usgbc.org). Project is not LEED-certified LEED Silver LEED Gold LEED Platinum Please Indicate if the project will be qualified under the Living Building Chailenge program (http://living-future.org/ibc): Project is not LBC qualified LBC Full LBC Full LBC Net Zero LBC Petal (requires "Energy Petal")
General Project i	nformation:
Project Name (of Applicable): 1628 Welnut St Description of the project:	
Four Story Multi-Family Unit with 6 Residential Units.	

family homes in the City	d an 18,000 SF Medical Office Building in Sycamore Twp. She has also re-developed serveral single
taring riories in the City	a Cinamati.
Please state why thi	s project deserves a tax exemption from the City of Cincinnati and what benefits the proj hborhood where it is located:
This Project will bring hig	gh quality rental unit at an affordable price to the City of Cincinnati.
f Commercial or Inc	dustrial, state the nature of commercial/industrial activity (manufacturing, warehousitores, or other) to be conducted at the site: —
	ject's planned community engagement (link for community council boundaries):
· · · · · · · · · · · · · · · · · · ·	
	SECTION II – Job Creation/Retention N/A
nd to maintain the r	
he Company will ag femployee positions not to maintain the re- elow are to be listed ours worked divide Ohrs/week).	ree to use its best efforts to retain and/or create at least the following estimated number at the Property in connection with the Project, in accordance with the specified scheduminimum employment levels throughout the period of the incentive. The Job number of in Full Time Equivalent (FTE) positions. FTEs are calculated by the number of to by the maximum number of compensable hours for a full-time work schedum the site of the company to be retained.
he Company will ago femployee positions and to maintain the re allow are to be listed burs worked divide Ohrs/week).	ree to use its best efforts to retain and/or create at least the following estimated number at the Property in connection with the Project, in accordance with the specified schedul minimum employment levels throughout the period of the incentive. The Job number of in Full Time Equivalent (FTE) positions. FTEs are calculated by the number of to by the maximum number of compensable hours for a full-time work scheduled to the site of the company to be retained: N/A
he Company will ago femployee positions and to maintain the re elow are to be listed ours worked divide Ohrs/week). xisting positions at Full-Time Equiva ill the project involute e City of Cincinnat	ree to use its best efforts to retain and/or create at least the following estimated number at the Property in connection with the Project, in accordance with the specified schedule in a connection with the Project, in accordance with the specified schedule in Full Time Equivalent (FTE) positions. FTEs are calculated by the number of to by the maximum number of compensable hours for a full-time work schedule to the site of the company to be retained: N/A
he Company will ago femployee positions and to maintain the re glow are to be listed ours worked divide Ohrs/week). Existing positions at Full-Time Equiva and the project involute City of Cincinnat Address of Other Full-Time Equiva	ree to use its best efforts to retain and/or create at least the following estimated number at the Property in connection with the Project, in accordance with the specified schedule in the Property in connection with the Project, in accordance with the specified schedule in Full Time Equivalent (FTE) positions. FTEs are calculated by the number of to by the maximum number of compensable hours for a full-time work schedule in the site of the company to be retained: N/A

Will the project involve relocation of positions from another company location outside of the State of Ohio to the City of Cincinnati? 0					
Existing positions at other company locations autoids and the company locations are the company locations at the company locations at the company locations are the company locations at the company locations at the company locations at the company locations are the company locations at the company locations are the company locations at the co					
Address of Other Location: employees; total annual payroll \$					
Address of Other Location:	1				
Full-Time Equivalent employees: total convel convel	1				
Address of Other Location:	-				
Full-Time Equivalent employees: total angual payrall \$					
*Please attach additional sheets if other locations exceed spaces provided above.					
Estimate the number of new employees the property owner will cause to be created at the facility that comprises the project site within three years. Job creation projection must be itemized by the name of the employer (add an additional page if more than one employer). FTEs are calculated by the number of total hours worked divided by the maximum number of compensable hours for a full-time work schedule (40hrs/week):	1				
Full-Time Equivalent = employees (Total); total annual payroll \$25,800					
During the first twelve months of the agreement: 25 positions	1				
During the second twelve months of the agreement: 25 additional positions					
During the third twelve months of the agreement: 25 additional positions					
Temporary Construction 12 jobs; total annual payroll \$664,295 Length of Construction Period: 12 months					
In addition to the Full Time Equivalent positions listed above, are there any part time jobs and associated payroll? If so, please provide, as well as a description of the positions: Please provide a brief description of the Job Creation that is associated with this Project (types of jobs; e.g. fabrication, warehousing, sales, operations, management, technical, retail, etc.): First 10 months will be temporaty construction jobs. After project completion jobs will be properly management and maintenance.					
Note to Applicant: Ohio Revised Code Section 3735.673 requires the City formally to notify each county or corporation from which the company intends to relocate, and the Ohio Development, prior to approval of a ax exemption agreement. This notification must be sent prior to consideration of the exemption by Cincinnati City Council.					
SECTION III - Project Investment Real Estate Investment: Indicate the estimated cost of the construction or remodeling: \$881.351.00 996, 950, 950, 950					
Real Estate Investment:					
stimated total cost of the project (including soft costs & acquisition): \$ 1,118,513.00					
stimated Project start date: 01/2024 Estimated Project completion date: 62/2025 8.31.2025					
current Auditor's value of property (aggregate value of all parcels involved): 152,820.00	4/				
stimated post-construction value of property: 769,000.00	19.00				
Please provide appraisal or other method for determining post-construction value of the property)	. •				

Other Investment
Investment in Machinery & Equipment (M&E) at the Property: \$ N/A
Investment in Furniture, Fixtures, and Equipment (FF&E) at the Property: \$
Other Investment: \$
Description of Other Investment:
SECTION IV – Applicant Certifications
Does the property owner owe:
 Any delinquent taxes to the State of Ohio, the City of Cincinnati or another political subdivision of th State? O YES NO Any moneys to the State of a state agency for the administration or enforcement of any environmental
laws of the State? O YES NO 3. Any other moneys to the State, a state agency or a political subdivision of the State that are past due whether the amounts owed are being contested in a court of law or not? O YES NO
If the applicant responds yes to any of the three above questions, please provide details of each instance including but not limited to the location, amounts, and/or case identification numbers (please submit additional sheets for response).
The Applicant authorizes the City and/or the Ohio Department of Development to inspect the personal financial statements of the Applicant, including but not limited to tax records and other similar information no ordinarily open to public inspection; and authorizes the Ohio Environmental Protection Agency and the Ohio Department of Taxation to release information to the City and/or the Ohio Department of Development in connection with the above statements.
Note: The above statements as to taxes and other obligations, and authorization to inspect, are required by Chio Revised Code Section 9.66 (C) (1), As provided by statute, a knowingly false statement under this paragraph may be prosecuted as a first degree misdemeanor under Ohio Revised Code 2921.13 (D) and may render the Applicant Ineligible for any future economic development assistance from the state or any political subdivision.
Please initial that you have read the above. X
Project Completion: Once the project is complete, the Applicant is required to submit a CRA Completion Application Form along with required documentation noted therein. It is the Applicant's responsibility to submit this completed form to the City of Cincinnati to ensure the tax abatement will be initiated by the Hamilton County Auditor.
Please initial that you have read the above statement and understand that the abatement will not be considered by the Hamilton County Auditor's Office until the CRA Completion Application Form is complete and output

Additional Certifications by Applicant:

- The Applicant acknowledges that the property is Not Eligible for tax exemption if construction activities are commenced prior to the execution of a Community Reinvestment Area Tax Exemption Agreement between the Applicant and the City. No agreement may be executed by the City without prior approval by Cincinnati City Council.
- The Applicant acknowledges that if the application is approved by Cincinnati City Council, a \$750.00 application fee payable to "Treasurer, State of Ohio" will be due. Applicant must submit this fee to the City's Department of Community & Economic Development upon approval by Cincinnati City Council.
- The Applicant acknowledges that a Payment In Lieu of Taxes (PILOT) agreement in the amount of 33% of the annual value of the exemption with Cincinnati Board of Education will be required. The form of this PILOT agreement is available upon request.
- The Applicant acknowledges that if one of the City's considerations for granting a tax exemption is the
 applicant's representation that it will enter into a VTICA, then the failure by the Applicant to do so is
 considered grounds for the City of Cincinnati to terminate the tax exemption granted to the Applicant.
- The Applicant acknowledges that all tax exemptions must submit an Annual Report on or before March 31 of each year. This report must be submitted for each year of the tax exemption agreement including during the construction period.
- The Applicant acknowledges that all tax exemptions will be subject to an annual monitoring fee of 1% of the annual taxes exempted under the agreement or \$500, whichever is greater; no City annual fee will be greater than \$2,500 per year. This annual monitoring fee must be submitted with each Annual Report.
- The Applicant acknowledges that to be eligible for tax exemption by the City of Cincinnati, the subject property must be located within the City of Cincinnati.
- The Applicant acknowledges that exemption values are determined by the Hamilton County Auditor's Office.
- X The Applicant acknowledges that the City of Cincinnati may revoke the tax exemption any time after the first year if the property has building code violations or is delinquent on the property taxes.
- The Applicant acknowledges that the City of Cincinnati Council may rescind or alter the Ordinance granting tax exemptions.

★ The Applicant agrees to supply additional information upon request.
Please initial that you have read the above. X
Prior Agreement. Applicant represents and warrants that neither Applicant, nor any "predecessor" or "related member" is a party to another agreement granting tax exemption relating to a structure in this state at which the Applicant (or the predecessor or related member) has discontinued or intends to discontinue operations prior to the expiration of the term of that agreement. (Note: This information is required by Ohio Revised Code 3735.671 (E). As used herein "predecessor" means a person or entity that has transferred assets or equity to Applicant, which transfer resulted in the full or partial non-recognition of gain or loss, or resulted in a carryover basis, both as determined by rule adopted by the Ohio Tax Commissioner; and "related member" has the same meaning as defined in Ohio Revised Code 5733.042 without regard to division (B) of that section.)
Please initial that you have read the above. X HIL
I declare under the penalties of falsification that this application, including all enclosed documents and statements, has been examined by me, and to the best of my knowledge and belief is true, correct, and complete.
6/26/2023
Harmanil Kaur Manager
Printed Name Title (if signed as officer)

Please complete this application in its entirety and submit to the Department of Community & Economic Development along with required supporting documentation. Please make and retain a copy of this application for your records. Please allow 4 weeks for the Department of Community & Economic Development to review and follow-up on this application.

Send Completed Application to:

City of Cincinnati
Department of Community & Economic Development
805 Central Avenue, Suite 710
Cincinnati, Ohio 45202
Attention: Commercial Tax Abatement Application

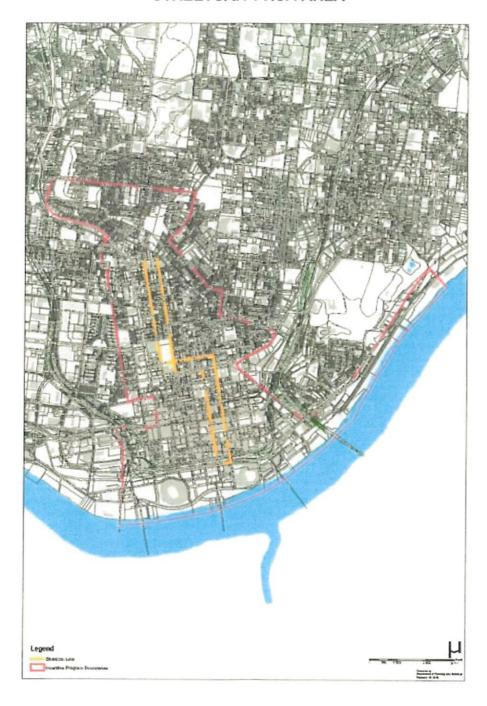
Processing Timeline

Upon receipt of a completed application, city staff will work diligently to process the request and respond to the applicant in a timely manner. For estimating purposes, below is a timeline that the applicant should use from the date of the completed application to estimate the date that the applicant will be able to commence construction if the assistance request is approved. Note that most applicants do not initially submit a complete application and for most applicants some back and forth will be required with city staff to ensure the application is complete before the internal city review process can begin.

Internal City Review & Offer Letter	Four weeks
Contract Drafting & Legislative Approval	Twelve weeks
Contract Signature & Pre-construction	
Process	Two weeks
Estimated Timeline	Eighteen weeks

Note that the applicant cannot commence construction prior to having a signed agreement from the city or the requested assistance may not be provided by the city.

STREETCAR VTICA AREA



Required Application Attachments

Please provide the following required items as a corresponding attachment. If you believe a particular item is not applicable to your project, please address the item by including an explanation of why you believe it is not applicable. Please ensure that all sections of the application are complete and that ALL REQUIRED ATTACHMENTS LISTED BELOW ARE SUBMITTED! ADDRESSED WITH YOUR APPLICATION. Please check all items that are included. If an item is left unaddressed by the Applicant, the reviewing department cannot complete its review of the application.

		
Attachment Number	Attached Y/N	Attachment Description
#1	Yes No	Public Purpose: List the major reasons why City Assistance is necessary. Discuss the project gap, why other sources are not available to fill that gap (including debt and owner equity) and how City assistance will allow the gap to be filled. For property sale requests explain why a non-competitive sale is being requested and the public benefits that will be realized.
#2	Yes	Development Team:
	Ŏ Nº	 A) Corporate Resolution, Articles of Incorporation, and an Operating/Partnership Agreement for entity applying for assistance showing who is authorized to sign for the organization B) Certificate of Good Standing from the Ohio Secretary of State for all Organizations that will be involved in the project C) Resumes of owners and/or key managers or partners. In the case of Real Estate development, provide information for the entire development team (developer, architect, contractor, leasing/sales agent, LEED certifications, etc.) D) Names, addresses, photos and a brief description of recent projects completed by the development team of similar type and size to that proposed in this application.
#3	Yes	Current Financial Statement or other acceptable third party
	O No	verification of funds from all entities or individuals who will be contributing more than 20% of the required equity for the investment.
#4	Yes	Financial Information:
	Q No	Real Estate Projects: Provide spreadsheet of 10 year cash flow projection and list all project assumptions (rent rates, revenue & expense growth, etc). Provide budget that details total project investment (reference Section III of application). These documents may be requested in Excel format.

		 Current business financial statement (less than 90 days old); Business financial projections for three fiscal years (privately held companies only); Business financial information for the last three fiscal years on affiliate businesses when appropriate.
#5	Yes No	Sources of Funds: For all sources included in the sources and uses provided in #4 above, please attach documentation: A) Conditional bank commitment and/or term sheet B) List of any additional grant requests pending or committed C) Tax credits allocated or being applied for D) Financing Projections E) Other
#6	Yes No	Cost Verifications: Cost verifications and/or third party cost estimates. If third-party estimates are not available, explain your methodology for arriving at your project budget. Please include: A) Purchase agreements for any acquisitions B) Contractor Estimates or bids for new construction and/or rehabilitation C) Architectural Contract D) Other
#7	Yes No	Environmental Site Assessments: Summary Review / Statement of Phase I & Phase II ESA results
#8	Yes No	Market Information: Summary of appraisal, market study, Real Estate comps and industry information with sources. Include a copy of any third-party or in-house market analysis completed for the preparation of financial projection assumptions (sales or lease prices, absorption and capture rates, vacancy rates, expense escalators, etc.).
#9	Yes No	Copy of proposed construction plans/renderings etc.
#10	Yes No	<u>Proposed Project Timeline</u> : Anticipated milestones – Please provide in Gantt format if available.
#11	Yes No	Legal Description of the Property Involved: This may include a survey as well as a written legal.
#12	Yes No	If this project is seeking LEED or Living Building Challenge (Full, Net Zero, or Petal [must include "Energy Petal"]) Certification, provide confirmation of registration
#13	Yes No	Application Fee (\$1,250 made payable to city of Cincinnati and \$750 for the Ohio Department of Development)

#14	Yes No	City Business Disclosure Form
#15	Yes No	SBE Utilization Plan
#16	Yes No	Balanced Development Application

Contract No.	

Community Reinvestment Area Tax Exemption Agreement

This Community Reinvestment Area Tax Exemption Agreement (this "<u>Agreement</u>") is made and entered into as of the Effective Date (as defined on the signature page hereof) by and between the CITY OF CINCINNATI, an Ohio municipal corporation (the "<u>City</u>"), and CINCINNATI CAPITAL PARTNERS 578, LLC, an Ohio limited liability company (the "<u>Company</u>").

Recitals:

- A. The City, through the adoption of Ordinance No. 274-2017 on September 27, 2017, designated the entire City of Cincinnati as a Community Reinvestment Area to encourage the development of real property and the acquisition of personal property in that area, pursuant to Ohio Revised Code Sections 3735.65 through 3735.70 (the "Statute").
- B. In accordance with the Statute, the Ohio Director of Development has forwarded to the City the Director's determination dated October 23, 2017, stating that the findings contained in Ordinance No. 274-2017 are valid and that the entire City is a Community Reinvestment Area under the Statute. By such determination, the Director of Development of the State of Ohio determined that the area within the corporate boundaries of the City of Cincinnati contains the characteristics set forth in the Statute and confirmed such area as a Community Reinvestment Area under the Statute.
- C. The Council of the City of Cincinnati has also passed Ordinance No. 275-2017 as of September 27, 2017, as amended by Ordinance No. 339-2018, passed on October 31, 2018, Ordinance No. 370-2020, passed on November 12, 2020, and Ordinance No. 24-2022, passed on February 2, 2022 (as amended, the "Commercial Policy Ordinance"), which sets forth certain additional policies, conditions and limitations regarding newly constructed or remodeled commercial and residential structures in the Community Reinvestment Area.
- D. The Company is the sole owner of certain real property within the City, located at 1628 Walnut Street, Cincinnati, Ohio 45202 (the "Property"), as further described in Exhibit A (Legal Description of Property) hereto. Notwithstanding the foregoing, the Property shall not include any residential condominiums being developed in connection with the Project (as defined below) (the "Excluded Property"), and the Company acknowledges and agrees that the City's Community Reinvestment Area program entails separate applications by the owner of any residential condominium units included within the Project. For the avoidance of doubt, the Excluded Property shall not be exempt under this Agreement; however, this provision shall not be deemed to prohibit any owners from time to time of any Excluded Property from separately applying for a tax abatement in accordance with applicable law.
- E. The Company has proposed to remodel a building located on the Property, within the boundaries of the City of Cincinnati, as more fully described in Section 1 herein (the "Project"), provided that the appropriate development incentives are available to support the economic viability of the Project.
- F. The Statute provides that if any part of a project is to be used for commercial or industrial purposes, including projects containing five or more dwelling units, in order to be eligible for tax exemption the City and the Company must enter into an agreement pursuant to Ohio Revised Code Section 3735.671 prior to commencement of construction or remodeling.
- G. The City, having appropriate authority under the Statute for this type of project, agrees (as provided herein and subject to all conditions herein) to provide the Company with the tax exemption incentives stated herein, available under the Statute, for development of the Project.
- H. The Company has submitted to the City an application for this tax exemption agreement (the "Application"), a copy of which is attached hereto as Exhibit B, has remitted with the Application

the City application fee of One Thousand Two Hundred Fifty Dollars (\$1,250) made payable to the City.

- I. The Director of the City's Department of Community and Economic Development has recommended approval of the Application on the basis that the Company is qualified by financial responsibility and business experience to create and preserve employment opportunities and improve the economic climate of the City.
- J. The Board of Education of the Cincinnati City School District (the "Board of Education"), pursuant to that certain *Tax Incentive Agreement* effective as of April 28, 2020, has approved exemptions of up to one hundred percent (100%) of Community Reinvestment Area projects, waived advance notice and right to review such projects, and waived sharing or allocation of municipal income taxes in connection with such projects.
- K. The Company has entered into (or will enter into) an agreement with the Board of Education requiring the Company to pay the Board of Education amounts equal to thirty-three percent (33%) of the full amount of exempt real property taxes that would have been paid to Hamilton County if this Agreement were not in effect (the "Board of Education Agreement").
- L. The Company represents and warrants to the City that the Company and its major tenants, if any, do not intend to relocate part or all of their operations to the City from another county or municipal corporation in the State of Ohio (the "State").
- M. The Company represents that within the past three (3) years neither the Company, nor any related member of the Company nor any entity to which the Company is a successor has discontinued operations at a project site in the State during the term of a property tax exemption agreement (under Ohio Revised Code Section 3735.671, 5709.62, 5709.63 or 5709.632) applicable to that site, and the Company acknowledges that misrepresentation hereunder will result in voiding of this Agreement.
- N. The Company represents and warrants to the City that the Company is not subject to an Enterprise Zone Agreement with the City of Cincinnati for the Property or the Project.
- O. This Agreement has been authorized by Ordinance No. _____-2024, passed by Cincinnati City Council on _____, 2024.
- P. In determining to recommend and authorize this Agreement, the Department of Community and Economic Development and City Council, respectively, have acted in material reliance on the Company's representations in the Application and herein regarding the Project including, but not limited to, representations relating to the number of jobs to be created and/or retained by the Company, the Board of Education Agreement, and the Project's effect in promoting the general welfare of the people of Cincinnati by, for example, encouraging the development of real property located in the Community Reinvestment Area and thereby promoting economic growth and vitality in Cincinnati.

NOW, THEREFORE, pursuant to Ohio Revised Code Section 3735.67(A) and in conformity with the format required under Ohio Revised Code Section 3735.671, in consideration of the mutual covenants contained herein and the benefit to be derived by the parties from the execution hereof, the parties agree as follows:

Section 1. <u>Project</u>. Upon issuance of the necessary zoning and building approvals, the Company agrees to remodel the existing building into 5 residential units consisting of approximately 3,304 square feet on the Property (the "<u>Improvements</u>") at an estimated aggregate cost of \$926,954 to commence after the execution of this Agreement and to be completed no later than August 31, 2025; *provided*, however, that the Director of the Department of Community and Economic Development (the "<u>Housing Officer</u>") may, in his or her discretion, extend such deadline for a period of up to 12 months by

written notice if, in the Director's judgment, the Company is proceeding in good faith towards completion. The remodeling shall be in compliance with applicable building code requirements and zoning regulations. In addition to the foregoing, (A) the Project shall comply with the Americans with Disabilities Act, together with any and all regulations or other binding directives promulgated pursuant thereto (collectively, the "ADA"), and (B) if (i) any building(s) within the Project is subject to the accessibility requirements of the ADA (e.g., by constituting a "place of public accommodation" or another category of structure to which the ADA is applicable) and (ii) such building(s) is not already required to meet the Contractual Minimum Accessibility Requirements (as defined below) pursuant to the ADA, applicable building code requirements, or by any other legal requirement, then the Company shall cause such building(s) to comply with the Contractual Minimum Accessibility Requirements in addition to any requirements pursuant to the ADA and the applicable building code or legal requirement. As used herein, "Contractual Minimum Accessibility Requirements" means that a building shall, at a minimum, include (1) at least one point of entry (as used in the ADA), accessible from a public right of way, with respect to which all architectural barriers (as used in the ADA) to entry have been eliminated, and (2) if such accessible point of entry is not a building's primary point of entry, conspicuous signage directing persons to such accessible point of entry.

Real Property Tax Exemption. Subject to the satisfaction of the conditions set forth in this Agreement, the City approves exemption from real property taxation, pursuant to and to the fullest extent authorized by the Statute, of one hundred percent (100%) of the amount by which the Improvements increase the assessed value of the Property as determined by the Hamilton County Auditor, for a period of fifteen (15) years, provided that the Company shall have entered into the Board of Education Agreement. Within 120 days after completion of the Project (unless otherwise extended in writing by the City's Housing Officer), the Company must file the appropriate application for tax exemption with the City's Housing Officer. The Company is solely responsible to take this action. Upon receipt of the application for tax exemption, the City will proceed with the exemption authorized by this Agreement. accordance with Ohio Revised Code Section 3735.67, the exemption is conditioned on verification by the Housing Officer of (A) the completion of remodeling, (B) the cost of remodeling, (C) the facts asserted in the application for exemption and (D) if a remodeled structure is a structure of historical or architectural significance as designated by the City, state or federal government, that the appropriateness of the remodeling has been certified in writing by the appropriate agency. If the required verification is made, the Housing Officer will forward the exemption application to the Hamilton County Auditor with the necessary certification by the Housing Officer. Subject to the conditions set forth in this Agreement, the exemption commences the first tax year for which the Improvements would first be taxable were the Improvements not exempted from taxation. The dates provided in this paragraph refer to tax years in which the subject property is assessed, as opposed to years in which taxes are billed. No exemption shall commence after tax year 2025 nor extend beyond the earlier of (i) tax year 2039 or (ii) the end of the fifteenth (15th) year of exemption.

Section 3. <u>Use; Maintenance; Inspections</u>. The Company shall use the Property solely for the purposes described in Section 1 hereof and shall properly maintain and repair the Property throughout the period of tax exemption authorized herein. The Company authorizes the Housing Officer, or the Housing Officer's designees, to enter upon the Property as reasonably required to perform property inspections in accordance with Ohio Revised Code Section 3735.68.

Section 4. <u>Compliance with Board of Education Agreement</u>. As a condition of the tax exemption authorized under this Agreement, the Company agrees to enter into and comply with its obligation under the Board of Education Agreement.

Section 5. <u>Duty of Company to Pay Taxes</u>. As required by Ohio Revised Code Section 3735.671(B)(3), the Company shall pay such real property taxes as are not exempted under this Agreement and are charged against the Property and shall file all tax reports and returns as required by law. If the Company fails to pay such taxes or file such returns and reports, exemptions from taxation granted or authorized under this Agreement are rescinded beginning with the year for which such taxes are charged or such reports or returns are required to be filed and continuing thereafter.

- Section 6. Company Certifications Regarding Non-Delinquency of Tax Obligations. As required by Ohio Revised Code Section 3735.671(B)(4), the Company certifies that at the time this Agreement is executed, the Company does not owe any delinquent real or tangible personal property taxes to any taxing authority of the State, and does not owe delinquent taxes for which the Company is liable under Ohio Revised Code Chapters 5735, 5739, 5741, 5743, 5747 or 5753, or if such delinquent taxes are owed, the Company currently is paying the delinquent taxes pursuant to an undertaking enforceable by the State or an agent or instrumentality thereof, has filed a petition in bankruptcy under 101, et seq., or such a petition has been filed against the Company. For the purposes of this certification, delinquent taxes are taxes that remain unpaid on the latest day prescribed for payment without penalty under the chapter of the Ohio Revised Code governing payment of those taxes.
- Section 7. Covenant of Satisfaction of Tax and Other Obligations. In accordance with Ohio Revised Code Section 9.66, (A) the Company affirmatively covenants that it does not owe: (i) any delinquent taxes to the State or to a political subdivision of the State; (ii) any moneys to the State or a State agency for the administration or enforcement of any environmental laws of the State; or (iii) any other moneys to the State, a State agency or a political subdivision of the State that are past due, regardless of whether the amounts owed are being contested in a court of law or not; (B) the Company authorizes the City and/or the State to inspect the personal financial statements of the Company, including tax records and other similar information not ordinarily open to public inspection; and (C) the Company authorizes the Ohio Environmental Protection Agency and the Ohio Department of Taxation to release information to the City and or other State departments in connection with the above statements. As provided by statute, a knowingly false statement under this section may be prosecuted as a first degree misdemeanor under Ohio Revised Code Section 2921.13, may render the Company ineligible for any future economic development assistance from the State or any political subdivision of the State, and will result in the City requiring the Company's repayment of any assistance provided by the City in connection with the Project.
- Section 8. <u>City Cooperation</u>. As required by Ohio Revised Code Section 3735.671(B), upon specific request from the Company, the City shall perform such acts as are reasonably necessary or appropriate to effect, claim, reserve and maintain exemptions from taxation granted under this Agreement including, without limitation, joining in the execution of all documentation and providing any necessary certificates required in connection with such exemptions.
- Section 9. <u>Continuation of Exemptions</u>. As provided in Ohio Revised Code Section 3735.671(B), if for any reason the City revokes the designation of the City of Cincinnati as a Community Reinvestment Area, entitlements granted under this Agreement shall continue for the number of years specified under this Agreement, unless the Company materially fails to fulfill its obligations under this Agreement and the City terminates or modifies the exemptions from taxation authorized pursuant to this Agreement.
- Section 10. <u>City Not Liable</u>. The Company acknowledges that the exemption authorized in this Agreement is subject to approval and implementation by the appropriate state and/or county taxing authorities. The Company acknowledges that the City does not give any guarantee or assurance that the exemption approved in this Agreement will be so approved, and the Company agrees that in no event shall the Company seek to hold the City liable in any way in the event such exemption is not granted or implemented.

Section 11. <u>Small Business Enterprise Program.</u>

A. <u>Compliance with Small Business Enterprise Program</u>. The policy of the City is that a fair share of contracts be awarded to Small Business Enterprises (as such term is defined in Cincinnati Municipal Code ("<u>CMC</u>") Section 323-1-S, "<u>SBEs</u>"). Pursuant to CMC Section 323-11, the City's annual goal for SBE participation shall be thirty percent (30%) of the City's total dollars spent for construction (as such term is defined in CMC Section 323-1-C4), supplies (as such term is defined in CMC Section 323-1-S) and professional services (as such term is defined in CMC Section 323-1-P2).

Accordingly, the Company shall use its best efforts and take affirmative steps to achieve the City's goal of voluntarily meeting thirty percent (30%) SBE participation. A list of SBEs may be obtained from the City's Department of Economic Inclusion. The Company may refer interested firms to the City's Department of Economic Inclusion for review and possible certification as an SBE. The Company shall comply with the provisions of CMC Chapter 323, including without limitation taking at least the following affirmative steps:

- (i) Including qualified SBEs on solicitation lists.
- (ii) Assuring that SBEs are solicited whenever they are potential sources. The Company must advertise, on at least two separate occasions, both in local minority publications and in other local newspapers of general circulation, invitations to SBEs to provide services, to supply materials, or to bid on construction contracts, as applicable.
- (iii) When economically feasible, dividing total requirements into small tasks or quantities so as to permit maximum SBE participation.
- (iv) If any subcontracts are to be let, the Company shall require the prime contractor (if different from the Company) to take the above affirmative steps.
- (v) Prior to the commencement of work under any subcontracts, the Company shall provide to the City a list of such subcontractors, including information as to the dollar amount of the subcontracts and such other information as may be requested by the City. The Company shall update the report monthly.
- (vi) The Company shall periodically document its best efforts and affirmative steps to meet the above SBE participation goals by submitting such information as may be requested from time to time by the City.
- B. Remedies for Noncompliance with Small Business Enterprise Program. Failure of the Company or its contractors and subcontractors to take the affirmative steps specified above, to provide fair and equal opportunity to SBEs, or to provide technical assistance to SBEs as may be necessary to reach SBE participation as set out in CMC Chapter 323 may be construed by the City as failure of the Company to use its best efforts, and, in addition to other remedies under this Agreement, may be a cause for the City to file suit in Common Pleas Court to enforce specific performance of the terms of this Section. The provisions of CMC Section 323-99 are hereby incorporated by reference into this Agreement.
- Section 12. <u>Jobs</u>. The Company represents that, as of the date of the execution of this Agreement, the Company has no existing employment at the Property or in the State.

Section 13. Job Creation and Retention.

- A. <u>Jobs to be Created by Company</u>. The Company agrees to use its best efforts to create (i) 1 full-time permanent jobs, and (ii) 12 full-time temporary construction jobs, at the Property in connection with the Project. In the case of the construction jobs, the job creation and retention period shall be concurrent with remodeling, and in the case of the other jobs described herein, the job creation period shall begin upon completion of remodeling and shall end three (3) years thereafter.
- B. <u>Company's Estimated Payroll Increase</u>. The Company's increase in the number of employees will result in approximately (i) \$25,800 of additional annual payroll with respect to the full-time permanent jobs, and (ii) \$664,295 of additional annual payroll prior to the completion of the Project with respect to the full-time temporary construction jobs.
- C. <u>Community Reinvestment Area Employment</u>. The Company shall (i) adopt hiring practices to ensure that at least twenty-five percent (25%) of the new employees shall be residents of the City of Cincinnati and (ii) give preference to residents of the City relative to residents of the State who do not reside in the City when hiring new employees under this Agreement.

- D. <u>Posting Available Employment Opportunities</u>. To the extent allowable by law, the Company shall use its best efforts to post available employment opportunities within the Company's organization or the organization of any subcontractor working with the Company with the Ohio Means Jobs Center, 1916 Central Parkway, Cincinnati, Ohio 45214-2305, through its Employer Services Unit Manager at 513-746-7200.
- Section 14. <u>Equal Employment Opportunity</u>. This Agreement is subject to the City's Equal Employment Opportunity Program contained in CMC Chapter 325. The Equal Employment Opportunity Clause in CMC Section 325-9 is incorporated by reference in this Agreement. The term "Company" is substituted for "Contractor" throughout CMC Section 325-9 in the context of this Agreement.
- Section 15. Compliance with Immigration and Nationality Act. In the performance of its obligations under this Agreement, the Company agrees to comply with the provisions of the Immigration and Nationality Act codified at 8 U.S.C. §§ 1324a(a)(1)(A) and (a)(2). Any noncompliance with such provisions shall be solely determined by either the federal agencies authorized to enforce the Immigration and Nationality Act or the U.S. Attorney General, in accordance with Executive Order 12989 of the U.S. President dated February 13, 1996, and as amended by Executive Order 13465 of the U.S. President dated June 6, 2008.
- Section 16. Default. As provided in Ohio Revised Code Section 3735.671(B), if the Company materially fails to fulfill its obligations under this Agreement, or if the City determines that the certification as to delinquent taxes required by this Agreement (Section 6 hereof) or the covenant of satisfaction of tax and other obligations (Section 7 hereof) is fraudulent, the City may terminate or modify the exemptions from taxation granted or authorized under this Agreement and may require the repayment by the Company of the amount of taxes that would have been payable had the Improvements not been exempted from taxation pursuant to this Agreement. A modification of exemption may be in the form of reduction in the number of years that eligible property is exempt and/or a reduction in the exemption percentage. The City shall provide written notice to the Company prior to finding the Company in default under this section. The notice shall provide the Company with not less than thirty (30) days to cure the default prior to City termination or modification of the exemptions under this Agreement. The City may extend the cure period as reasonably necessary under the circumstances. In the event of such termination or modification, the City is authorized to so notify the appropriate taxing authorities in order to effect the termination or modification. If repayment of previously exempt taxes is required by the City under this Section, such amount shall be paid as directed by the City within thirty (30) days of written demand. The City may secure repayment of such taxes by a lien on the Property in the amount required to be repaid. Such a lien shall attach, and may be perfected, collected, and enforced, in the same manner as a mortgage lien on real property, and shall otherwise have the same force and effect as a mortgage lien on real property. Amounts due and not paid when due under this Section 16 shall bear interest at the rate specified in Ohio Revised Code Section 1343.03(A) (as in effect on the date of the City's payment demand).
- Section 17. <u>Annual Review and Report</u>. As required by Ohio Revised Code Sections 3735.671(B)(5) and 5709.85, the Company shall provide to the City's Tax Incentive Review Council (or to the City Manager if so requested by the City) any information reasonably required by the Council or the City Manager to evaluate the Company's compliance with this Agreement, including returns filed pursuant to Ohio Revised Code Section 5711.02 if requested by the Council or City Manager. The performance of the Company's obligations stated in this Agreement shall be subject to annual review by the City's Tax Incentive Review Council (the "<u>Annual Review and Report</u>"). The Company shall submit information for the Annual Review and Report to the City no later than March 1 of each year.

Section 18. Revocation.

A. <u>Generally</u>. Pursuant to Ohio Revised Code Section 3735.68, the housing officer shall make annual inspections of the properties within the community reinvestment area upon which are located structures or remodeling for which an exemption has been granted under Ohio Revised Code Section 3735.67. If the housing officer finds that the property has not been

properly maintained or repaired due to the neglect of the Company, the housing officer may revoke the exemption at any time after the first year of exemption. If the Company has materially failed to fulfill its obligations under this Agreement, or if the owner is determined to have violated division (E) of that section (see Section 18(B) of this Agreement), City Council, subject to the terms of the agreement, may revoke the exemption at any time after the first year of exemption. The housing officer or City Council shall notify the county auditor and the Company that the tax exemption no longer applies. If the housing officer or legislative authority revokes a tax exemption, the housing officer shall send a report of the revocation to the community reinvestment area housing council and to the tax incentive review council established pursuant to section 3735.69 or 5709.85 of the Revised Code, containing a statement of the findings as to the maintenance and repair of the property, failure to fulfill obligations under the written agreement, or violation of division (C) of Ohio Revised Code Section 3735.671, and the reason for revoking the exemption.

B. <u>Prior Statutory Violations</u>. The Company represents and warrants to the City that it is not prohibited by Ohio Revised Code Section 3735.671(C) from entering into this Agreement. As required by Ohio Revised Code Section 3735.671(B)(7), exemptions from taxation granted or authorized under this Agreement shall be revoked if it is determined that the Company, any successor to the Company or any related member (as those terms are defined in division (C) of Ohio Revised Code Section 3735.671 has violated the prohibition against entering into this Agreement under division (C) of Ohio Revised Code Sections 5709.62, 5709.63, or 5709.632 prior to the time prescribed by that division or either of those sections.

Section 19. False Statements; Penalties; Material Representations.

- Generally. As required in connection with Ohio Revised Code Section 9.66(C), the Company affirmatively covenants that it has made no false statements to the State or the City in the process of obtaining approval for this Agreement. If any representative of the Company has knowingly made a false statement to the State or the City to obtain approval for this Agreement, or if the Company fails to provide any information expressly required under the Application, the Company shall be required to immediately return all benefits received under this Agreement (by payment of the amount of taxes exempted hereunder, paid as directed by the City within thirty (30) days of written demand) and the Company shall be ineligible for any future economic development assistance from the State, any State agency or any political subdivision of the State pursuant to Ohio Revised Code Section 9.66(C)(1). Amounts due and not paid under this Section 19 shall bear interest at the rate of twelve percent (12%) per year. Any person who provides a false statement to secure economic development assistance (as defined in Ohio Revised Code Section 9.66) may be guilty of falsification, a misdemeanor of the first degree, pursuant to Ohio Revised Code Section 2921.13(F)(1), which is punishable by fine of not more than One Thousand Dollars (\$1,000) and/or a term of imprisonment of not more than six (6) months.
- B. <u>Material Representations</u>. The Parties acknowledge and agree that a material failure by the Company to comply with its representations concerning the Board of Education Agreement shall constitute an event of default for purposes of Section 16 (*Default*) and the basis for revocation under Section 18 (*Revocation*). Nothing in this Section 19.B shall operate to limit the City's enforcement authority under this Agreement including, without limitation, Section 16, Section 18, and Section 19.A.

Section 20. <u>Conflict of Interest</u>. The Company covenants that, to the Company's knowledge, no employee of the City has any personal interest, direct or indirect, in any matters pertaining to the Project, and the Company agrees to take appropriate steps to prevent any employee of the City from obtaining any such interest throughout the term of this Agreement.

Section 21. <u>Annual Fee.</u> The Company shall pay an annual fee of Five Hundred Dollars (\$500) or one percent (1%) of the annual taxes exempted under this Agreement, whichever is greater, but not to exceed Two Thousand, Five Hundred Dollars (\$2,500) per annum. This fee is due with submission of the information for Annual Review and Report by March 1 of each year.

Section 22. <u>Discontinued Operations</u>. As provided in Ohio Revised Code Section 3735.671(C), if, prior to the expiration of the term of this Agreement, the Company discontinues operations at the Project so that the Property is no longer being used for the purposes described in Section 1 hereof, then the Company, its successors, and any related member shall not enter into an agreement under Ohio Revised Code Sections 3735.671, 5709.62, 5709.63, or 5709.632, and no legislative authority shall enter into such an agreement with the Company, its successors or any related member prior to the expiration of three (3) years after the discontinuation of operations. As used in this Section 22, "successors" and "related member" shall have the meanings set forth in Ohio Revised Code Section 3735.671(C).

Section 23. <u>Notices</u>. Unless otherwise specified herein, each party shall address written notices, demands and communications in connection with this Agreement to the other party as follows (or to such other address as is communicated in accordance with this Section):

To the City:

City of Cincinnati
Attention: Director of the Department of Community and Economic Development
Centennial Plaza Two, Suite 700
805 Central Avenue
Cincinnati, Ohio 45202

To the Company:

Cincinnati Capital Partners 578, LLC Attention: Harman Kaur 222 W. 15th Street Cincinnati, Ohio 45202

If the Company sends a notice to the City alleging that the City is in default under this Agreement, the Company shall simultaneously send a copy of such notice to: City Solicitor, City of Cincinnati, 801 Plum Street, Room 214, Cincinnati, OH 45202.

Section 24. <u>Acknowledgment of City Participation</u>. The Company agrees to acknowledge the support of the City on construction signs, project and exhibition signage, and any publicity such as that appearing on the internet, television, cable television, radio, or in the press or any other printed media. In identifying the City as a Project partner, the Company shall use either the phrase "Project Assistance by the City of Cincinnati" or a City of Cincinnati logotype or other form of acknowledgement that has been approved in advance in writing by the City.

Section 25. <u>Entire Agreement</u>. This Agreement and the Exhibits attached hereto constitute the entire agreement between the City and the Company with respect to the subject matter herein, superseding any prior or contemporaneous agreement with respect thereto.

Section 26. <u>Governing Law.</u> This Agreement is entered into and is to be performed in the State. The City and the Company agree that the law of the State of Ohio shall govern the rights, obligations, duties and liabilities of the parties to this Agreement and shall govern the interpretation of this Agreement.

- Section 27. <u>Waiver</u>. The City's waiver of any breach by the Company of any provision of this Agreement shall not constitute or operate as a waiver by the City of any other breach of such provision or of any other provisions, nor shall any failure or delay by the City to enforce any provision hereof operate as a waiver of such provision or of any other provision.
- Section 28. <u>Severability</u>. This Agreement shall be severable; if any part or parts of this Agreement shall for any reason be held invalid or unenforceable by a court of competent jurisdiction, all remaining parts shall remain binding and in full force and effect.
- Section 29. <u>Amendment</u>. This Agreement may be modified or amended only by a written agreement duly executed by the parties hereto or their representatives.
- Section 30. <u>Non-Assignment</u>. As required by Ohio Revised Code Section 3735.671(B)(6), this Agreement is not transferable or assignable by the Company without the express written approval of the City Manager of the City. If the Company has entered into a Board of Education Agreement in connection with the Property, the City shall not approve the assignment of this Agreement unless the assignee has assumed the Company's remaining obligations under the Board of Education Agreement. Failure to assign or otherwise perform the Company's obligations under the Board of Education Agreement upon transfer of the Property during the term of the tax abatement authorized by this Agreement shall be basis for revocation of the tax exemption under Section 18.
- Section 31. <u>Recording</u>. At its election, the City may record this Agreement at the City's expense in the Hamilton County Recorder's Office.
- Section 32. <u>Legislative Action Required</u>. As provided in Ohio Revised Code Section 3735.671, the Company and the City acknowledge that this Agreement must be approved by formal action of the City Council of the City as a condition for this Agreement to take effect. Notwithstanding anything to the contrary herein, this Agreement shall take effect after the later of the date of such approval or the final date of execution of this Agreement by all parties.
- Section 33. Additional Representations and Warranties of Company. The Company represents and warrants that (a) it is duly organized and existing and it has full power and authority to take, and has taken, all action necessary to execute and deliver this Agreement and any other documents required or permitted to be executed or delivered by it in connection with this Agreement, and to fulfill its obligations hereunder; (b) no notices to, or consents, authorizations or approvals of, any person are required (other than any already given or obtained) for its due execution, delivery and performance of this Agreement; and (c) this Agreement has been duly executed and delivered by it and constitutes the legal, valid and binding obligation of the Company.
- Section 34. <u>Certification as to Non-Debarment</u>. The Company represents that neither it nor any of its principals is presently debarred by any federal, state, or local government agency. In completing the Project, the Company shall not solicit bids from any contractors or subcontractors who are identified as being debarred by any federal, state, or local government agency. If the Company or any of its principals becomes debarred by any federal, state, or local government agency during the term of this Agreement, the company shall be considered in default under this Agreement.
- Section 35. <u>Appeals</u>. Pursuant to Ohio Revised Code Section 3735.70, a person aggrieved under the Statute or this Agreement may appeal to the community reinvestment area housing council, which shall have the authority to overrule any decision of a housing officer. Appeals may be taken from a decision of the council to the court of common pleas of the county where the area is located.

Section 36. Wage Enforcement.

(i) <u>Applicability</u>. Council passed Ordinance No. 22-2016 on February 3, 2016, which ordained Chapter 326 (Wage Enforcement) of the Cincinnati Municipal Code (the "<u>Wage Enforcement Chapter</u>"). The Wage Enforcement Chapter was then amended by Ordinance No. 96-2017, passed May

- 17, 2017. As amended, the Wage Enforcement Chapter imposes certain requirements upon persons entering into agreements with the City whereby the City provides an incentive or benefit that is projected to exceed \$25,000, as described more particularly in the Wage Enforcement Chapter. Cincinnati Municipal Code Section 326-5 requires that the language below be included in contracts subject to the Wage Enforcement Chapter.
- (ii) <u>Required Contractual Language</u>. Capitalized terms used, but not defined, in this clause (ii) have the meanings ascribed thereto in the Wage Enforcement Chapter.
- (a) This contract is or may be subject to the Wage Enforcement provisions of the Cincinnati Municipal Code. These provisions require that any Person who has an Agreement with the city or with a Contractor or Subcontractor of that Person shall report all Complaints or Adverse Determinations of Wage Theft and Payroll Fraud (as each of those terms is defined in Chapter 326 of the Cincinnati Municipal Code) against the Contractor or Subcontractors to the Department of Economic Inclusion within 30 days of notification of the Complaint or Adverse Determination.
- (b) If this contract is subject to the Wage Enforcement provisions of Chapter 326 of the Cincinnati Municipal Code, the Person entering into this contract is required to include provisions in solicitations and contracts regarding a Development Site that all employers, Contractors or Subcontractors performing or proposing to perform work on a Development Site provide an initial sworn and notarized "Affidavit Regarding Wage Theft and Payroll Fraud" on a form prescribed by the city manager or his or her designee and, within 30 days of an Adverse Determination or Complaint of Wage Theft or Payroll Fraud, shall provide an "Amended Affidavit Regarding Wage Theft and Payroll Fraud" on a form prescribed by the city manager or his or her designee.
- (c) If this contract is subject to the Wage Enforcement provisions of Chapter 326 of the Cincinnati Municipal Code, the Person entering into this contract is required to authorize, and does hereby specifically authorize, any local, state or federal agency, court, administrative body or other entity investigating a complaint of Wage Theft or Payroll Fraud against the Person (collectively "investigative bodies") to release to the City's Department of Economic Inclusion any and all evidence, findings, complaints and determinations associated with the allegations of Wage Theft or Payroll Fraud upon the City's request and further authorizes such investigative bodies to keep the City advised regarding the status of the investigation and ultimate determination. If the investigative bodies require the Person to provide additional authorization on a prescribed form or in another manner, the Person shall be required to provide such additional authorization within 14 days of a request by the City.
- (d) If this Agreement is subject to the Wage Enforcement provisions of Chapter 326 of the Cincinnati Municipal Code, the Person entering into this Agreement shall include in its contracts with all Contractors language that requires the Contractors to provide the authorizations set forth in subsection (c) above and that further requires each Contractor to include in its contracts with Subcontractors those same obligations for each Subcontractor and each lower tier subcontractor.
- (e) If this Agreement is subject to the Wage Enforcement provisions of Chapter 326 of the Cincinnati Municipal Code, the Person entering into this Agreement shall post a conspicuous notice on the Development Site throughout the entire period work is being performed pursuant to the Agreement indicating that the work being performed is subject to Cincinnati Municipal Code Chapter 326, Wage Enforcement, as administered by the City of Cincinnati Department of Economic Inclusion. Such notice shall include contact information for the Department of Economic Inclusion as provided by the department.
- (f) Under the Wage Enforcement provisions, the City shall have the authority, under appropriate circumstances, to terminate this contract or to reduce the incentives or subsidies to be provided under this contract and to seek other remedies, including debarment.

Section 37. <u>Legal Requirements</u>. In completing and operating the Project, the Company shall comply with all applicable statutes, ordinances, regulations, and rules of the government of the United States, State of Ohio, County of Hamilton, and City of Cincinnati.

Section 38. <u>Counterparts and Electronic Signatures</u>. This Agreement may be executed by the parties hereto in two or more counterparts and each executed counterpart shall be considered an original but all of which together shall constitute one and the same instrument. This Agreement may be executed and delivered by electronic signature; any original signatures that are initially delivered electronically shall be physically delivered as soon as reasonably possible.

Remainder of this page intentionally left blank. Signature page follows.

Executed by the parties on the dates indicated below, effective as of the later of such dates (the "Effective Date").

an Ohio municipal corporation	CINCINNATI CAPITAL PARTNERS 578, LLC, an Ohio limited liability company
By: Sheryl M. M. Long, City Manager Date:, 2024	By: Printed Name: Title:, 2024 Authorized by resolution dated
Approved as to Form:	
Assistant City Solicitor	
Certified Date:	
Fund/Code:	
Amount:	
By:	
Karen Alder, City Finance Director	

Contract No.	

Exhibit A to CRA Agreement

LEGAL DESCRIPTION OF PROPERTY

Property Address: 1628 Walnut Street, Cincinnati, Ohio 45202

Auditior's Parcel ID: 094-0007-0195-00

Situate in the City of Cincinnati, Hamilton County, Ohio, being known on the plat of Hugh Moore's Subdivision of Lots, made under Order of Partition from the Superior Court of Cincinnati, in the year 1851, as Lot One Hundred Fifty (150), fronting 20 feet on the east side of Walnut Street, and extending back eastwardly the full length of said lot, in the rear line of the lots fronting on McMicken Avenue (formerly Hamilton Road).

APPLICATION FOR TAX EXEMPTION

TO BE ATTACHED



APPLICATION FOR COMMERCIAL TAX ABATEMENT

CITY OF CINCINNATI COMMUNITY REINVESTMENT AREA

COMMERCIAL, INDUSTRIAL, MIXED-USE, MULTI-UNIT (5+ UNITS)

Note: After review and recommendation by the Department of Community & Economic Development, all applications must be reviewed and approved by the City of Cincinnati Council before commencing construction. Any projects that start construction before City Council approval will be INELIGIBLE for a Commercial CRA Tax Abatement.

SECTION I - Applicant/Project Informati

Applicant Information:

	Applicant in	ormation.
	Legal Name of Property Owner Applying for Abatement:	Cincinnati Capital Partners 578
	Form of business enterprise LLC	(corporation, partnership,
	proprietorship, LLC, non-profit, or other)	
	Is the Applicant affiliated with a larger developer or devel	opment entity? (Yes / No). If Yes, please provide the
	name of this developer or development entity: NO	
	Legal Address of real property owner: 222 W 15th St, C	Cincinnati 45202
I	Federal Tax ID #(s): 92-1639062	
	Applicant Contact Person: Harman Kaur	Title: Project Manager
	Phone: (513) 319-6798 Main Contact email address Address of subject property 1628 Walnut St Hamilton County Auditor Parcel ID#: 094 - 0007 addresses if more than one parcel)	Zip: 452 ⁰²
	City of Cincinnati Neighborhood: Over-the-Rhine Is any other financial assistance being requested from the lift yes, please indicate the Development Analyst with who	

Space/Units to be cons	tructed/renovated:
Construction Type: New Construction Re What percentage of the existing structure is currently occ	novation upied: 0%
Total sqft/units to be constructed/renovated: Commercial: 0 (sqft) Office: 0 (sqft) Residential: 5	sqft) Industrial: 0 (sqft) (# of units)
Project Type: Commercial (Retail, Office etc) Industrial Multi-Unit Residential (5 or more units) Mixed-Use (Residential & Commercial) Describe the break down in use in SF below:	Please indicate if the project intends to meet Leadership in Energy and Environmental Design (LEED) levels as defined by the U.S. Green Building Council (www.usgbc.org). Project is not LEED-certified LEED Silver LEED Gold LEED Platinum Please indicate if the project will be qualified under the Living Building Challenge program (http://living-future.org/lbc):
If approved for an abatement, does the Applicant intend to enter into a Voluntary Tax Incentive Contribution Agreement (VTICA)? Yes % No (A VTICA is an agreement with a third-party non-profit designated by the City in which the Applicant would contribute a portion of the abated taxes to support neighborhood-based projects and services as well as City-wide affordable housing initiatives [note that VTICAs in the vicinity of the Streetcar are used to support streetcar operations]. As indicated the applicable City legislation & policies as this is a significant factor in determining the terms of the abatement.)	Project is <u>not</u> LBC qualified LBC Full LBC Net Zero LBC Petal (requires "Energy Petal")
General Project In	nformation:
Project Name (of Applicable): 1628 Walnut St Description of the project: Four Story Multi-Family Unit with 5 Residential Units.	

Please provide a brief description of the	he applicant's development experience:
Applicant has developed an 18,000 SF Medica	al Office Building in Sycamore Twp. She has also re-developed serveral single
family homes in the City of Cincinnati.	
will bring to the neighborhood where it	
This Project will bring high quality rental unit at	an affordable price to the City of Cincinnati.
f Commercial or Industrial, state the wholesale or retail stores, or other) to be	nature of commercial/industrial activity (manufacturing, warehousing
	nmunity engagement (link for community council boundaries):
SECTION	ON II – Job Creation/Retention N/A
lob Creation and Retention: The Company will agree to use its best of employee positions at the Property in and to maintain the minimum employmelow are to be listed in Full Time Equours worked divided by the maximum.	ON II – Job Creation/Retention N/A efforts to retain and/or create at least the following estimated number connection with the Project, in accordance with the specified schedule, nent levels throughout the period of the incentive. The Job numbers sivalent (FTE) positions. FTEs are calculated by the number of total um number of compensable hours for a full-time work schedule
The Company will agree to use its best of employee positions at the Property in and to maintain the minimum employmelow are to be listed in Full Time Equours worked divided by the maximus 40hrs/week).	efforts to retain and/or create at least the following estimated number connection with the Project, in accordance with the specified schedule, nent levels throughout the period of the incentive. The Job numbers sivalent (FTE) positions. FTEs are calculated by the number of total um number of compensable hours for a full-time work schedule
he Company will agree to use its best femployee positions at the Property in and to maintain the minimum employmelow are to be listed in Full Time Equours worked divided by the maximus Ohrs/week). Existing positions at the site of the confidence of the project involve relocation of the project involves the	efforts to retain and/or create at least the following estimated number connection with the Project, in accordance with the specified schedule, nent levels throughout the period of the incentive. The Job numbers vivalent (FTE) positions. FTEs are calculated by the number of total number of compensable hours for a full-time work schedule
lob Creation and Retention: The Company will agree to use its best of employee positions at the Property in and to maintain the minimum employmelow are to be listed in Full Time Equours worked divided by the maximum 40hrs/week). In the project involve relocation of presenting positions at other company in the company in the project involve relocation of presenting positions at other company in the company i	efforts to retain and/or create at least the following estimated number connection with the Project, in accordance with the specified schedule, nent levels throughout the period of the incentive. The Job numbers vivalent (FTE) positions. FTEs are calculated by the number of total um number of compensable hours for a full-time work schedule ompany to be retained: employees; total annual payroll \$0 positions from another company location in the State of Ohio to
The Company will agree to use its best of employee positions at the Property in and to maintain the minimum employmelow are to be listed in Full Time Equours worked divided by the maximum 40hrs/week). Existing positions at the site of the confidence of Full-Time Equivalent 0 Full-Time Equivalent 0 Yes Risting positions at other company limits and positions at other co	efforts to retain and/or create at least the following estimated number connection with the Project, in accordance with the specified schedule, nent levels throughout the period of the incentive. The Job numbers sivalent (FTE) positions. FTEs are calculated by the number of total um number of compensable hours for a full-time work schedule ompany to be retained:
The Company will agree to use its best of employee positions at the Property in and to maintain the minimum employmelow are to be listed in Full Time Equours worked divided by the maximum 40hrs/week). Existing positions at the site of the conformal Full-Time Equivalent On Yes Conformation of the Conform	efforts to retain and/or create at least the following estimated number connection with the Project, in accordance with the specified schedule, nent levels throughout the period of the incentive. The Job numbers vivalent (FTE) positions. FTEs are calculated by the number of total number of compensable hours for a full-time work schedule Ompany to be retained:
The Company will agree to use its best of employee positions at the Property in and to maintain the minimum employmelow are to be listed in Full Time Equours worked divided by the maximus 40hrs/week). Existing positions at the site of the conformal Full-Time Equivalent One City of Cincinnati? Address of Other Location(s): N/A Full-Time Equivalent Address of Other Location(s):	efforts to retain and/or create at least the following estimated number connection with the Project, in accordance with the specified schedule, nent levels throughout the period of the incentive. The Job numbers vivalent (FTE) positions. FTEs are calculated by the number of total number of compensable hours for a full-time work schedule Ompany to be retained:

(00165030-13

Will the project involve relocation of po Ohio to the City of Cincinnati? 0	ositions from another company location outside of the State of				
Existing positions at other company to Address of Other Location:					
Full-Time Equivalent	employees; total annual payroll \$				
Address of Other Location:					
Full-Time Equivalent	employees; total annual payroll \$				
Address of Other Location:	=				
Full-Time Equivalent	employees; total annual payroli \$				
*Please attach additional sheets if other lo	ocations exceed spaces provided above.				
employer (add an additional page if more hours worked divided by the maximum (40hrs/week):	Estimate the number of new-employees the property owner will cause to be created at the facility that comprises the project site within three years. Job creation projection must be itemized by the name of the imployer (add an additional page if more than one employer). FTEs are calculated by the number of total divided by the maximum number of compensable hours for a full-time work schedule 40hrs/week):				
	employees (Total); total annual payroll \$25,800				
During the accord to the a	agreement: _25 positions				
During the second twelve months of t	he agreement: _25 additional positions				
During the third twelve months of the	agreement: _25 additional positions				
	jobs; total annual payroll \$664,295				
Length of Construction Period: 12 mon					
Please provide a brief description of the Jufabrication, warehousing, sales, operations	t positions listed above, are there any part time jobs and ide, as well as a description of the positions: ob Creation that is associated with this Project (types of jobs; e.g., management, technical, retail, etc.):				
and maintenance.	After project completion jobs will be property management				
tax exemption agreement. This notification	tion 3735.673 requires the City formally to notify each county or its to relocate, and the Ohio Development, prior to approval of a must be sent prior to consideration of the exemption by Cincinnati				
City Council.	Cincinnati				
SECTIO	N III – Project Investment				
SECTIO	N III – Project Investment				
SECTIO Real Estate Investment: Indicate the estimated cost of the construction	N III - Project Investment on or remodeling: \$\frac{881,351.00}{2} \qquad \qqqqqqqqqqqqqqqqqqqqqqqqqqqqqqqqqqqq				
SECTIO Real Estate Investment: Indicate the estimated cost of the construction Estimated total cost of the project (including	on or remodeling: \$\frac{881,351.00}{996,954.06} \frac{91,954.06}{9.19.800} \frac{90,954.06}{9.19.800}				
SECTIO Real Estate Investment: Indicate the estimated cost of the construction Estimated total cost of the project (including including	on or remodeling: \$\frac{881,351.00}{996,954.06} \frac{91,954.06}{9.19.800} \frac{90,954.06}{9.19.800}				
SECTIO	on or remodeling: \$\frac{881,351.00}{996,954.00} \text{936,954.00} \text{936,956.00} \text{936,956.00}				

Other Investment	
Investment in Machinery & Equipment (M&E) at the Property: \$N/A	
Investment in Furniture, Fixtures, and Equipment (FF&E) at the Property: \$	
Other Investment: \$	
Description of Other Investment:	

SECTION IV – Applicant Certifications

Does the property owner owe:

- Any moneys to the State of a state agency for the administration or enforcement of any environmental laws of the State? O YES NO
- Any other moneys to the State, a state agency or a political subdivision of the State that are past due, whether the amounts owed are being contested in a court of law or not? O YES NO

If the applicant responds yes to any of the three above questions, please provide details of each instance including but not limited to the location, amounts, and/or case identification numbers (please submit additional sheets for response).

The Applicant authorizes the City and/or the Ohio Department of Development to inspect the personal financial statements of the Applicant, including but not limited to tax records and other similar information not ordinarily open to public inspection; and authorizes the Ohio Environmental Protection Agency and the Ohio Department of Taxation to release information to the City and/or the Ohio Department of Development in connection with the above statements.

Note: The above statements as to taxes and other obligations, and authorization to inspect, are required by Ohio Revised Code Section 9.66 (C) (1), As provided by statute, a knowingly false statement under this paragraph may be prosecuted as a first degree misdemeanor under Ohio Revised Code 2921.13 (D) and may render the Applicant ineligible for any future economic development assistance from the state or any political subdivision.

Please initial that you have read the above. X ________

Project Completion:

Once the project is complete, the Applicant is required to submit a CRA Completion Application Form along with required documentation noted therein. It is the Applicant's responsibility to submit this completed form to the City of Cincinnati to ensure the tax abatement will be initiated by the Hamilton County Auditor.

Please initial that you have read the above statement and understand that the abatement will not be considered by the Hamilton County Auditor's Office until the CRA Completion Application Form is complete and submitted.

X_HC_

Additional Certifications by Applicant:

- The Applicant acknowledges that the property is Not Eligible for tax exemption if construction activities are commenced prior to the execution of a Community Reinvestment Area Tax Exemption Agreement between the Applicant and the City. No agreement may be executed by the City without prior approval by Cincinnati City Council.
- The Applicant acknowledges that if the application is approved by Cincinnati City Council, a \$750.00 application fee payable to "Treasurer, State of Ohio" will be due. Applicant must submit this fee to the City's Department of Community & Economic Development upon approval by Cincinnati City
- X The Applicant acknowledges that a Payment In Lieu of Taxes (PILOT) agreement in the amount of 33% of the annual value of the exemption with Cincinnati Board of Education will be required. The form of this PILOT agreement is available upon request.
- The Applicant acknowledges that if one of the City's considerations for granting a tax exemption is the applicant's representation that it will enter into a VTICA, then the failure by the Applicant to do so is considered grounds for the City of Cincinnati to terminate the tax exemption granted to the Applicant.
- The Applicant acknowledges that all tax exemptions must submit an Annual Report on or before March 31 of each year. This report must be submitted for each year of the tax exemption agreement including during the construction period.
- X The Applicant acknowledges that all tax exemptions will be subject to an annual monitoring fee of 1% of the annual taxes exempted under the agreement or \$500, whichever is greater; no City annual fee will be greater than \$2,500 per year. This annual monitoring fee must be submitted with each Annual Report.

The Applicant acknowledges that to be eligible for tax exemption by the City of Cincinnati, the subject property must be located within the City of Cincinnati.				
The Applicant acknowledges that exemption values are determined by the Hamilton County Auditor's				
Office. X The Applicant acknowledges that the City of Cincinnati may revoke the tax exemption any time after				
the first year if the property has building code violations or is delinquent on the property taxes.				
X The Applicant acknowledges that the City of Cincinnati Council may rescind or alter the Ordinance				
granting tax exemptions. X The Applicant agrees to supply additional information upon request.				
The Applicant agrees to supply additional information upon request.				
Please initial that you have read the above. X				
Prior Agreement. Applicant represents and warrants that neither Applicant, nor any "predecessor" or "related member" is a party to another agreement granting tax exemption relating to a structure in this state at which the Applicant (or the predecessor or related member) has discontinued or intends to discontinue operations prior to the expiration of the term of that agreement. (Note: This information is required by Ohio Revised Code 3735.671 (E). As used herein "predecessor" means a person or entity that has transferred assets or equity to Applicant, which transfer resulted in the full or partial non-recognition of gain or loss, or resulted in a carryover basis, both as determined by rule adopted by the Ohio Tax Commissioner; and "related member" has the same meaning as defined in Ohio Revised Code 5733.042 without regard to division (B) of that section.) Please initial that you have read the above. X				
I declare under the penalties of falsification that this application, including all enclosed documents and				
statements, has been examined by me, and to the best of my knowledge and belief is true, correct, and complete.				
1 / 2/2023				
Signature of Applicant Date				
11				
Harmanii/Kaur Manager				
Printed Name Title (if signed as officer)				

Please complete this application in its entirety and submit to the Department of Community & Economic Development along with required supporting documentation. Please make and retain a copy of this application for your records. Please allow 4 weeks for the Department of Community & Economic Development to review and follow-up on this application.

Send Completed Application to:

City of Cincinnati

Department of Community & Economic Development
805 Central Avenue, Suite 710
Cincinnati, Ohio 45202

Attention: Commercial Tax Abatement Application

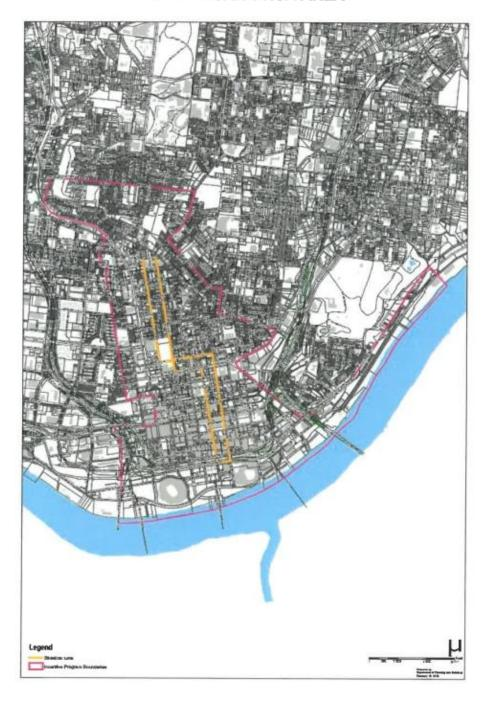
Processing Timeline

Upon receipt of a completed application, city staff will work diligently to process the request and respond to the applicant in a timely manner. For estimating purposes, below is a timeline that the applicant should use from the date of the completed application to estimate the date that the applicant will be able to commence construction if the assistance request is approved. Note that most applicants do not initially submit a complete application and for most applicants some back and forth will be required with city staff to ensure the application is complete before the internal city review process can begin.

Internal City Review & Offer Letter	Four weeks
Contract Drafting & Legislative Approval	Twelve weeks
Contract Signature & Pre-construction	
Process	Two weeks
Estimated Timeline	Eighteen weeks

Note that the applicant cannot commence construction prior to having a signed agreement from the city or the requested assistance may not be provided by the city.

STREETCAR VTICA AREA



Required Application Attachments

Please provide the following required items as a corresponding attachment. If you believe a particular item is not applicable to your project, please address the item by including an explanation of why you believe it is not applicable. Please ensure that all sections of the application are complete and that ALL REQUIRED ATTACHMENTS LISTED BELOW ARE SUBMITTED/ ADDRESSED WITH YOUR APPLICATION. Please check all items that are included. If an item is left unaddressed by the Applicant, the reviewing department <u>cannot</u> complete its review of the application.

Attached Y/N	Attachment Description	
Yes No	<u>Public Purpose</u> : List the major reasons why City Assistance is necessary. Discuss the project gap, why other sources are not available to fill that gap (including debt and owner equity) and how City assistance will allow the gap to be filled. For property sale requests explain why a non-competitive sale is being requested and the public benefits that will be realized.	
Yes	Development Team:	
○ No	A) Corporate Resolution, Articles of Incorporation, and an Operating/Partnership Agreement for entity applying for assistance showing who is authorized to sign for the organization B) Certificate of Good Standing from the Ohio Secretary of State for all Organizations that will be involved in the project C) Resumes of owners and/or key managers or partners. In the case of Real Estate development, provide information for the entire development team (developer, architect, contractor, leasing/sales agent, LEED certifications, etc.) D) Names, addresses, photos and a brief description of recent projects completed by the development team of similar type and size to that proposed in this application.	
Yes No	Current Financial Statement or other acceptable third party verification of funds from all entities or individuals who will be contributing more than 20% of the required equity for the investment.	
Yes No	Financial Information: A) Real Estate Projects: Provide spreadsheet of 10 year cash flow projection and list all project assumptions (rent rates, revenue & expense growth, etc). Provide budget that details total project investment (reference Section III of application). These documents may be requested in Excel format.	
	Y/N Yes No Yes No Yes No Yes Yes Yes Yes	

		Current business financial statement (less than 90 days old); Business financial projections for three fiscal years (privately held companies only); Business financial information for the last three fiscal years on affiliate businesses when appropriate.		
#5	Yes No	Sources of Funds: For all sources included in the sources and uses provided in #4 above, please attach documentation: A) Conditional bank commitment and/or term sheet B) List of any additional grant requests pending or committed C) Tax credits allocated or being applied for D) Financing Projections E) Other		
#6	Yes No	Cost Verifications: Cost verifications and/or third party cost estimates. If third-party estimates are not available, explain your methodology for arriving at your project budget. Please include: A) Purchase agreements for any acquisitions B) Contractor Estimates or bids for new construction and/or rehabilitation C) Architectural Contract D) Other		
#7	Yes No	Environmental Site Assessments: Summary Review / Statement of Phase I & Phase II ESA results		
#8	Yes No	Market Information: A) Summary of appraisal, market study, Real Estate comps and industry information with sources. B) Include a copy of any third-party or in-house market analysis completed for the preparation of financial projection assumptions (sales or lease prices, absorption and capture rates, vacancy rates, expense escalators, etc.).		
#9	Yes No	Copy of proposed construction plans/renderings etc.		
#10	Yes No	<u>Proposed Project Timeline</u> : Anticipated milestones – Please provide in Gantt format if available.		
#11	Yes No	Legal Description of the Property Involved: This may include a survey as well as a written legal.		
#12	Yes No	If this project is seeking LEED or Living Building Challenge (Full, Net Zero, or Petal [must include "Energy Petal"]) Certification, provide confirmation of registration		
#13	Yes No	Application Fee (\$1,250 made payable to city of Cincinnati and \$750 for the Ohio Department of Development)		

#14	Yes No	City Business Disclosure Form
#15	Yes No	SBE Utilization Plan
#16	Yes No	Balanced Development Application



March 4, 2024

To: Members of the Budget and Finance Committee

202400700

From: Sheryl M. M. Long, City Manager

Subject: Emergency Ordinance - DOTE: Central Parkway Streetscape Phase II

(B Version)

Attached is an Emergency Ordinance captioned:

ESTABLISHING new capital improvement program project account no. 980x232x242370, "Central Parkway Streetscape Phase-II TIF," to provide resources to complete the final design plans of the Central Parkway Streetscape project for the segment of Central Parkway from Ezzard Charles Drive to Liberty Street; and AUTHORIZING the transfer and appropriation of \$1,600,000 from the unappropriated surplus of Downtown/OTR West Equivalent Fund 482 to newly established capital improvement program project account no. 980x232x242370, "Central Parkway Streetscape Phase-II TIF," to complete the final design plans of the Central Parkway Streetscape project for the segment of Central Parkway from Ezzard Charles Drive to Liberty Street; and DECLARING that expenditures from the newly created capital improvement program project account no. 980x232x242370, "Central Parkway Streetscape Phase-II TIF," to be a public purpose and constitute a "Public Infrastructure Improvement" (as defined in Section 5709.40(A)(8) of the Ohio Revised Code) that will benefit and/or serve the District 3-Downtown/OTR West District Incentive District, subject to compliance with Ohio Revised Code Sections 5709.40 through 5709.43.

The B Version of this Emergency Ordinance includes a declaration that expenditures from this new capital improvement program project account serve a public purpose and constitutes a "Public Infrastructure Improvement" under the Ohio Revised Code (ORC). The improvement will benefit and/or serve the District 3-Downtown/OTR West District Incentive District.

This Emergency Ordinance establishes new capital improvement program project account no. 980x232x242370, "Central Parkway Streetscape Phase-II TIF" to provide resources to complete the final design plans of the Central Parkway Streetscape project for the segment of Central Parkway from Ezzard Charles Drive to Liberty Street. This Emergency Ordinance also authorizes the transfer and appropriation of \$1,600,000 from the unappropriated surplus of Downtown/OTR West Equivalent Fund 482 to newly established capital improvement program project account no. 980x232x242370, "Central Parkway Streetscape Phase-II TIF."

The Central Parkway Streetscape Project Preferred Alternative Plan has been completed and additional resources of \$1,600,000 will be used to complete the final design plans of the Central Parkway Streetscape Phase-II TIF project for the segment of Central Parkway from Ezzard Charles Drive to Liberty Street.

The Central Parkway Streetscape project is in accordance with the "Connect" goal to "[d]evelop an efficient multi-modal transportation system that supports neighborhood

livability" and strategy to "[p]lan, design, and implement a safe and sustainable transportation system" as well as the "Collaborate" goal to "[w]ork in synergy with the Cincinnati community" as described on pages 127-138 and 207-209 of Plan Cincinnati (2012).

The reason for the emergency is the immediate need to begin work on final design and construction documents in order to meet construction deadlines.

The Administration recommends passage of this Emergency Ordinance.

cc: Andrew M. Dudas, Budget Director Karen Alder, Finance Director

Attachment



EMERGENCY

KKF/B

2024

ESTABLISHING new capital improvement program project account no. 980x232x242370, "Central Parkway Streetscape Phase-II TIF," to provide resources to complete the final design plans of the Central Parkway Streetscape project for the segment of Central Parkway from Ezzard Charles Drive to Liberty Street; AUTHORIZING the transfer and appropriation of \$1,600,000 from the unappropriated surplus of Downtown/OTR West Equivalent Fund 482 to newly established capital improvement program project account no. 980x232x242370, "Central Parkway Streetscape Phase-II TIF," to complete the final design plans of the Central Parkway Streetscape project for the segment of Central Parkway from Ezzard Charles Drive to Liberty Street; and DECLARING that expenditures from the newly created capital improvement program project account no. 980x232x242370, "Central Parkway Streetscape Phase-II TIF," to be a public purpose and constitute a "Public Infrastructure Improvement" (as defined in Section 5709.40(A)(8) of the Ohio Revised Code) that will benefit and/or serve the District 3-Downtown/OTR West District Incentive District, subject to compliance with Ohio Revised Code Sections 5709.40 through 5709.43.

WHEREAS, Council approved and filed Item No. 202102726, "FY 2021 Carryover to FY 2022 Report," on September 22, 2021, which recommended various transfers and appropriations, including \$1,000,000 for a Central Parkway Streetscape; and

WHEREAS, Council approved Ordinance No. 369-2021 on September 22, 2021, which authorized the transfer and appropriation of \$1,000,000 from the unappropriated surplus of the General Fund 050 to capital improvement program project account no. 980x232x222353, "Central Parkway Streetscape," to provide resources for the design and construction of streetscape improvements on Central Parkway in the area of the FC Cincinnati stadium; and

WHEREAS, the Central Parkway Streetscape Project Preferred Alternative Plan has been completed, and additional resources of \$1,600,000 will be used to complete the final design plans of the Central Parkway Streetscape Phase-II TIF project for the segment of Central Parkway from Ezzard Charles Drive to Liberty Street; and

WHEREAS, the Central Parkway Streetscape project is in accordance with the "Connect" goal to "[d]evelop an efficient multi-modal transportation system that supports neighborhood livability" and strategy to "[p]lan, design, and implement a safe and sustainable transportation system," as well as the "Collaborate" goal to "[w]ork in synergy with the Cincinnati community" as described on pages 127-138 and 207-209 of Plan Cincinnati (2012); now, therefore,

BE IT ORDAINED by the Council of the City of Cincinnati, State of Ohio:

Section 1. That the Director of Finance is authorized to establish capital improvement program project account no. 980x232x242370, "Central Parkway Streetscape Phase-II TIF," to

provide resources to complete the final design plans of the Central Parkway Streetscape project

for the segment of Central Parkway from Ezzard Charles Drive to Liberty Street.

Section 2. That the transfer and appropriation of \$1,600,000 from the unappropriated

surplus of Downtown/OTR West Equivalent Fund 482 to newly established capital improvement

program project account no. 980x232x242370, "Central Parkway Streetscape Phase-II TIF," is

authorized to complete the final design plans of the Central Parkway Streetscape project for the

segment of Central Parkway from Ezzard Charles Drive to Liberty Street.

Section 3. That Council declares that the "Central Parkway Streetscape Phase-II TIF"

capital improvement program project constitutes a Public Infrastructure Improvement (as defined

in Section 5709.40(A)(8) of the Ohio Revised Code) that will benefit and/or serve the District

3-Downtown/OTR West District Incentive District, subject to compliance with Ohio Revised Code

Sections 5709.40 through 5709.43.

Section 4. That the proper City officials are authorized to do all things necessary and

proper to carry out the terms of Sections 1 through 3.

Clerk

Section 5. That this ordinance shall be an emergency measure necessary for the

preservation of the public peace, health, safety, and general welfare and shall, subject to the terms

of Article II, Section 6 of the Charter, be effective immediately. The reason for the emergency is

the immediate need to begin work on final design and construction documents in order to meet

construction deadlines.

Passed:	, 2024	
		Aftab Pureval, Mayor
Attest:		



Date: Febuary 28, 2024

To:

Vice Mayor Jan-Michele Lemon Kearney

From:

Emily Smart Woerner, City Solicitor

Subject:

Emergency Ordinance - Honorary Street Renaming for Wilbert Longmire

Transmitted herewith is an ordinance captioned as follows:

DECLARING that Court Street at Mound Street in the West End neighborhood shall hereby receive the honorary, secondary name of "Wilbert Longmire Way" in honor of Wilbert Longmire and in recognition of his contributions to the City of Cincinnati as a nationally recognized jazz musician.

EESW/JRS(dmm) Attachment 397660

EMERGENCY

City of Cincinnati

JRS EESW

An Ordinance No.

- 2024

DECLARING that Court Street at Mound Street in the West End neighborhood shall hereby receive the honorary, secondary name of "Wilbert Longmire Way" in honor of Wilbert Longmire and in recognition of his contributions to the City of Cincinnati as a nationally recognized jazz musician.

WHEREAS, Wilbert Longmire was born in Alabama in 1940 and moved to Cincinnati when he was three years old; and

WHEREAS, growing up in the West End neighborhood, Mr. Longmire started as a singer in a street corner symphony and was violinist in his school orchestra; and

WHEREAS, after buying his first guitar, Mr. Longmire turned to playing jazz and by the end of his career became a widely recognized jazz guitarist and musician; and

WHEREAS, Mr. Longmire played in the early 1960s music scene in Cincinnati, including working as a session musician for the King Records' studio and participated in 225 jazz recording sessions between 1963 and 2005; and

WHEREAS, Mr. Longmire's first album was recorded in 1969, titled Revolution and he release further albums in the 1970s and 1980s including This Side of Heaven (1976), Sunny Side Up (1978), Champagne (1979), and With All My Love (1980); and

WHEREAS, Mr. Longmire's music contributed to the genesis of the musical styles of Jazz Funk, Smooth Jazz, Soul Jazz, and Acid Jazz; and

WHEREAS, in 2001, Mr. Longmire was awarded a Lifetime Achievement Award from the Cincinnati Area Pop Music Awards, and he was inducted into the Cincinnati Black Music Walk of Fame in 2022; and

WHEREAS, Mr. Longmire's career saw him play with many great musicians such as Jack McDuff, Billy Eckstine, Lou Rawls, Jimmy Smith, Art Farmer, Herbie Hancock, and Larry Corryell; and

WHEREAS, as valuable member of the Cincinnati Jazz music scene, Mr. Longmire supported and mentored other local musicians, including offering Bootsy Collins one of his first jobs; and

WHEREAS, Wilbert Longmire has made a lasting impact to the Cincinnati community and to the City of Cincinnati's citizens, and his contributions and dedication for jazz music and its impact to the City of Cincinnati will long be remembered; now, therefore,

BE IT ORDAINED by the Council of the City of Cincinnati, State of Ohio:

Section 1. That Court Street at Mound Street in the West End neighborhood shall hereby

receive the honorary, secondary name of "Wilbert Longmire Way" in honor of Wilbert Longmire

and in recognition of his contributions and dedication to the City of Cincinnati through his musical

talents and impact on the City's music scene.

Section 2. That the appropriate City officials are hereby authorized to do all things

necessary and proper to implement the provisions of Section 1 herein, including the generation

and installation of appropriate secondary street signage, which shall designate Court Street at

Mound Street in the West End neighborhood as "Wilbert Longmire Way" in accordance with the

Department of Transportation and Engineering's procedures relating to street designation and

related signage.

Section 3. That a copy of this ordinance be sent to the family of Wilbert Longmire via the

office of Vice Mayor Jan-Michele Lemon Kearney.

Section 4. That this ordinance shall be an emergency measure necessary for the

preservation of the public peace, health, safety, and general welfare and shall, subject to the terms

of Article II, Section 6 of the Charter, be effective immediately. The reason for the emergency is

the immediate need to allow the Department of Transportation and Engineering to move forward

with the administrative requirements related to the honorary naming of streets to provide for the

ceremony and dedication of the honorary street name at the earliest possible time.

Aftab Pureval, Mayor

Attest:____

Clerk